



Map Type: Fire Insurance
Publisher: Sanborn Map Co.

Map Date: September 1910

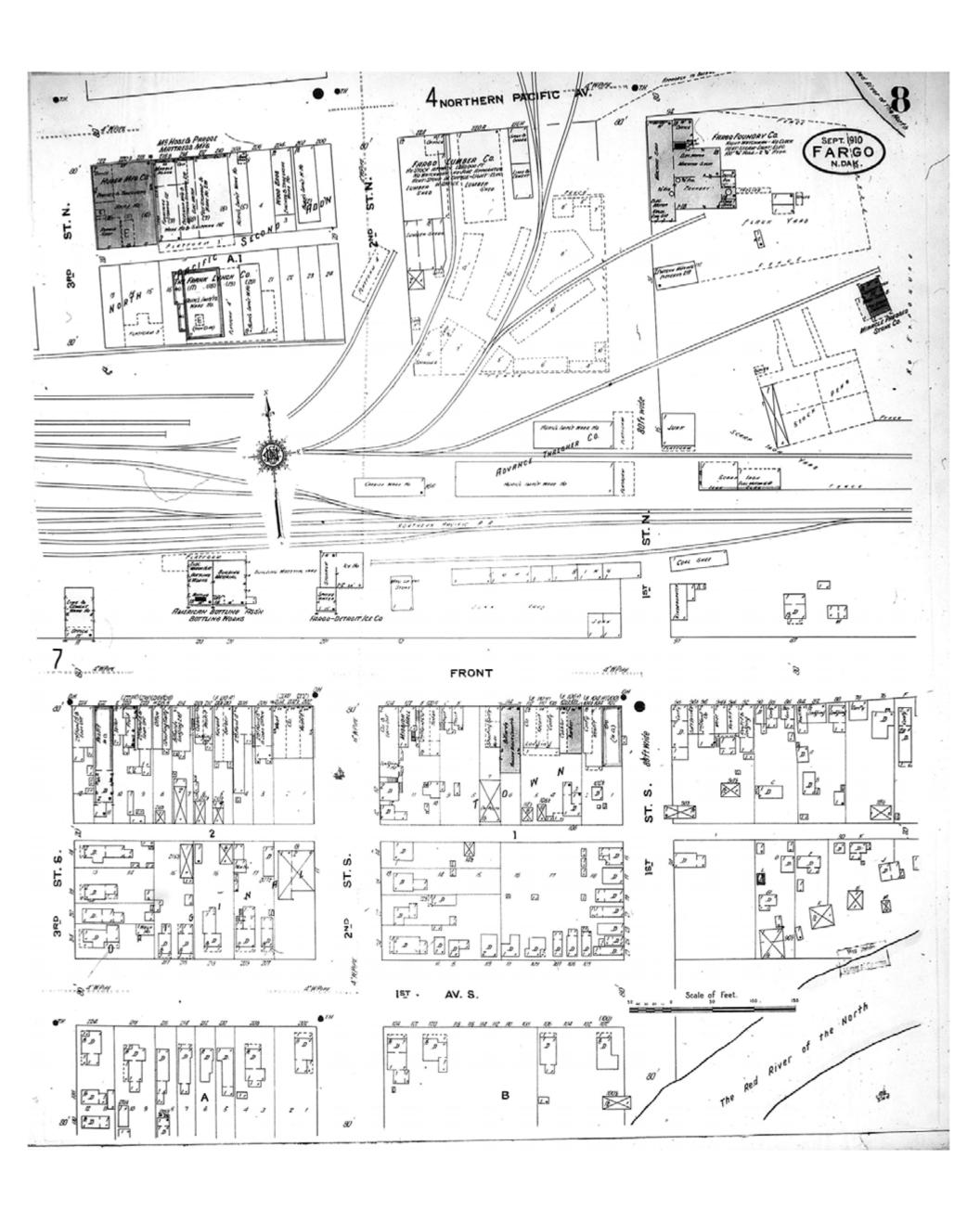
Revised Date:
Republished:
Sheet Number: 7

1910

Fargo, ND

Digital Images Created By Historical Information Gatherers, Inc.

HIG Project No. 121561





Map Type: Fire Insurance
Publisher: Sanborn Map Co.

Map Date: September 1910

Revised Date:
Republished:
Sheet Number: 8

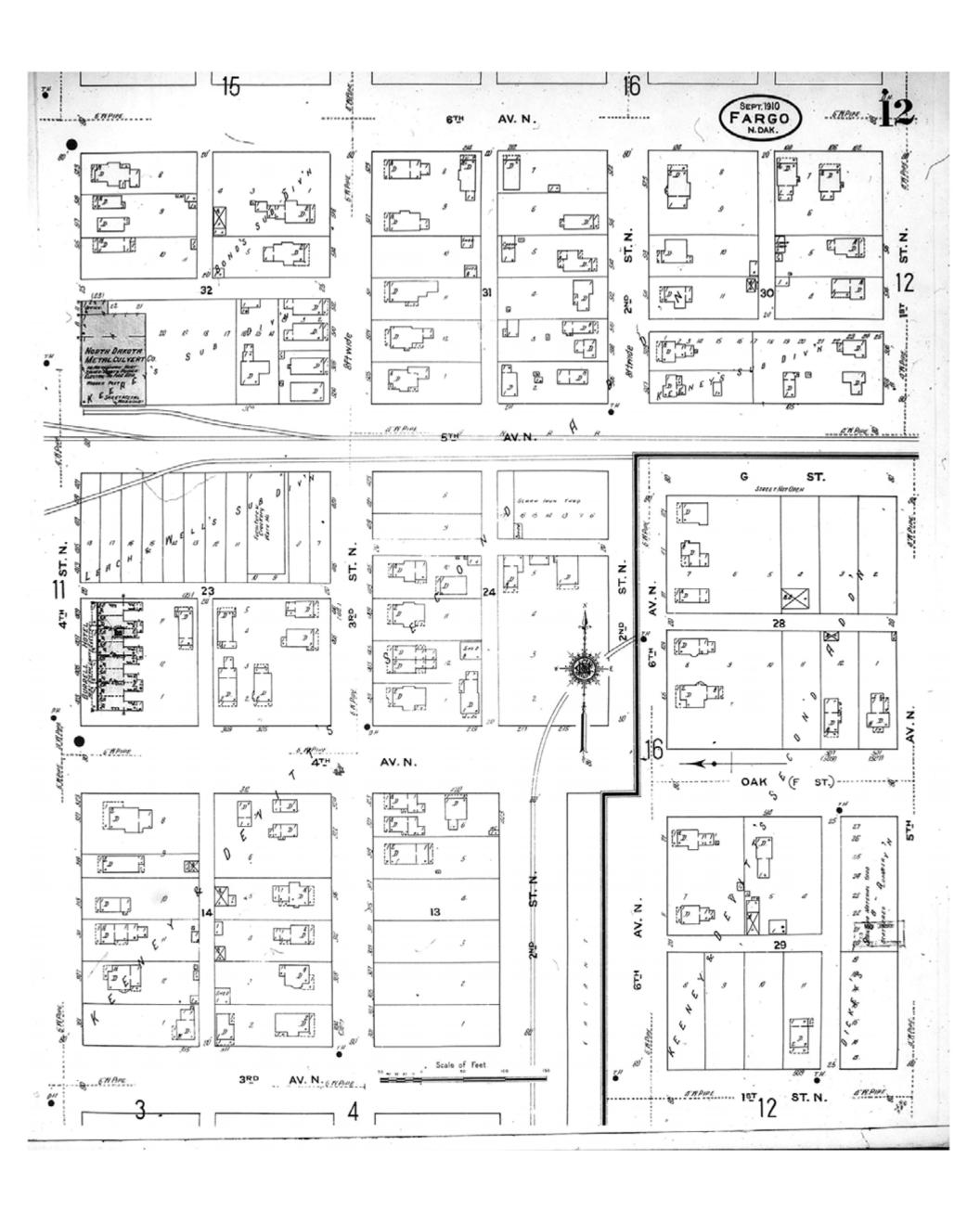
1910

Fargo, ND

Digital Images Created By

Historical Information Gatherers, Inc.

HIG Project No. 121561





Map Type: Fire Insurance
Publisher: Sanborn Map Co.

Map Date: September 1910

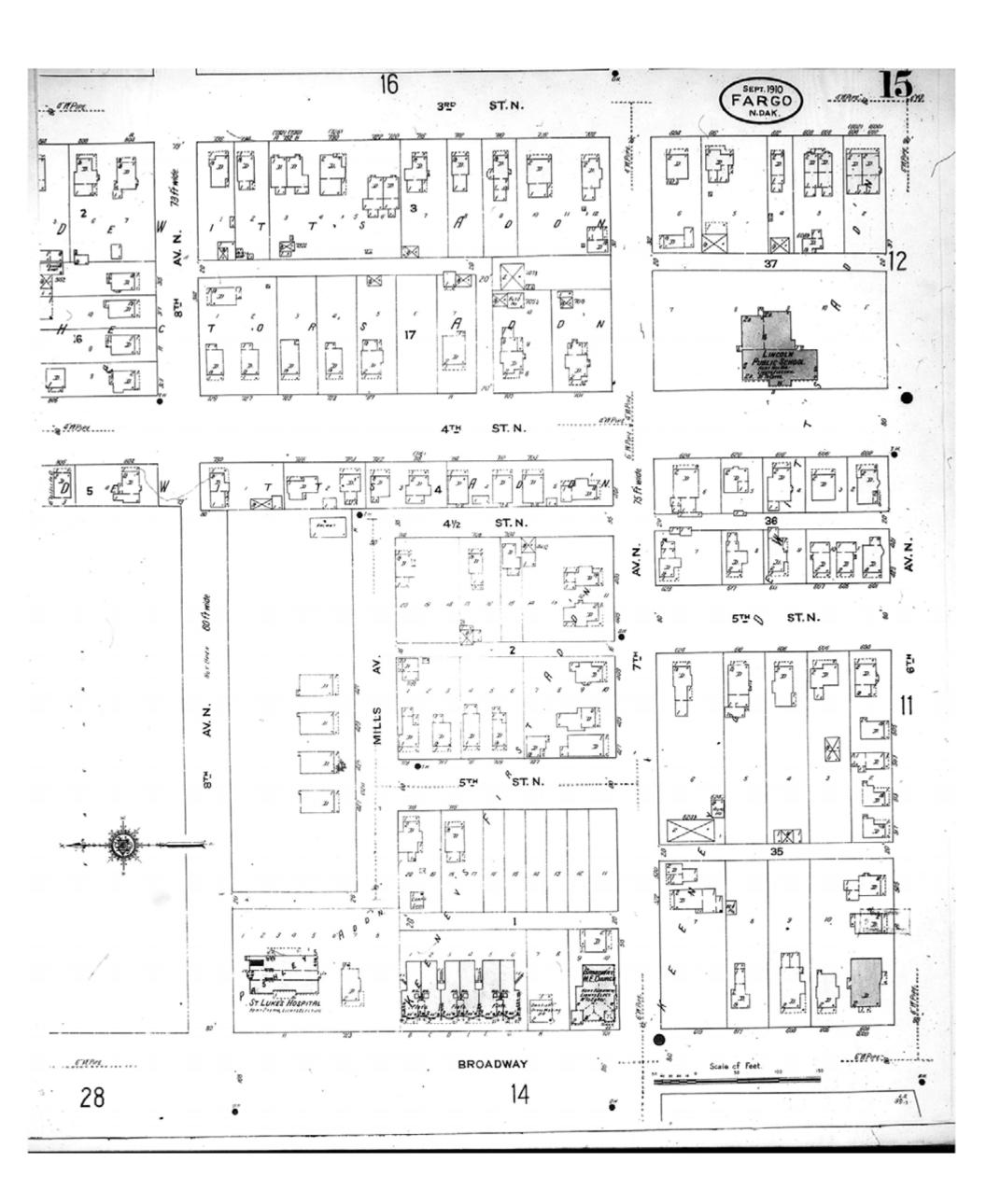
Revised Date:
Republished:
Sheet Number: 12

1910

Fargo, ND

Digital Images Created By Historical Information Gatherers, Inc.

HIG Project No. 121561





Map Type: Fire Insurance
Publisher: Sanborn Map Co.

Map Date: September 1910


Revised Date:
Republished:
Sheet Number: 15

1910

Fargo, ND

Digital Images Created By Historical Information Gatherers, Inc.

HIG Project No. 121561





Map Type: Fire Insurance
Publisher: Sanborn Map Co.

Map Date: September 1910

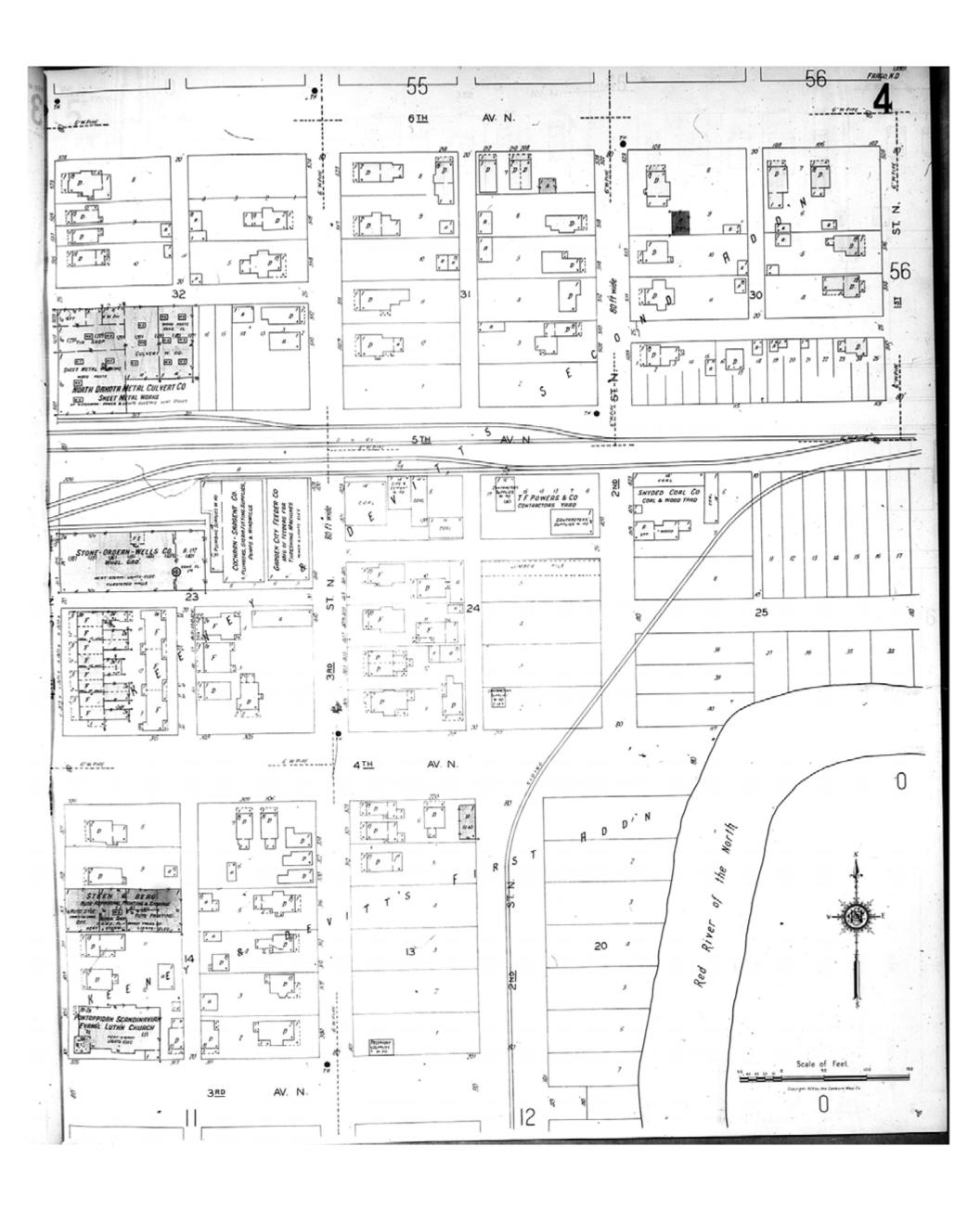
Revised Date:
Republished:
Sheet Number: 16

1910

Fargo, ND

Digital Images Created By Historical Information Gatherers, Inc.

HIG Project No. 121561





Map Type: Fire Insurance
Publisher: Sanborn Map Co.

Map Date: 1929 Revised Date: Republished:

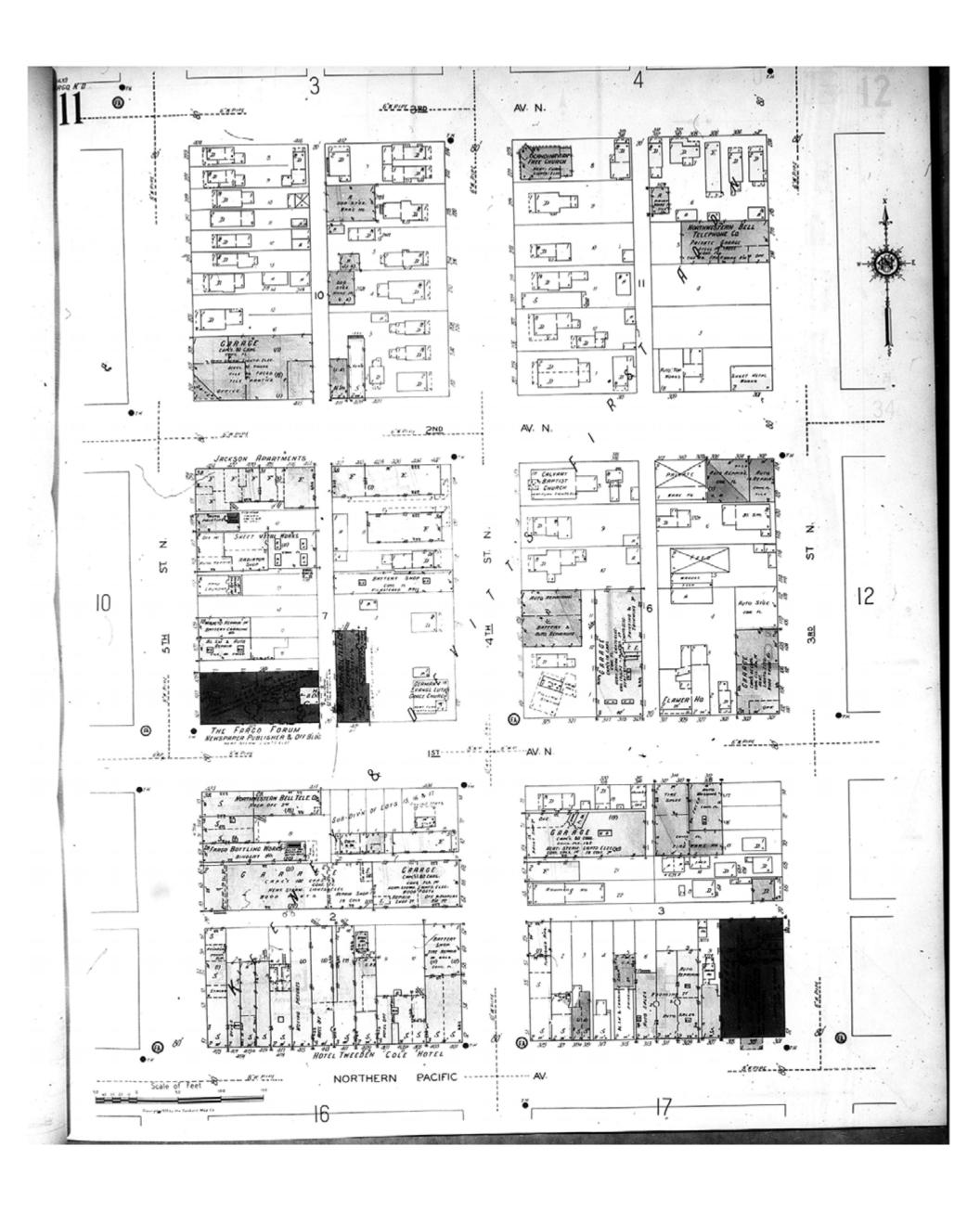
Sheet Number: 4

1929

Fargo, ND

Digital Images Created By Historical Information Gatherers, Inc.

HIG Project No. 121561





Map Type: Fire Insurance
Publisher: Sanborn Map Co.

Map Date: 1929 Revised Date:

Republished:
Sheet Number: 11

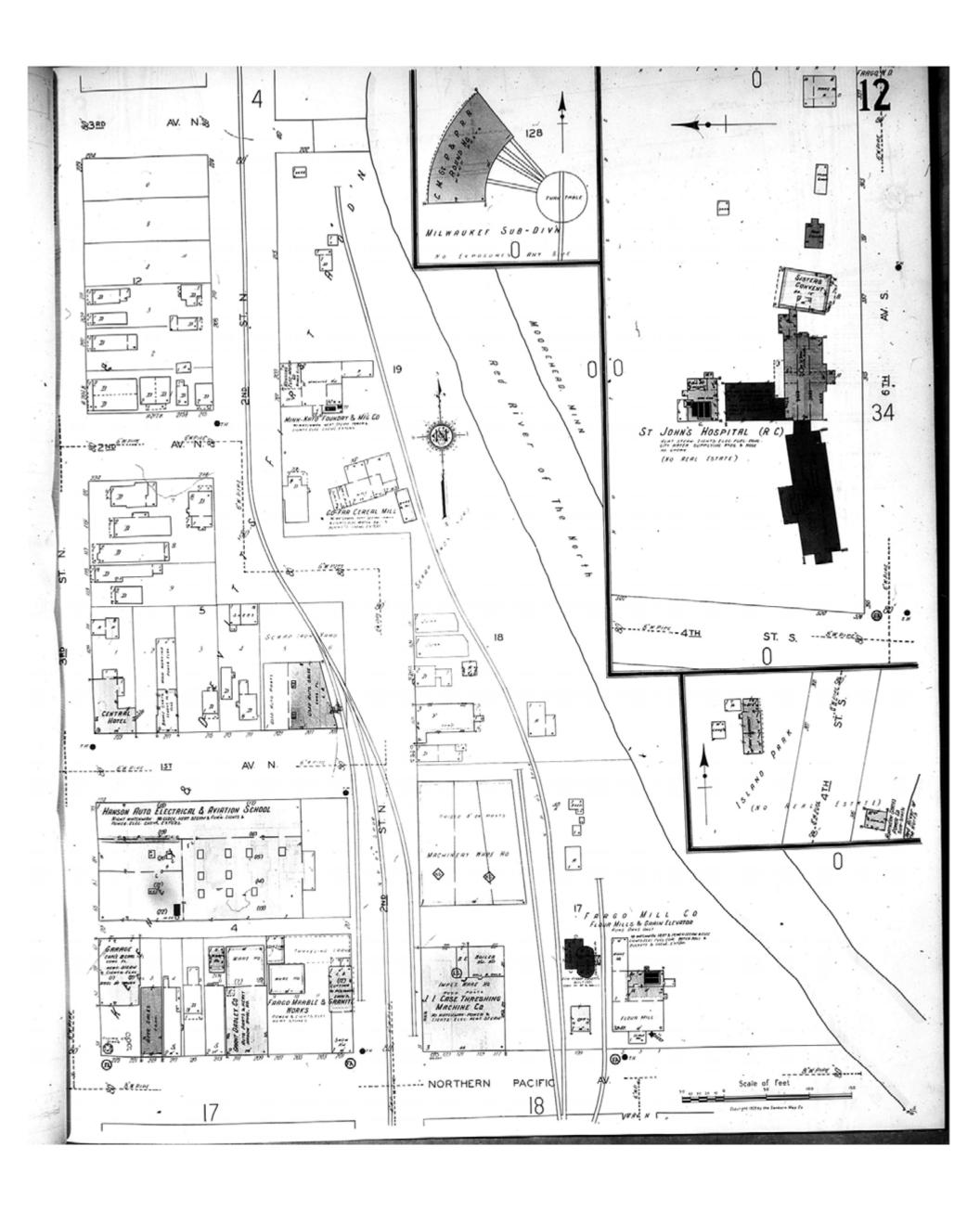
1929

Fargo, ND

Digital Images Created By

HIG Project No. 121561

©2012 Historical Information Gatherers, Inc.





Map Type: Fire Insurance
Publisher: Sanborn Map Co.

Map Date: 1929

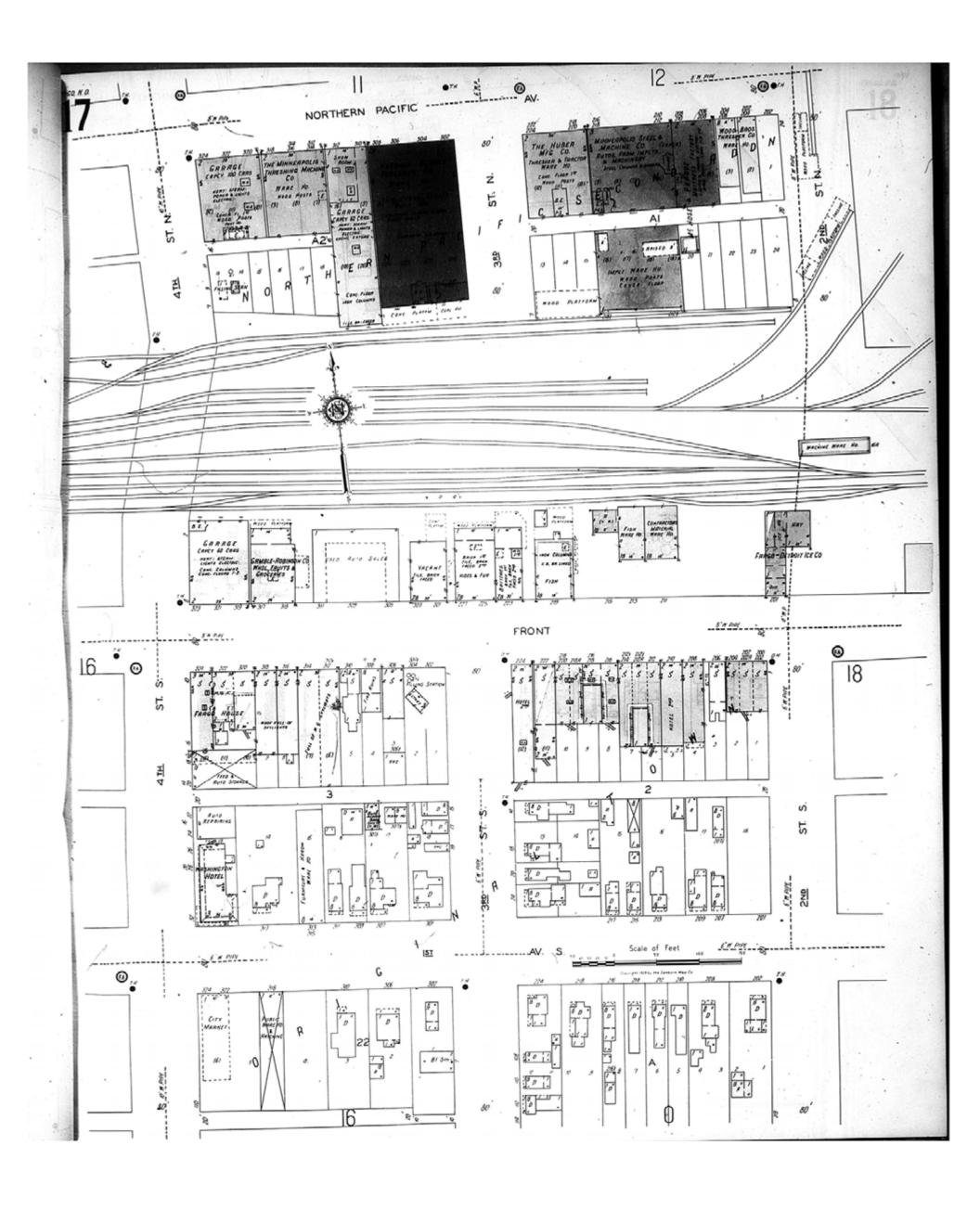
Revised Date:
Republished:
Sheet Number: 12

1929

Fargo, ND

Digital Images Created By Historical Information Gatherers, Inc.

HIG Project No. 121561





Map Type: Fire Insurance
Publisher: Sanborn Map Co.

Map Date: 1929 Revised Date:

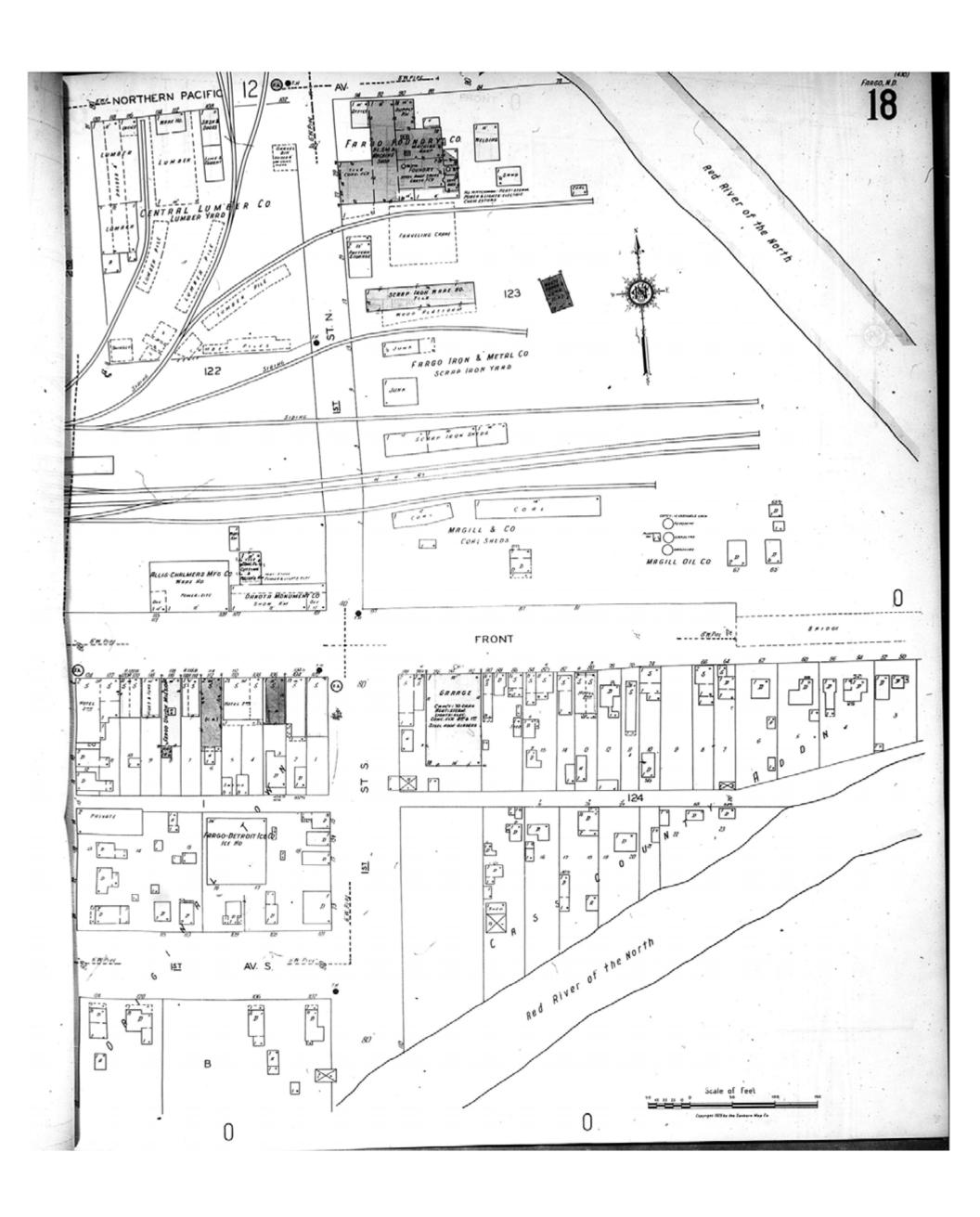
Republished: Sheet Number: 17 1929

Fargo, ND

Digital Images Created By

Historical Information Gatherers, Inc.

HIG Project No. 121561





Map Type: Fire Insurance
Publisher: Sanborn Map Co.

Map Date: 1929

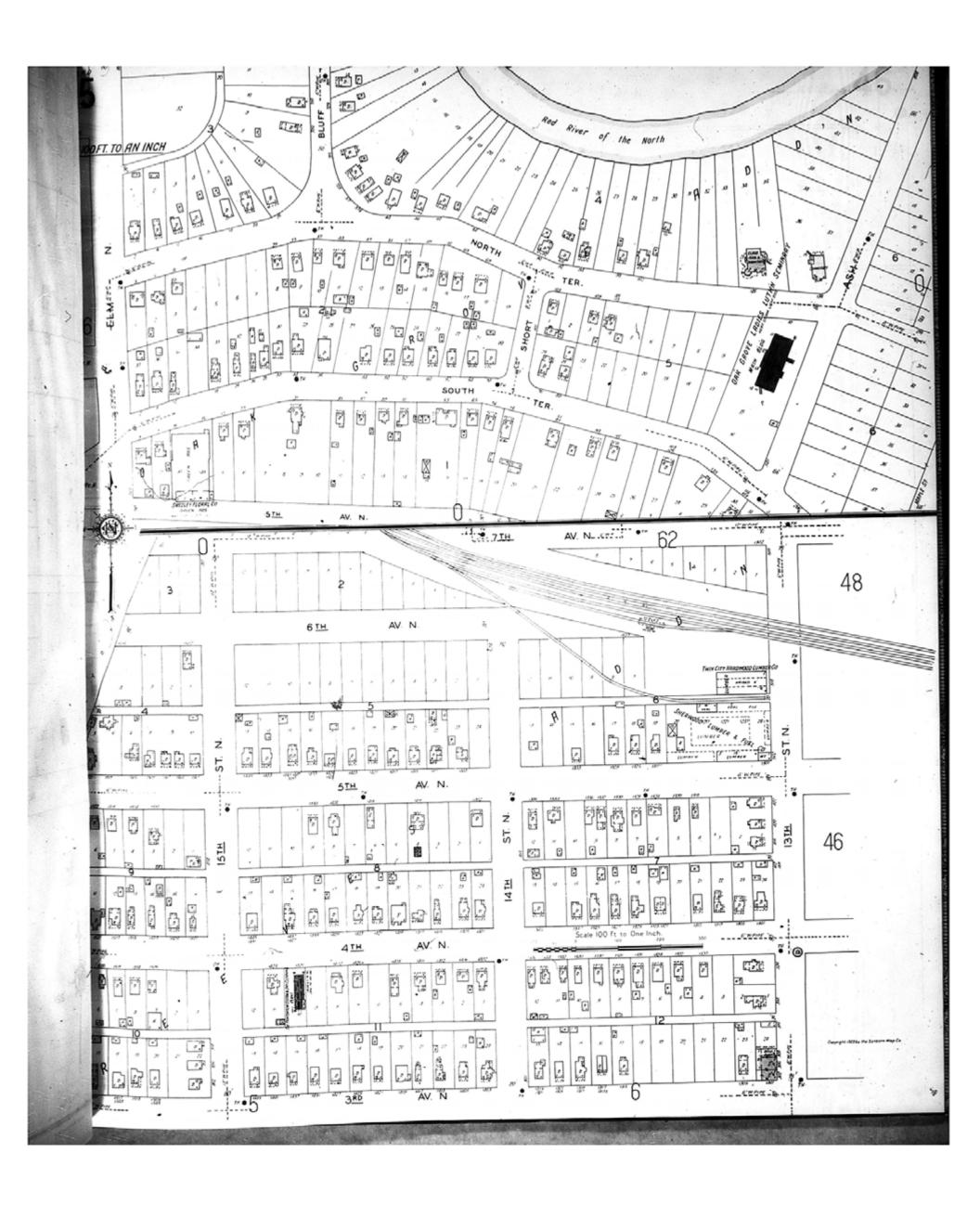
Revised Date:
Republished:
Sheet Number: 18

1929

Fargo, ND

Digital Images Created By Historical Information Gatherers, Inc.

HIG Project No. 121561





Map Type: Fire Insurance
Publisher: Sanborn Map Co.

Map Date: 1929 Revised Date: Republished: Sheet Number: 45 1929


Fargo, ND

Digital Images Created By

Historical Information Gatherers, Inc.

©2012 Historical Information Gatherers, Inc.

HIG Project No. 121561





Map Type: Fire Insurance
Publisher: Sanborn Map Co.

Map Date: 1929

Revised Date:
Republished:
Sheet Number: 55

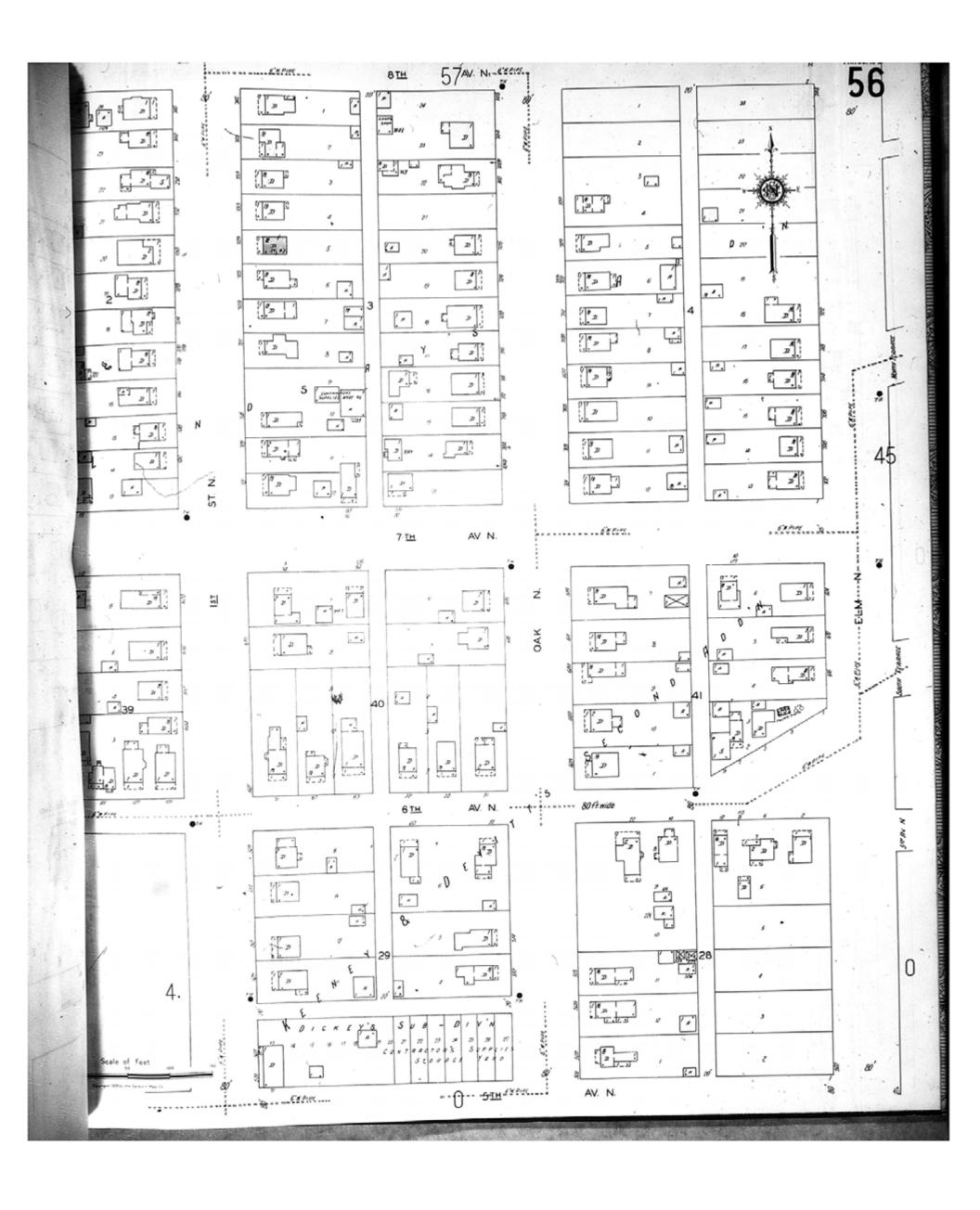
1929

Fargo, ND

Digital Images Created By

Historical Information Gatherers, Inc.

HIG Project No. 121561





Map Type: Fire Insurance
Publisher: Sanborn Map Co.

Map Date: 1929 Revised Date: Republished:

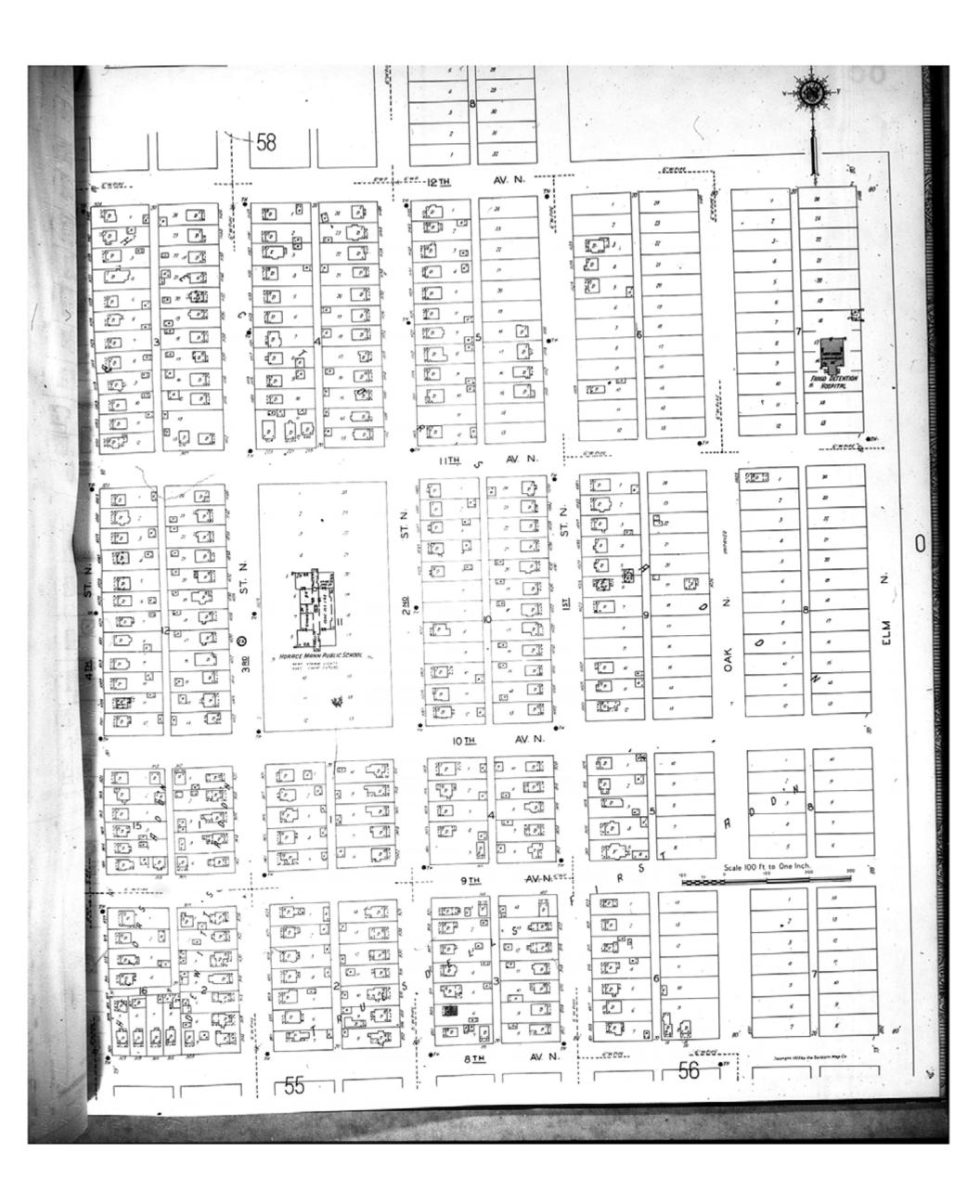
Sheet Number: 56

Fargo, ND

1929

Digital Images Created By Historical Information Gatherers, Inc.

HIG Project No. 121561





Map Type: Fire Insurance
Publisher: Sanborn Map Co.

Map Date: 1929

Revised Date:
Republished:
Sheet Number: 57

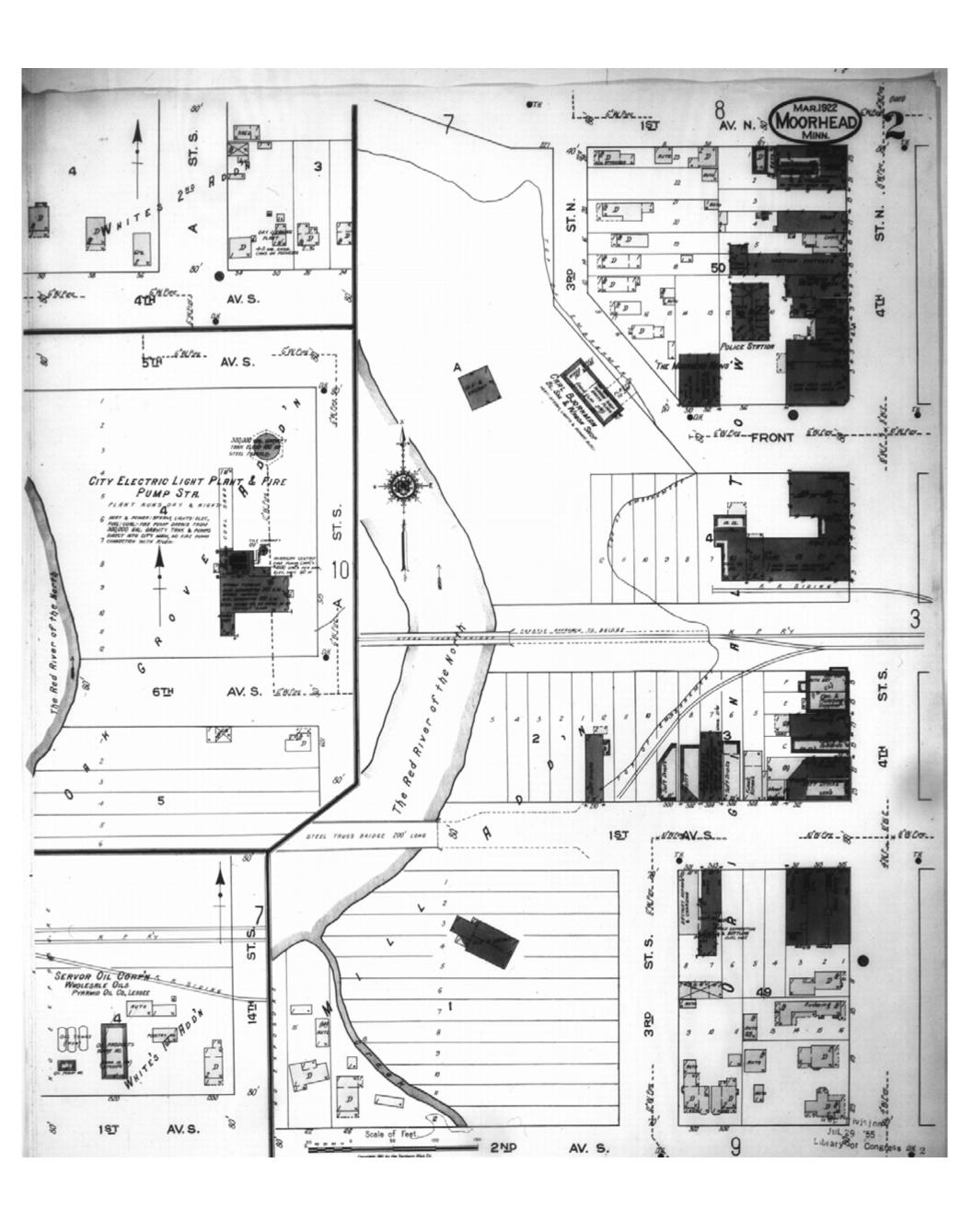
1929

Fargo, ND

Digital Images Created By

Historical Information Gatherers, Inc.

HIG Project No. 121561





Map Type: Fire Insurance
Publisher: Sanborn Map Co.

Map Date: March 1922

Revised Date:
Republished:
Sheet Number: 2

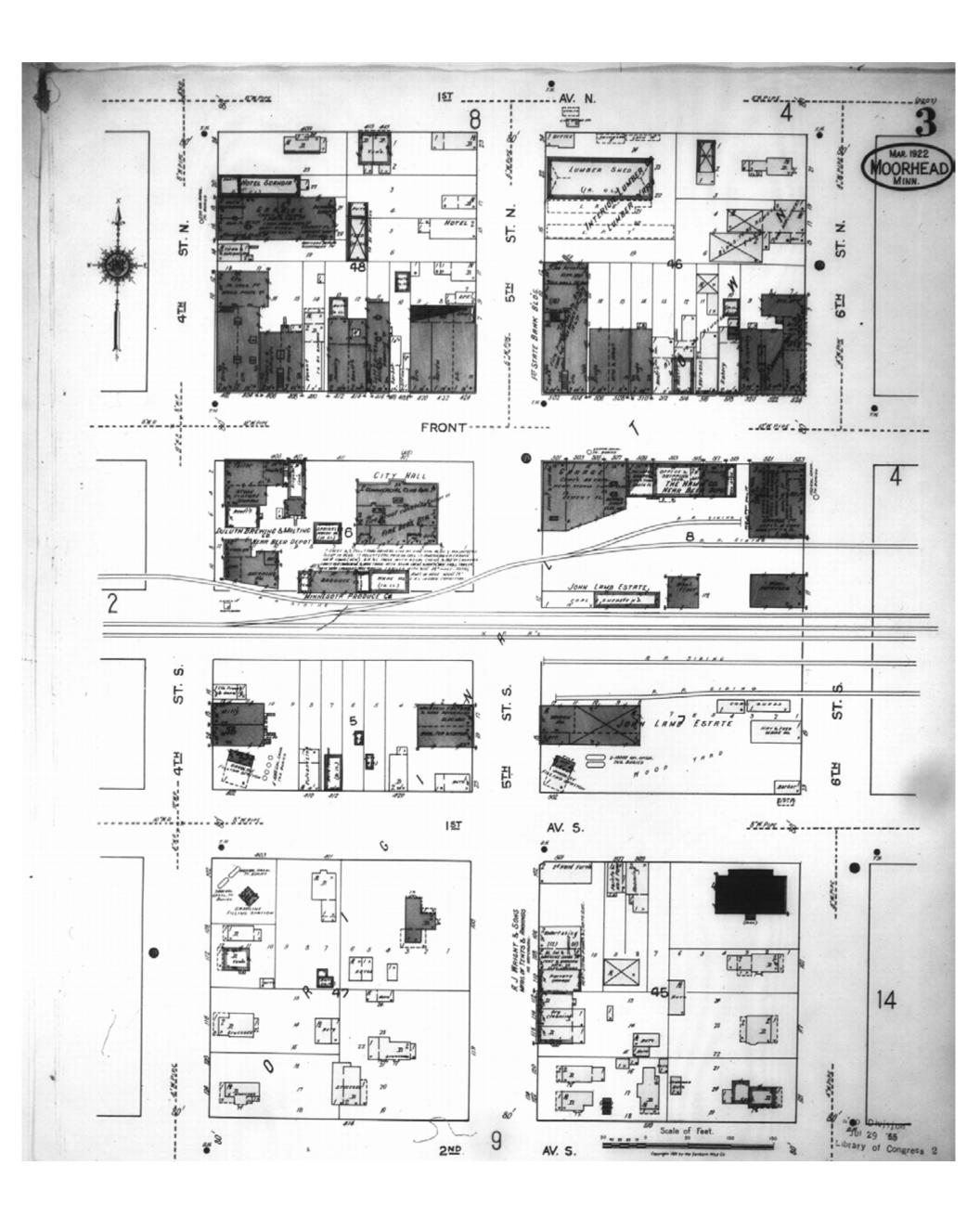
1922

Moorhead, MN

Digital Images Created By

Historical Information Gatherers, Inc.

HIG Project No. 121561





Map Type: Fire Insurance
Publisher: Sanborn Map Co.

Map Date: March 1922

Revised Date:
Republished:
Sheet Number: 3

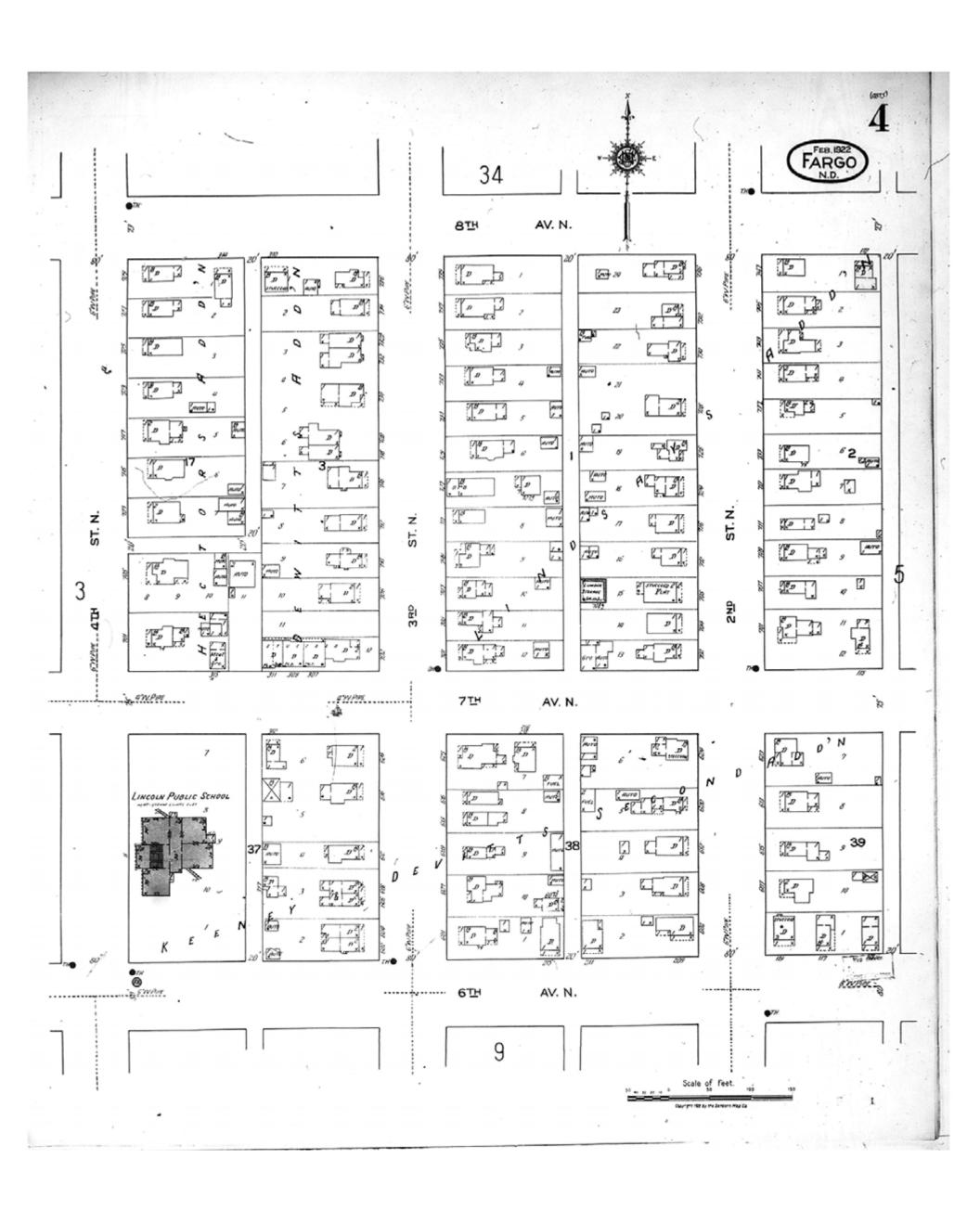
1922

Moorhead, MN

Digital Images Created By

Historical Information Gatherers, Inc.

HIG Project No. 121561





Map Type: Fire Insurance
Publisher: Sanborn Map Co.

Map Date: February 1922

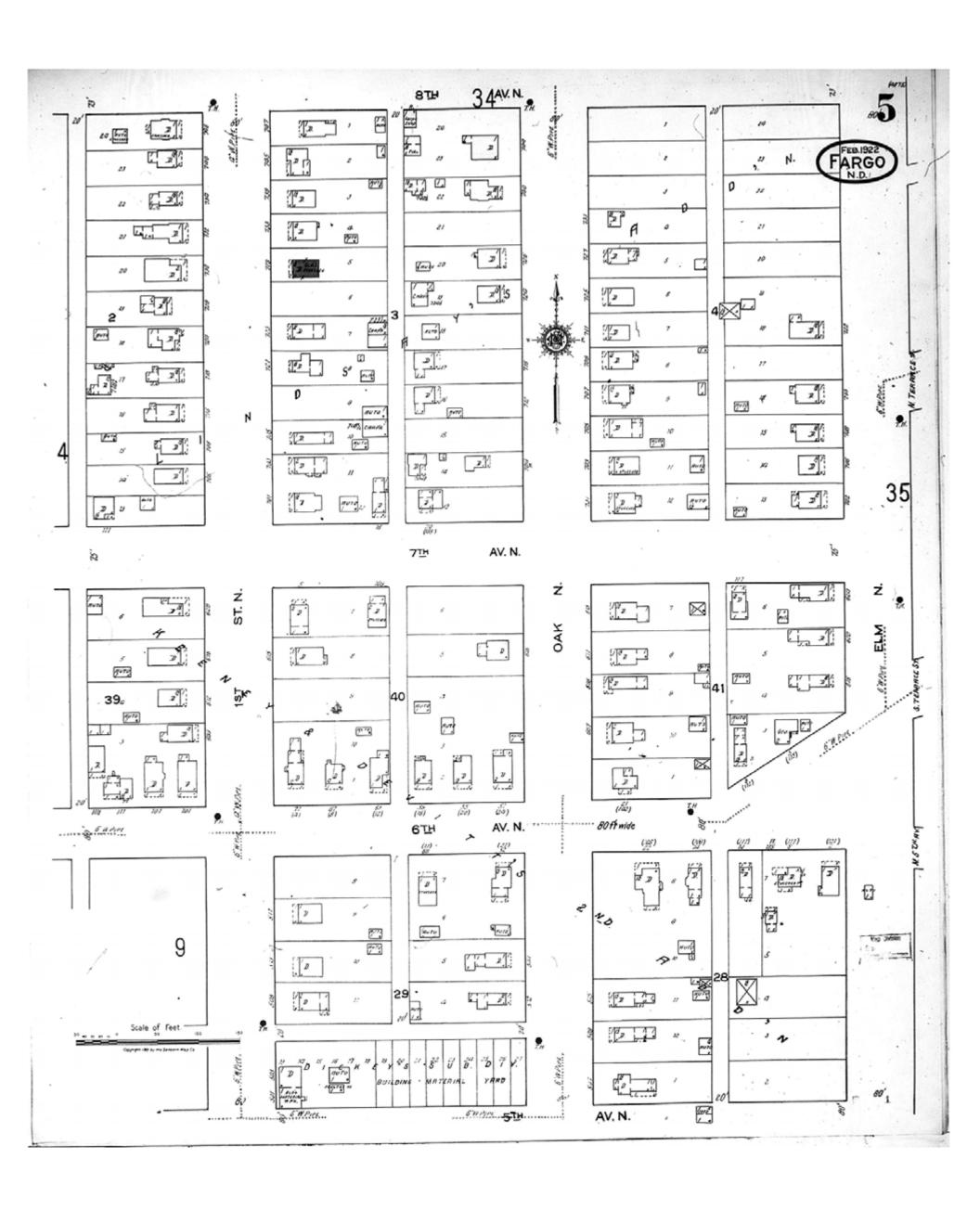
Revised Date:
Republished:
Sheet Number: 4

1922

Fargo, ND

Digital Images Created By Historical Information Gatherers, Inc.

HIG Project No. 121561





Map Type: Fire Insurance
Publisher: Sanborn Map Co.

Map Date: February 1922

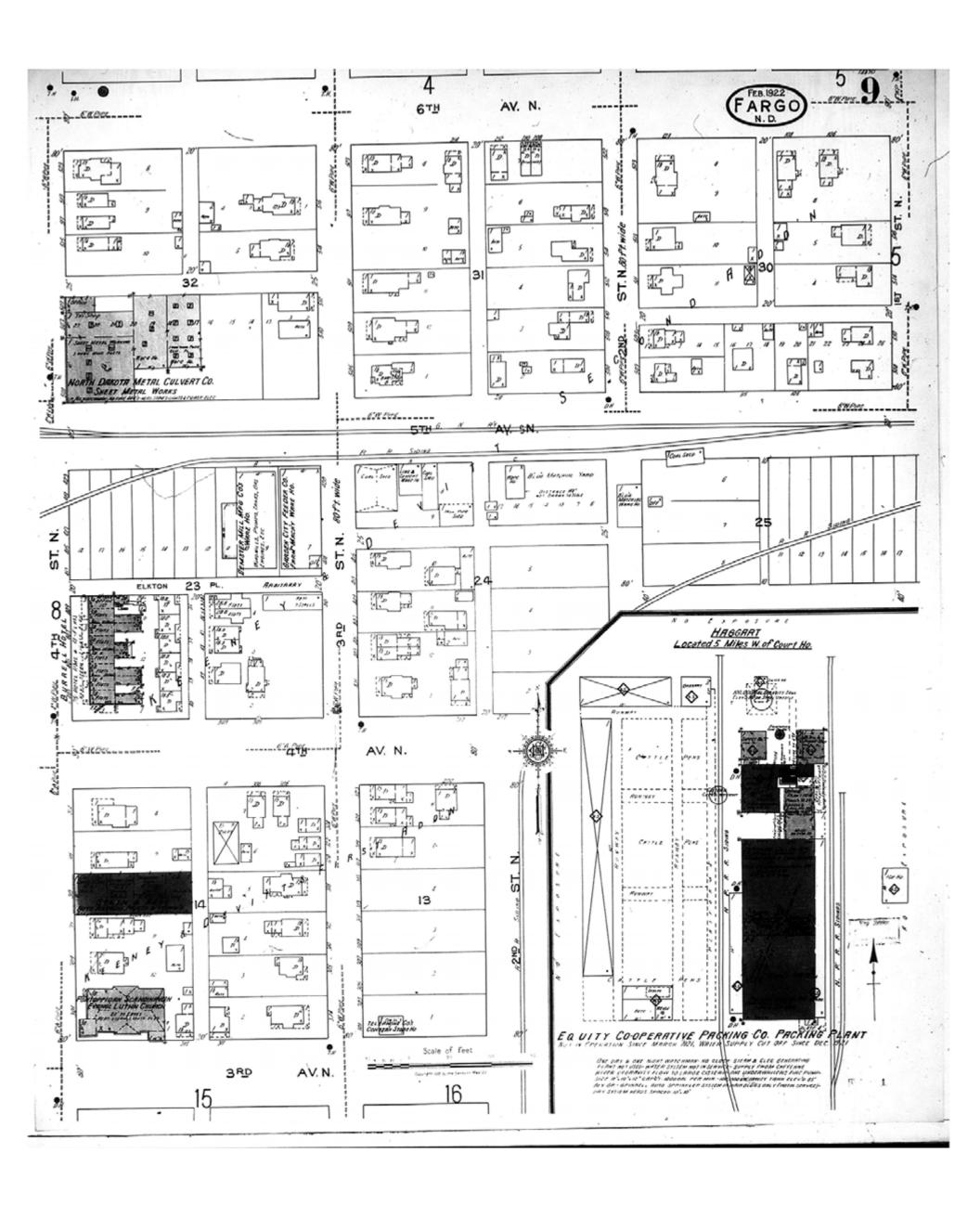
Revised Date:
Republished:
Sheet Number: 5

1922

Fargo, ND

Digital Images Created By Historical Information Gatherers, Inc.

HIG Project No. 121561





Map Type: Fire Insurance
Publisher: Sanborn Map Co.

Map Date: February 1922


Revised Date:
Republished:
Sheet Number: 9

1922

Fargo, ND

Digital Images Created By Historical Information Gatherers, Inc.

HIG Project No. 121561





Map Type: Fire Insurance
Publisher: Sanborn Map Co.

Map Date: February 1922

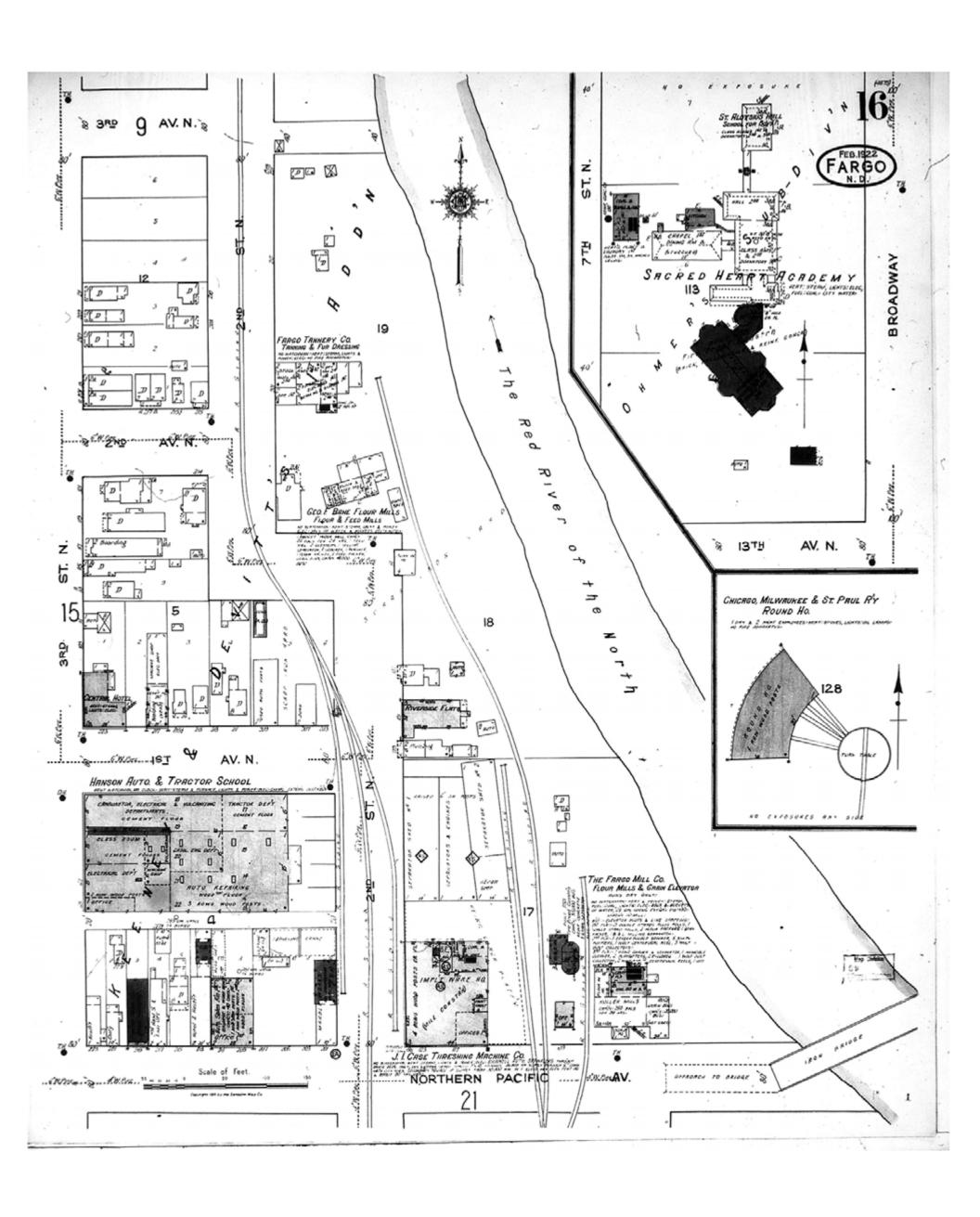
Revised Date:
Republished:
Sheet Number: 15

1922

Fargo, ND

Digital Images Created By Historical Information Gatherers, Inc.

HIG Project No. 121561





Map Type: Fire Insurance
Publisher: Sanborn Map Co.

Map Date: February 1922

Revised Date:
Republished:
Sheet Number: 16

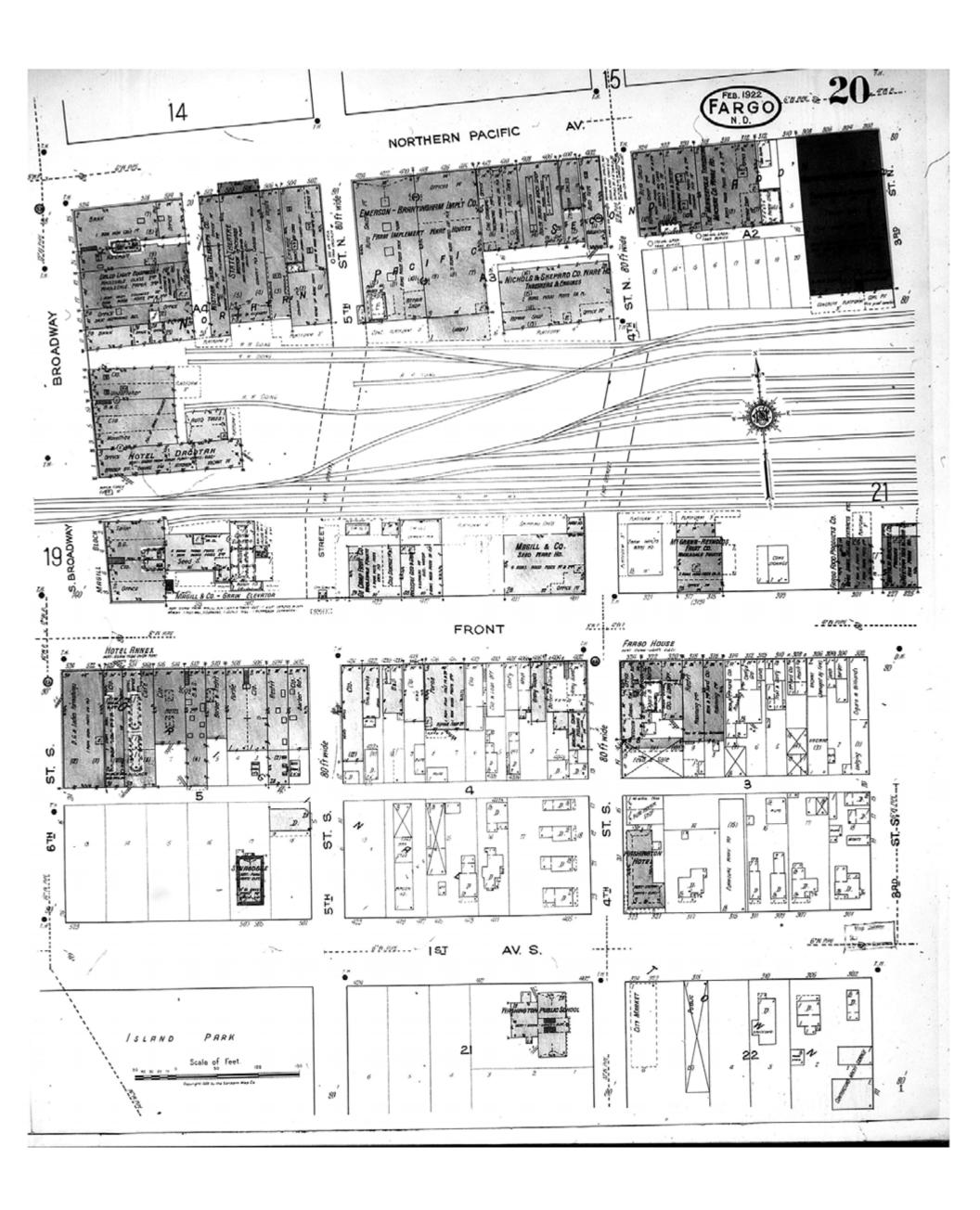
1922

Fargo, ND

Digital Images Created By

Historical Information Gatherers, Inc.

HIG Project No. 121561





Map Type: Fire Insurance
Publisher: Sanborn Map Co.

Map Date: February 1922

Revised Date:
Republished:
Sheet Number: 20

1922

Fargo, ND

Digital Images Created By Historical Information Gatherers, Inc.

HIG Project No. 121561





Map Type: Fire Insurance
Publisher: Sanborn Map Co.

Map Date: February 1922

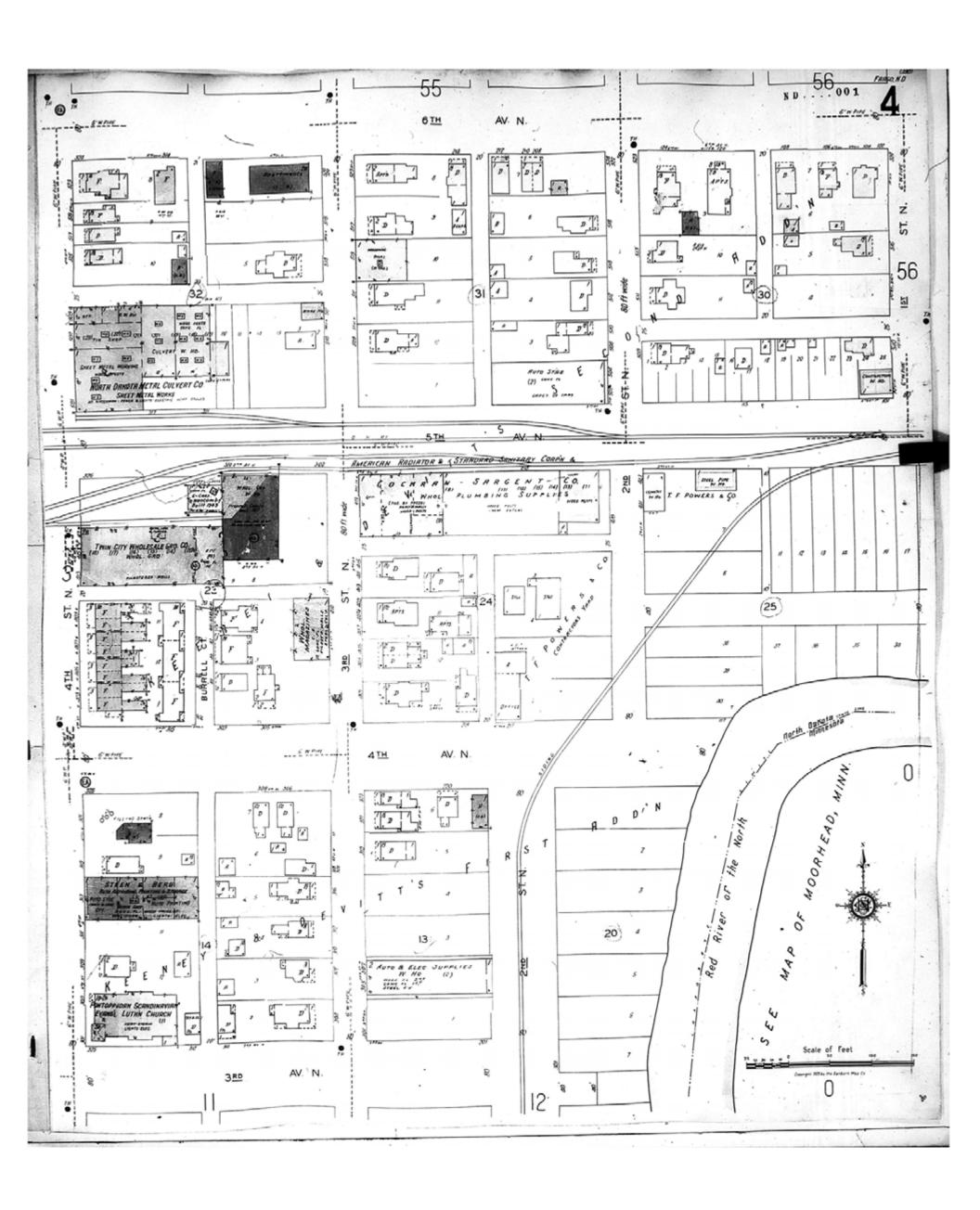
Revised Date:
Republished:
Sheet Number: 35

1922

Fargo, ND

Digital Images Created By Historical Information Gatherers, Inc.

HIG Project No. 121561





Map Type: Fire Insurance
Publisher: Sanborn Map Co.

Map Date: 1929

Revised Date: January 1950

Republished: Sheet Number: 4 1950

Fargo, ND

Digital Images Created By

Historical Information Gatherers, Inc.

HIG Project No. 121561





Map Type: Fire Insurance
Publisher: Sanborn Map Co.

Map Date: 1929

Revised Date: January 1950

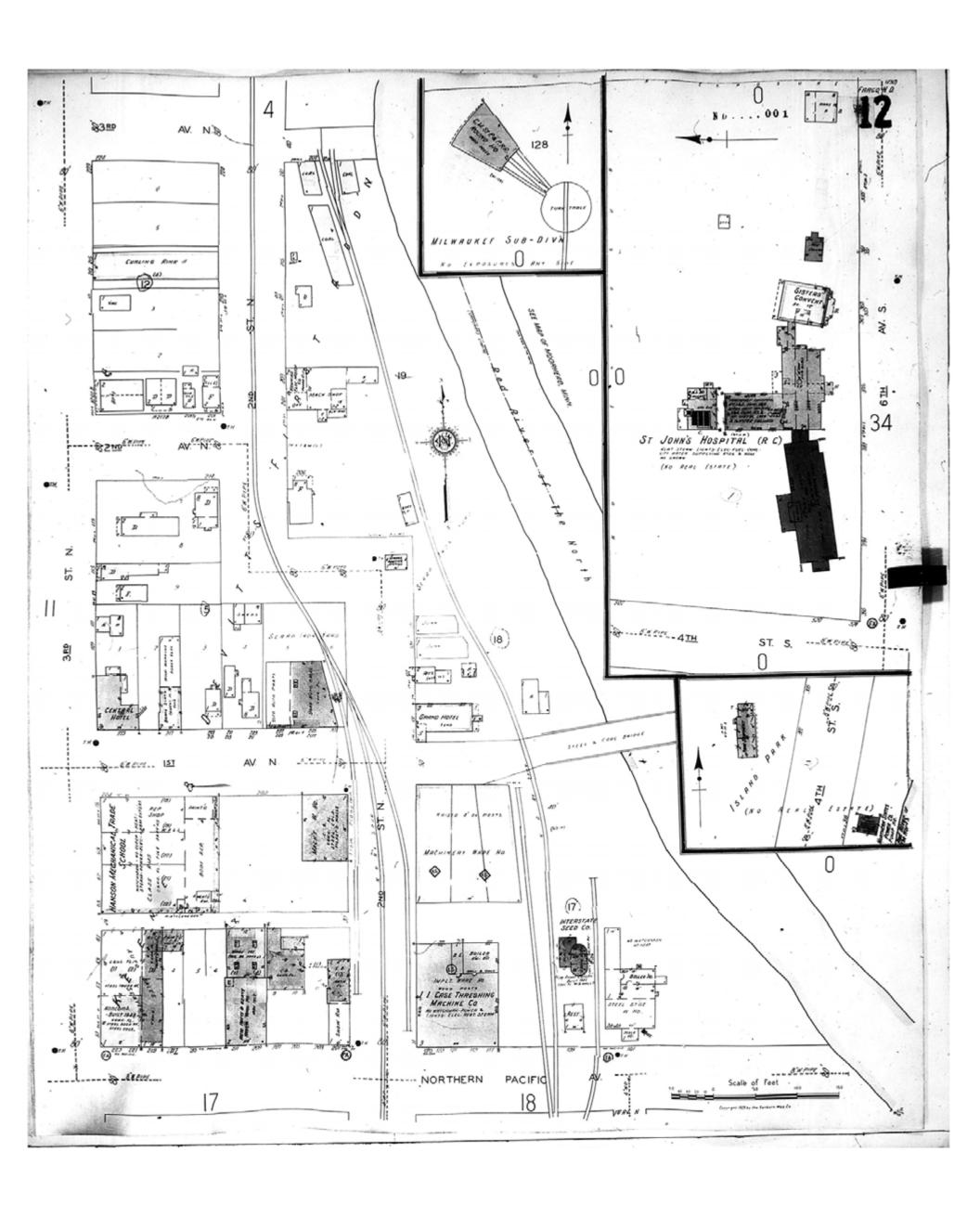
Republished: Sheet Number: 11 1950

Fargo, ND

Digital Images Created By

Historical Information Gatherers, Inc.

HIG Project No. 121561





Map Type: Fire Insurance
Publisher: Sanborn Map Co.

Map Date: 1929

Revised Date: January 1950

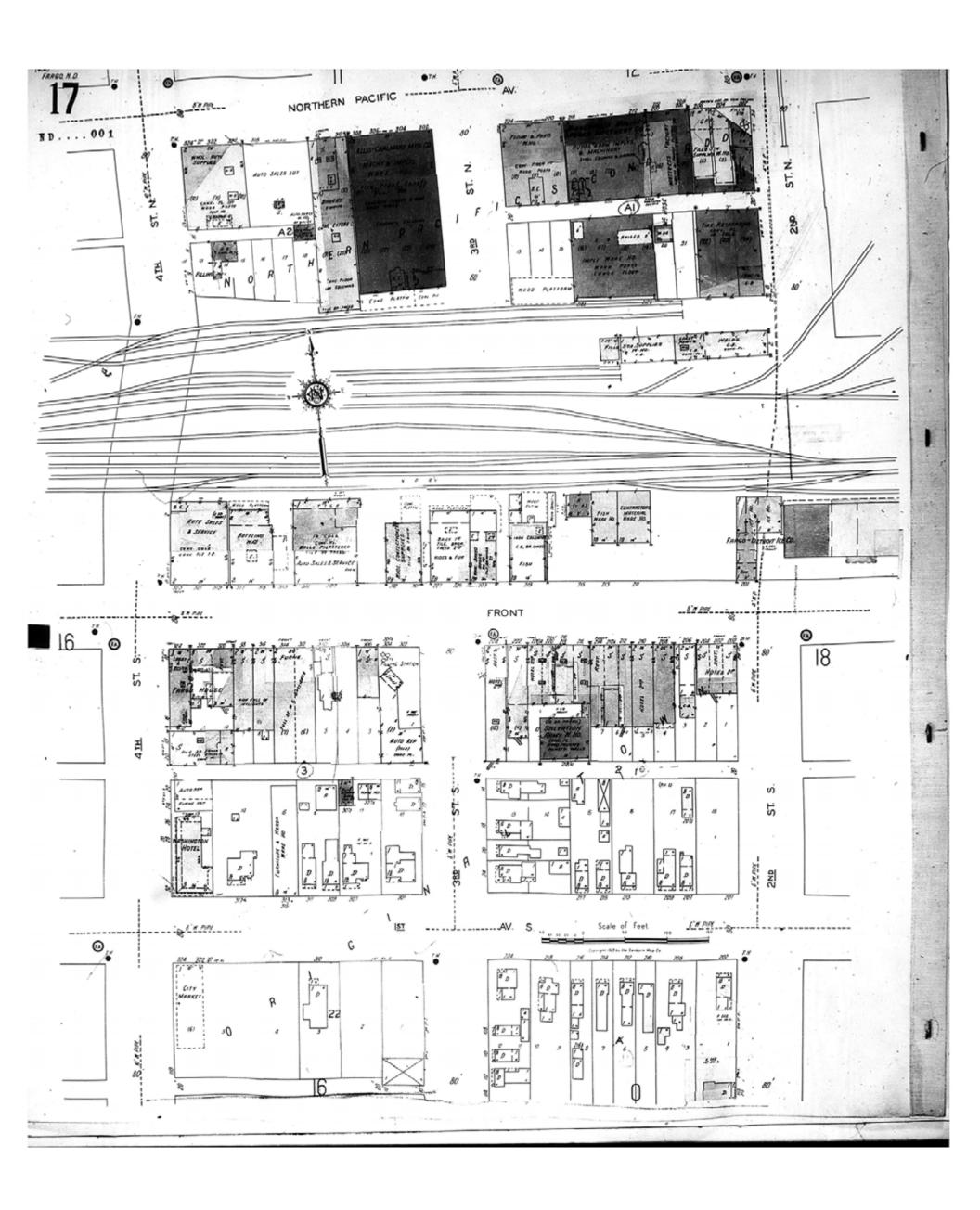
Republished: Sheet Number: 12 1950

Fargo, ND

Digital Images Created By

Historical Information Gatherers, Inc.

HIG Project No. 121561





Map Type: Fire Insurance
Publisher: Sanborn Map Co.

Map Date: 1929

Revised Date: January 1950

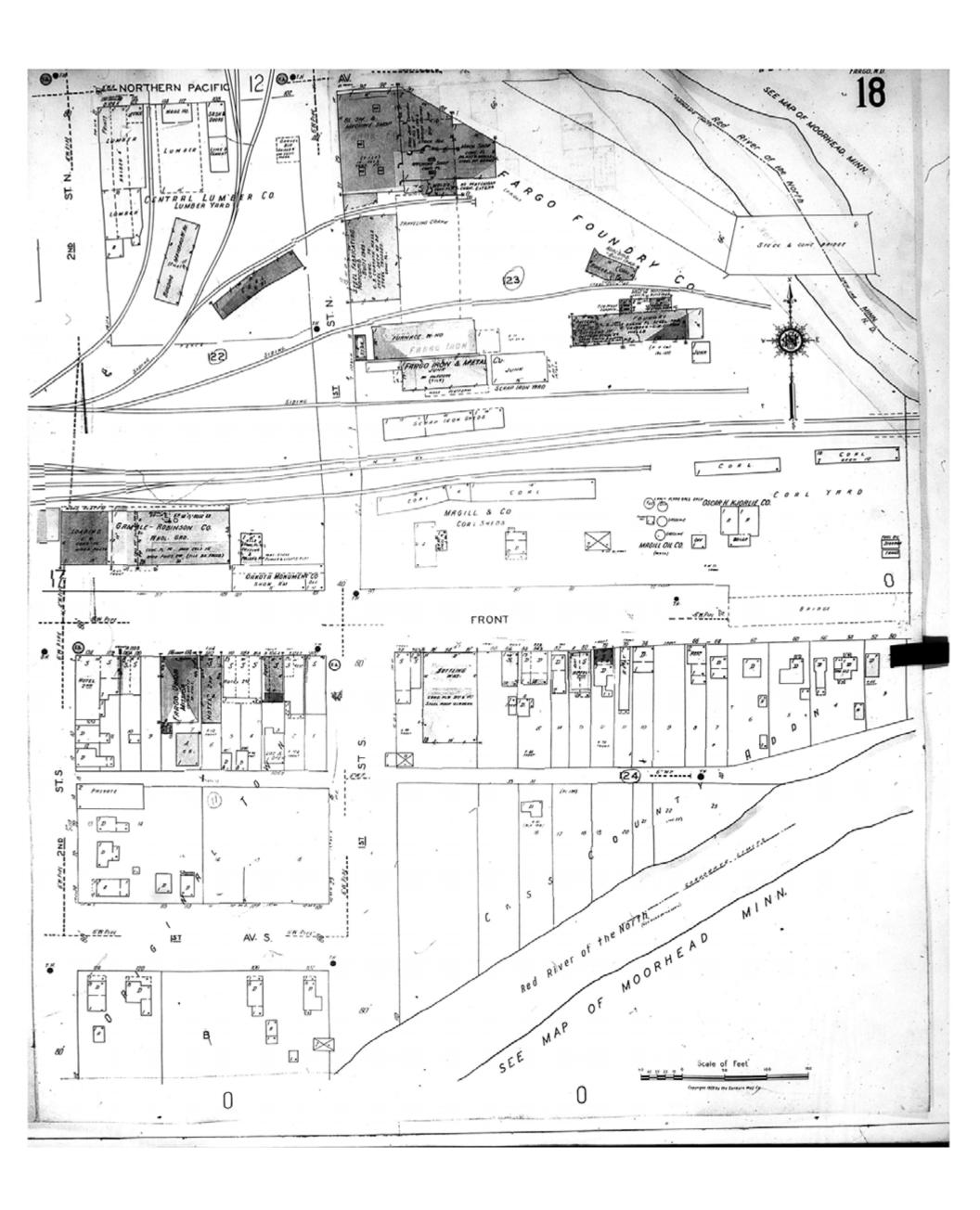
Republished: Sheet Number: 17 1950

Fargo, ND

Digital Images Created By

Historical Information Gatherers, Inc.

HIG Project No. 121561





Map Type: Fire Insurance
Publisher: Sanborn Map Co.

Map Date: 1929

Revised Date: January 1950

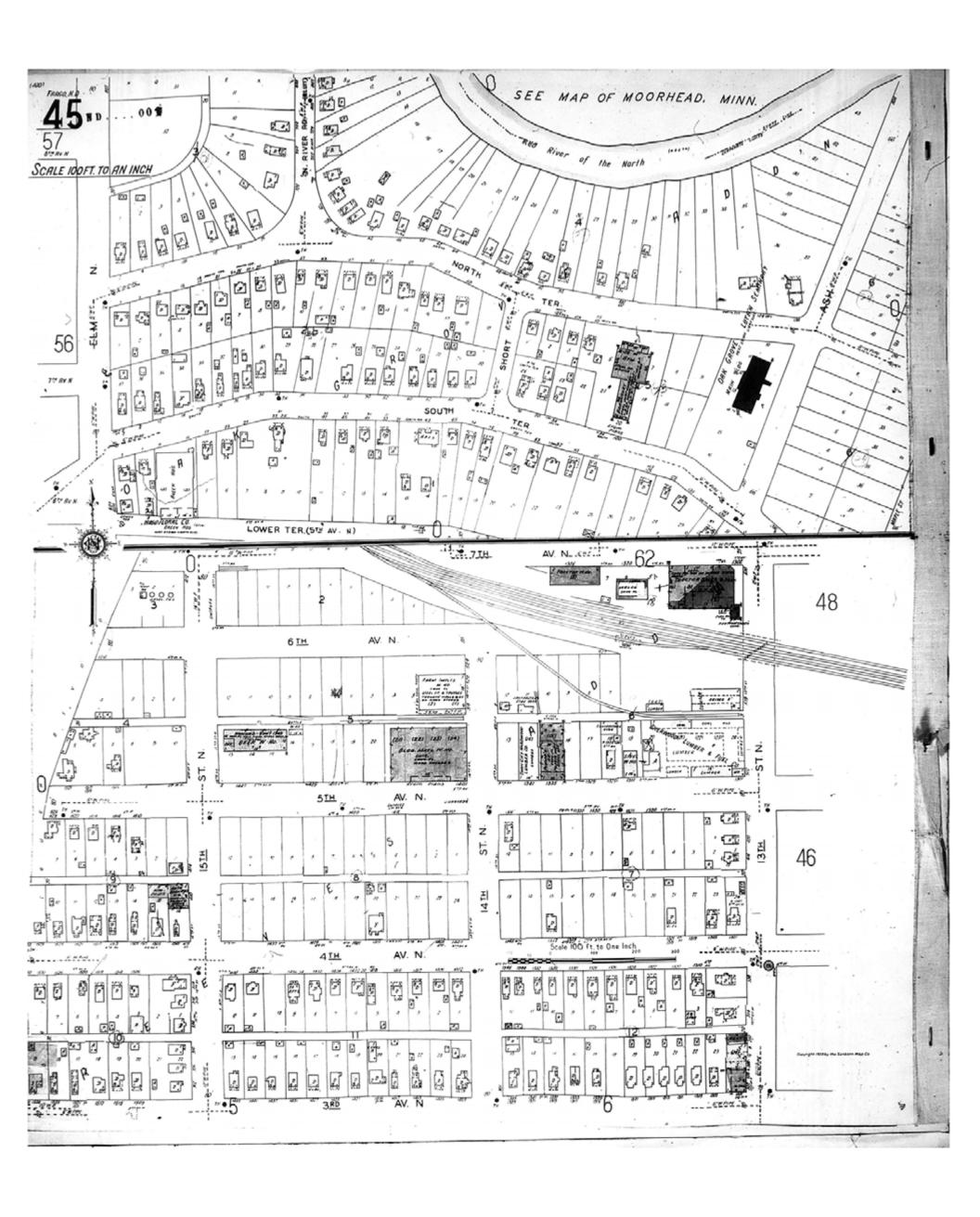
Republished: Sheet Number: 18 1950

Fargo, ND

Digital Images Created By

Historical Information Gatherers, Inc.

HIG Project No. 121561





Map Type: Fire Insurance
Publisher: Sanborn Map Co.

Map Date: 1929

Revised Date: January 1950

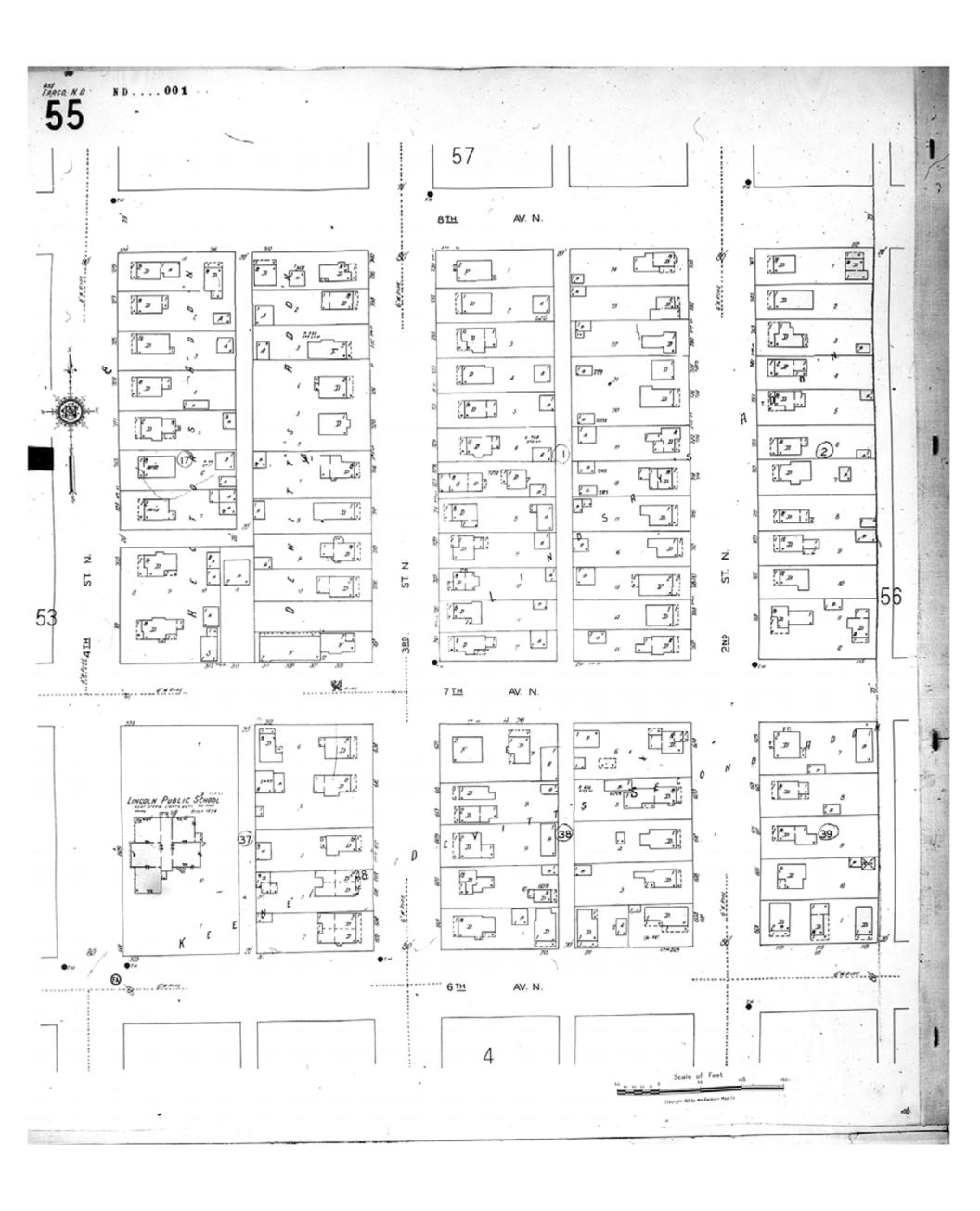
Republished: Sheet Number: 45 1950

Fargo, ND

Digital Images Created By

Historical Information Gatherers, Inc.

HIG Project No. 121561





Map Type: Fire Insurance
Publisher: Sanborn Map Co.

Map Date: 1929

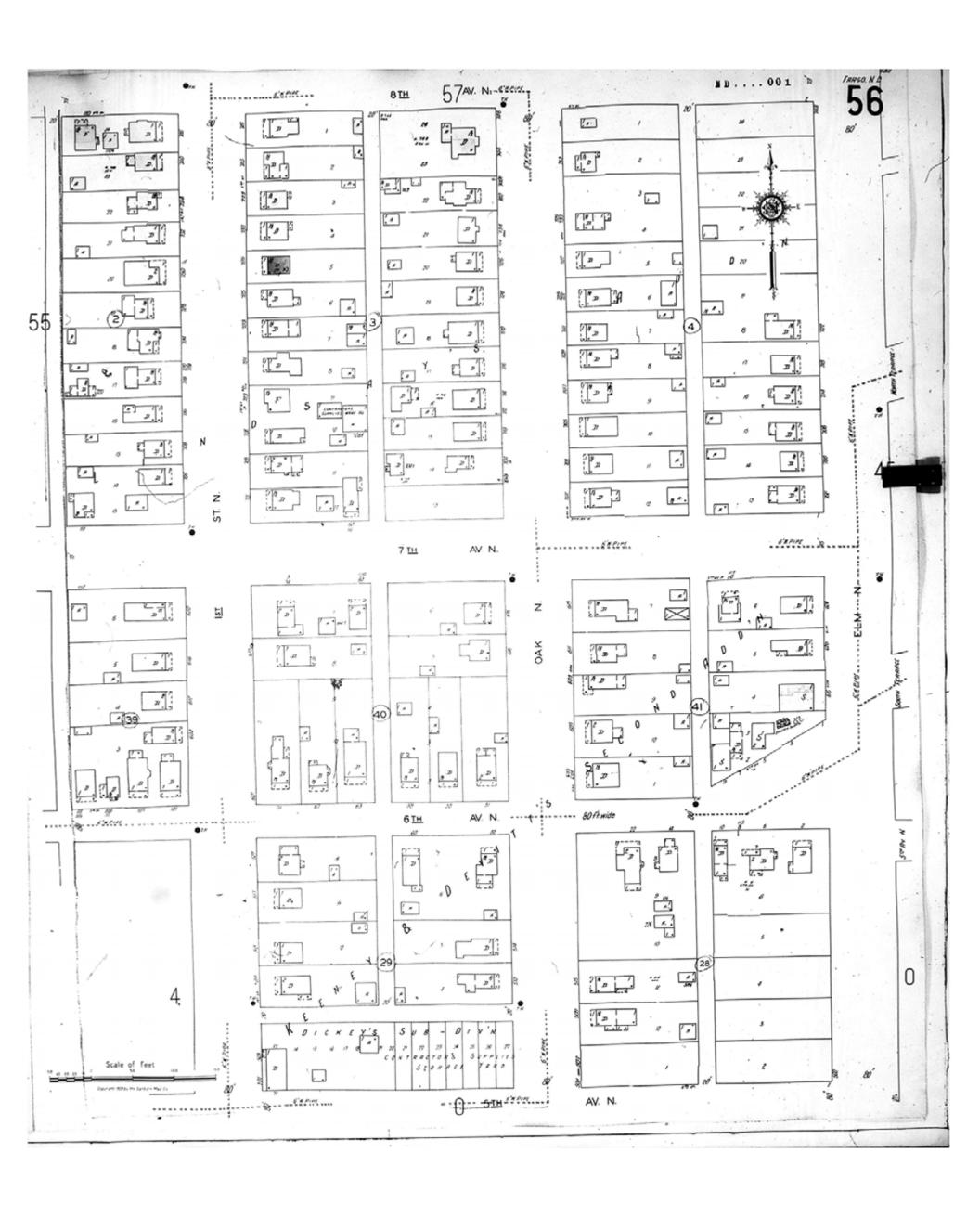
Revised Date: January 1950

Republished: Sheet Number: 55 1950

Fargo, ND

Digital Images Created By Historical Information Gatherers, Inc.

HIG Project No. 121561





Map Type: Fire Insurance
Publisher: Sanborn Map Co.

Map Date: 1929

Revised Date: January 1950

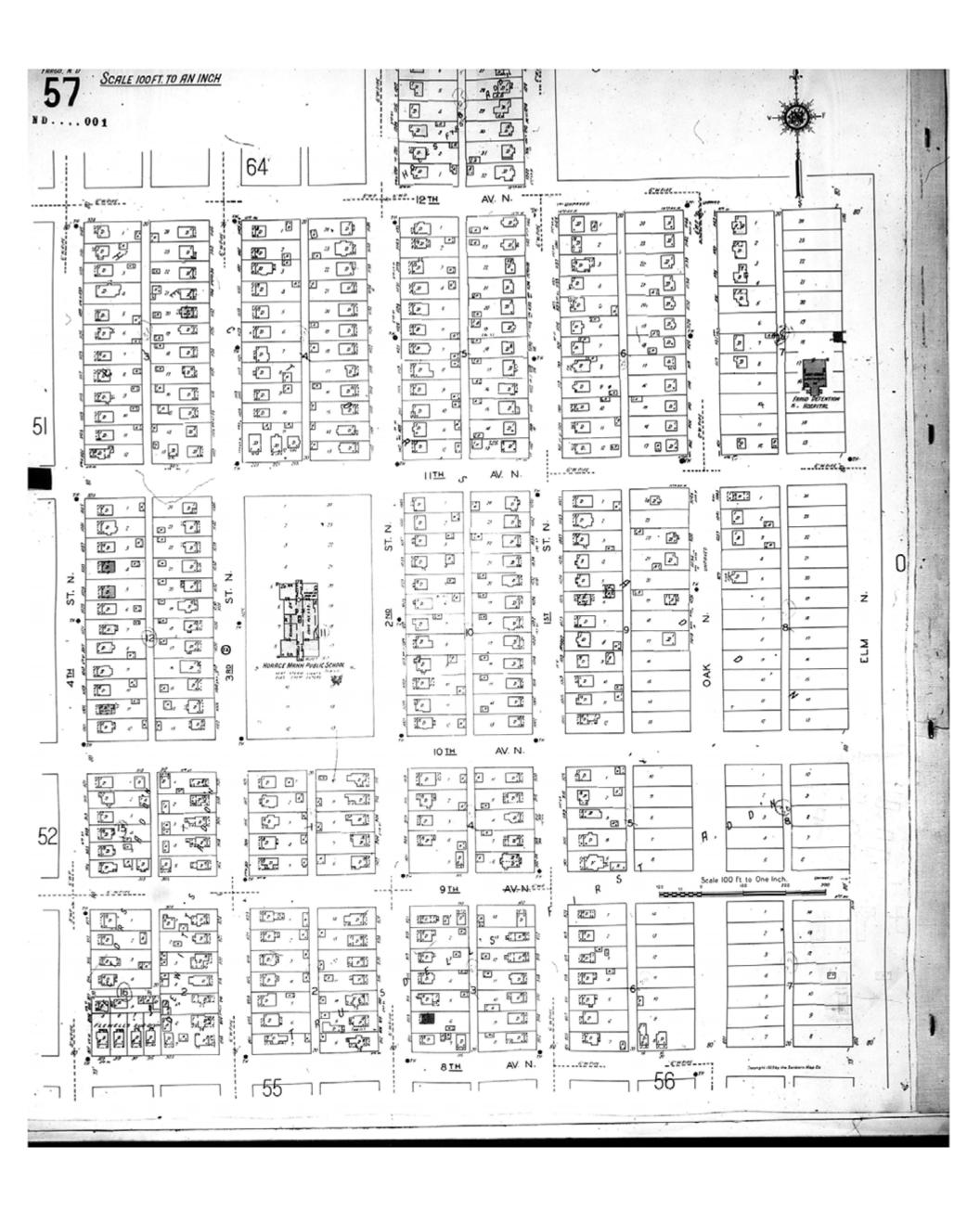
Republished: Sheet Number: 56 1950

Fargo, ND

Digital Images Created By

Historical Information Gatherers, Inc.

HIG Project No. 121561





Map Type: Fire Insurance
Publisher: Sanborn Map Co.

Map Date: 1929

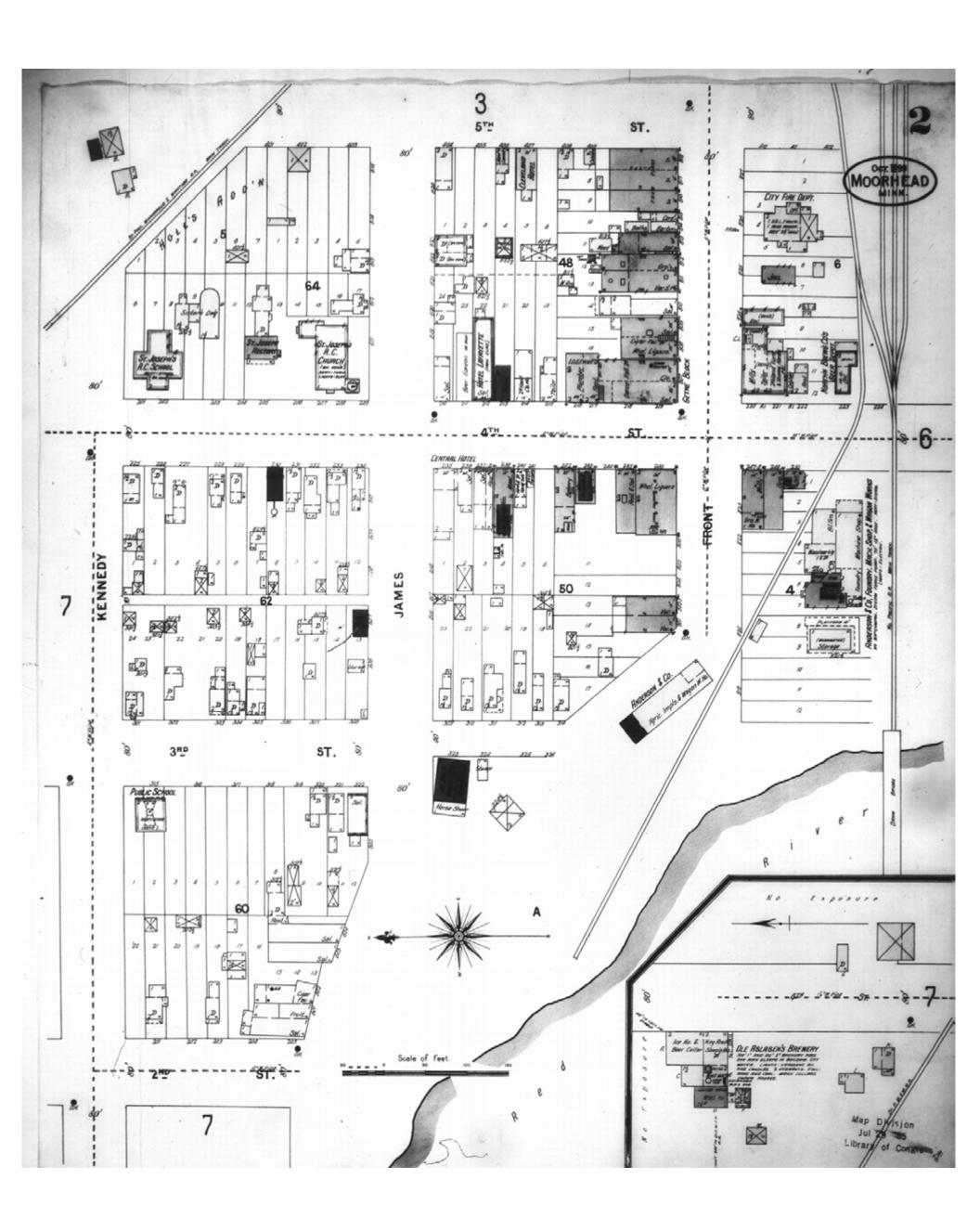
Revised Date: January 1950

Republished: Sheet Number: 57 1950

Fargo, ND

Digital Images Created By Historical Information Gatherers, Inc.

HIG Project No. 121561





Map Type: Fire Insurance

Publisher: Sanborn-Perris Map Co.

Map Date: October 1899

Revised Date:
Republished:
Sheet Number: 2

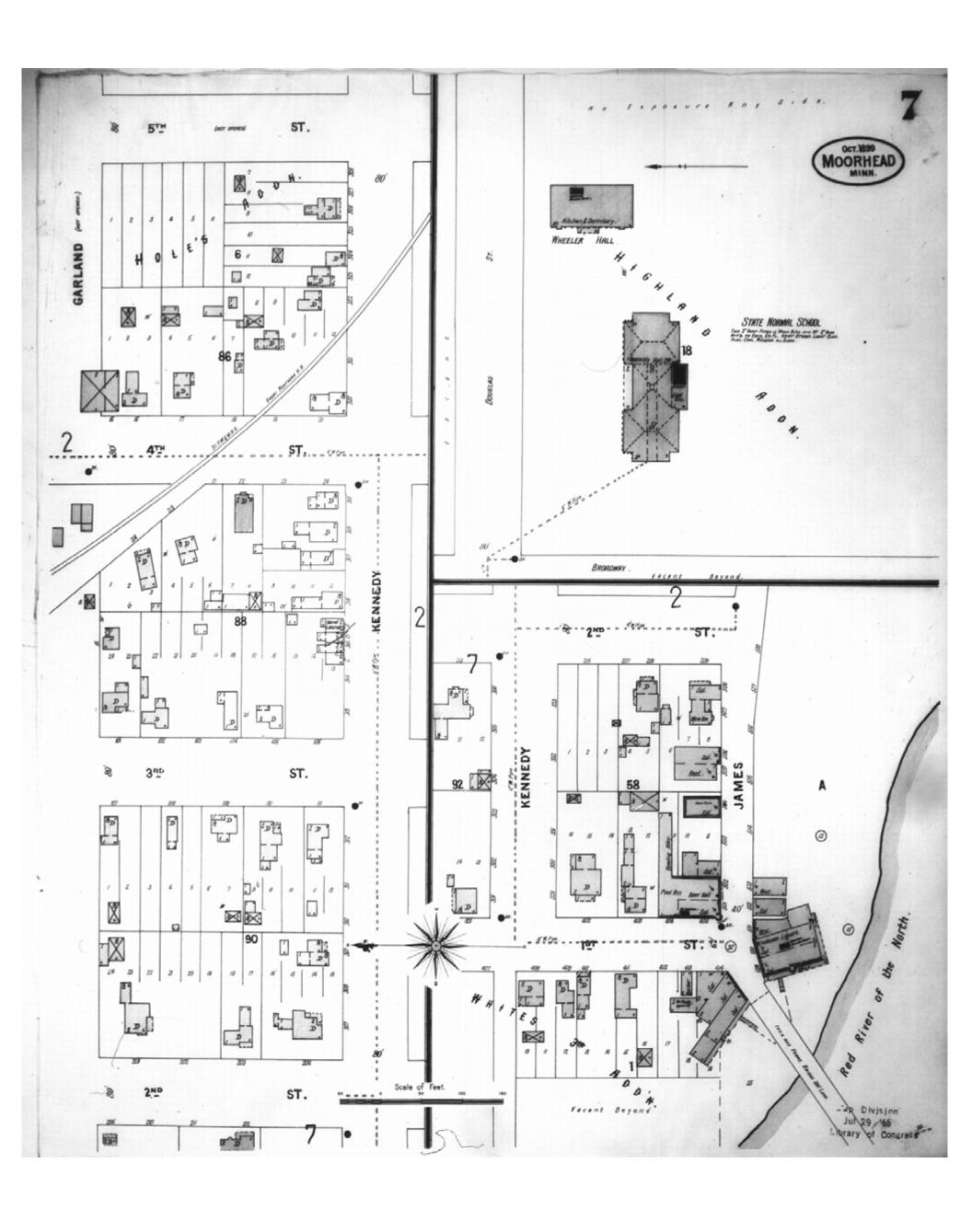
1899

Moorhead, MN

Digital Images Created By

Historical Information Gatherers, Inc.

HIG Project No. 121561





Map Type: Fire Insurance

Publisher: Sanborn-Perris Map Co.

Map Date: October 1899

Revised Date:
Republished:
Sheet Number: 7

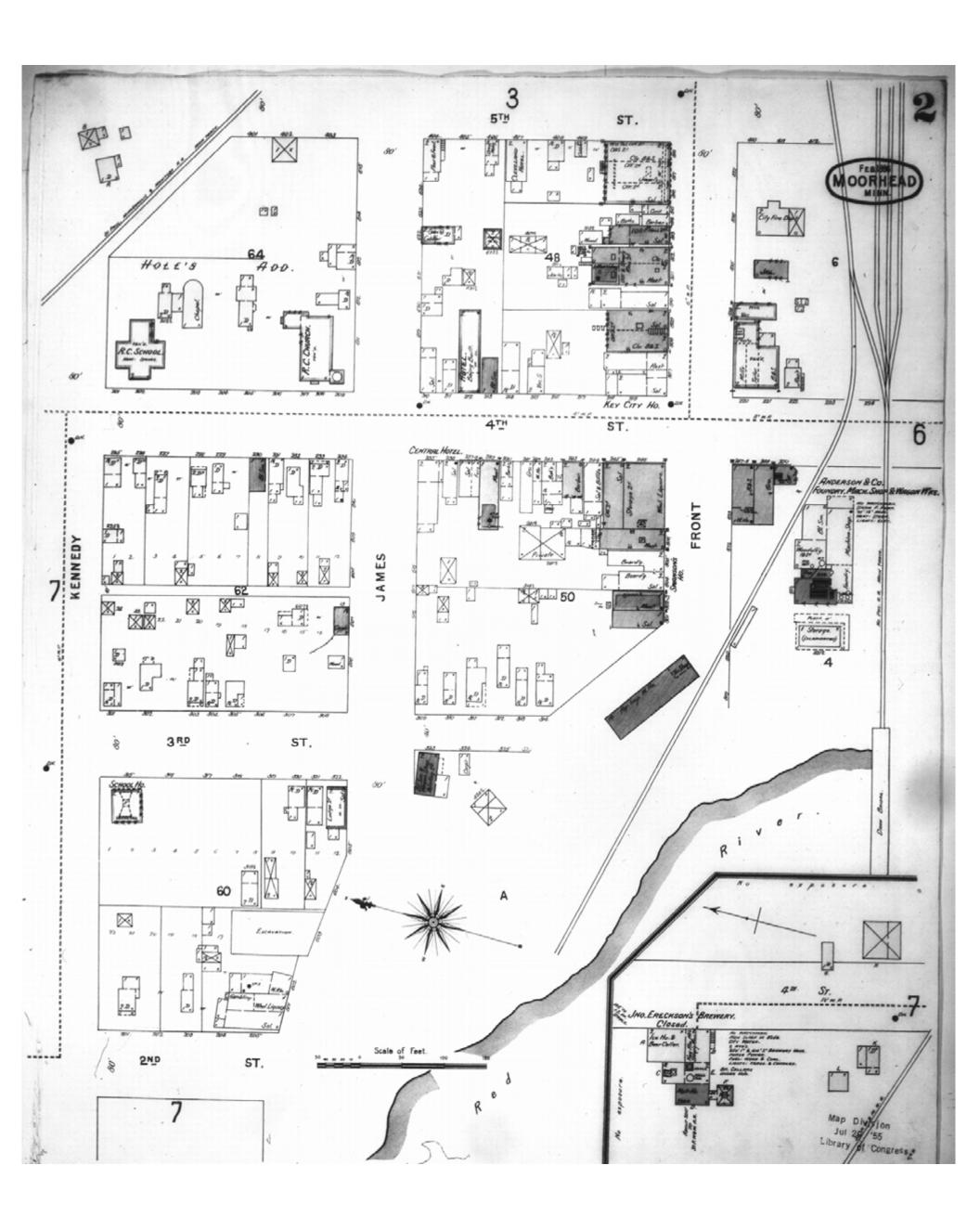
1899

Moorhead, MN

Digital Images Created By

Historical Information Gatherers, Inc.

HIG Project No. 121561





Map Type: Fire Insurance

Publisher: Sanborn-Perris Map Co.

Map Date: February 1896

Revised Date:
Republished:
Sheet Number: 2

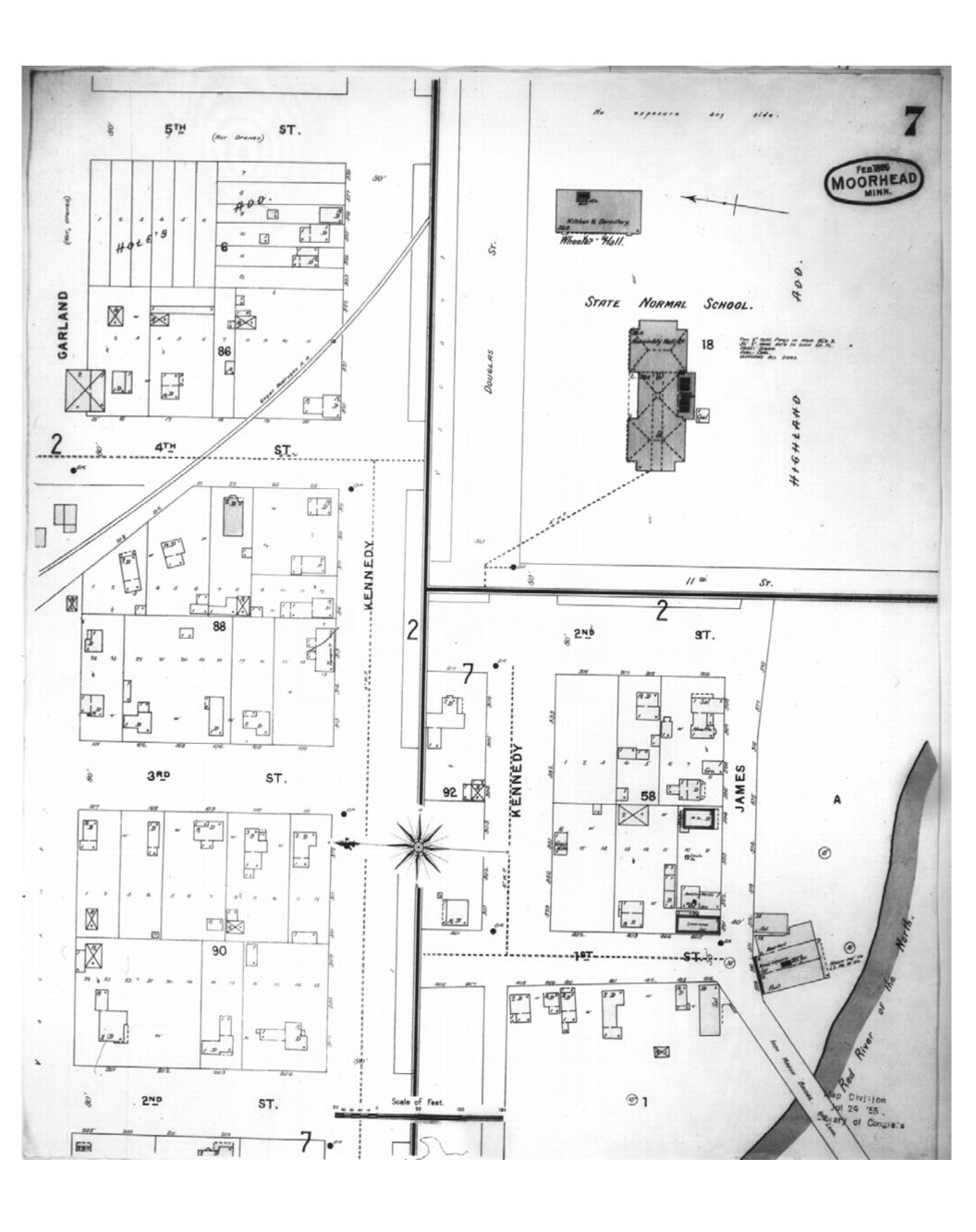
1896

Moorhead, MN

Digital Images Created By

Historical Information Gatherers, Inc.

HIG Project No. 121561





Map Type: Fire Insurance

Publisher: Sanborn-Perris Map Co.

Map Date: February 1896

Revised Date:
Republished:
Sheet Number: 7

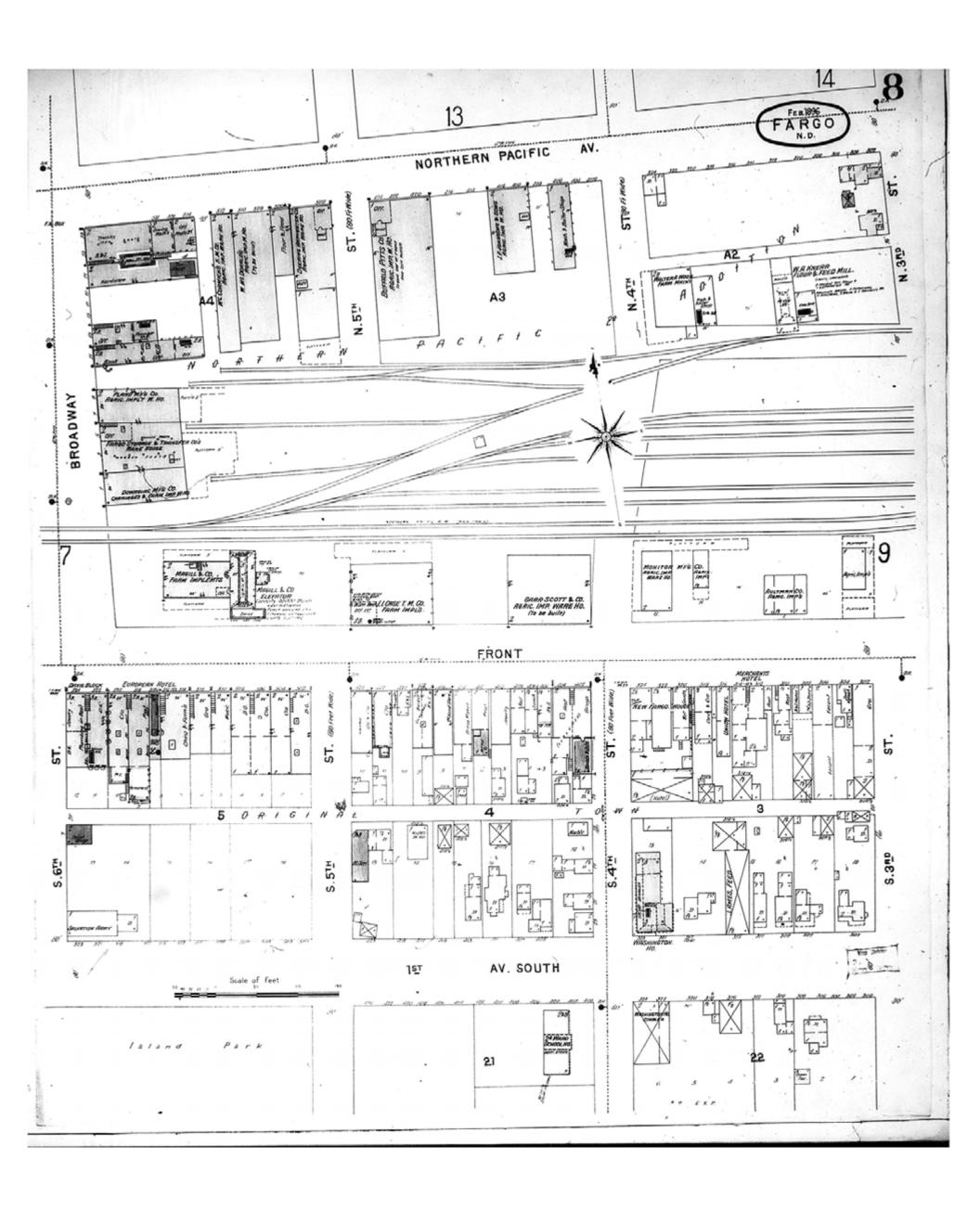
1896

Moorhead, MN

Digital Images Created By

Historical Information Gatherers, Inc.

HIG Project No. 121561





Map Type: Fire Insurance

Publisher: Sanborn-Perris Map Co.

Map Date: February 1896 Revised Date:

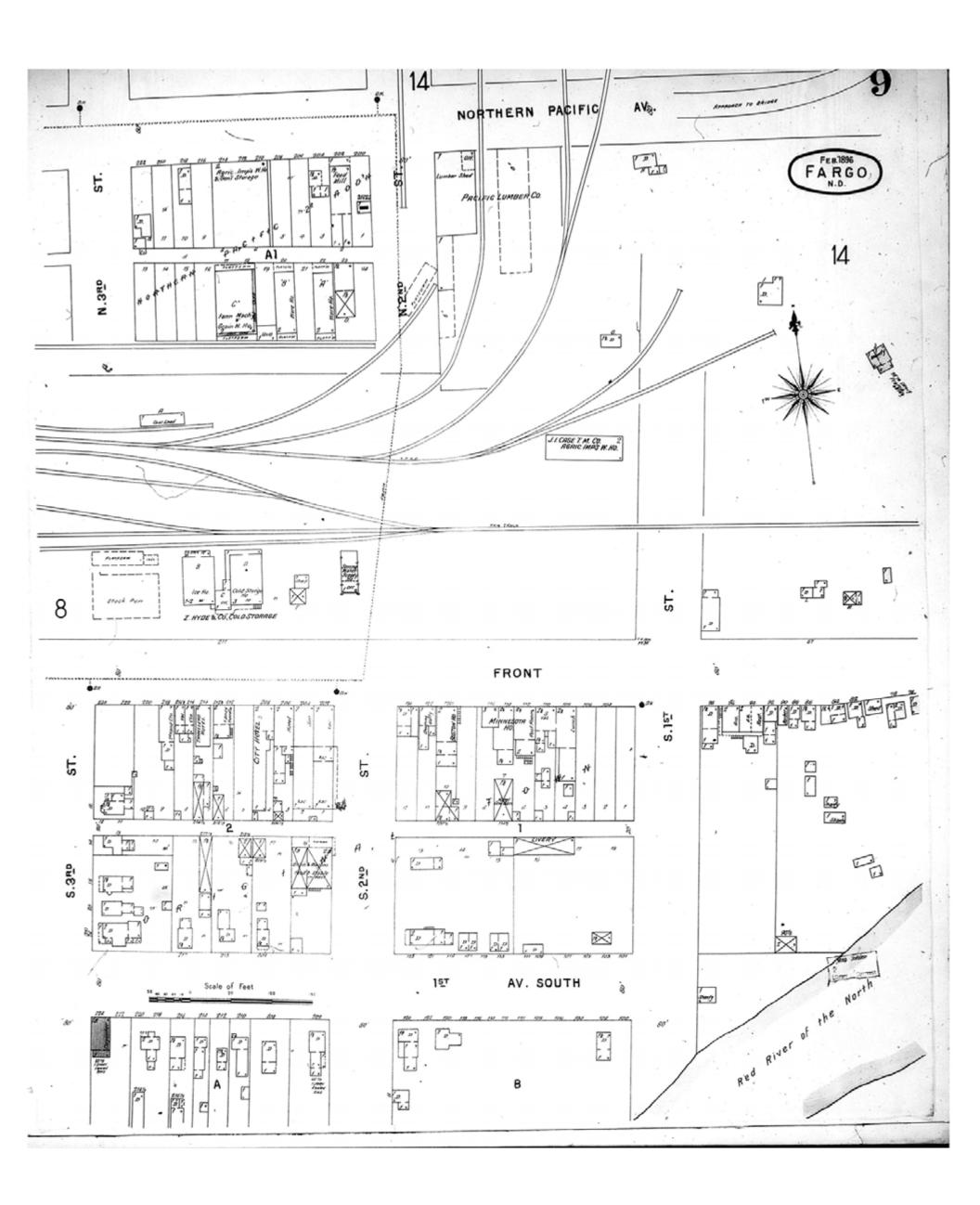
Republished: Sheet Number: 8 1896

Fargo, ND

Digital Images Created By

Historical Information Gatherers, Inc.

HIG Project No. 121561





Map Type: Fire Insurance

Publisher: Sanborn-Perris Map Co.

Map Date: February 1896

Revised Date:
Republished:
Sheet Number: 9

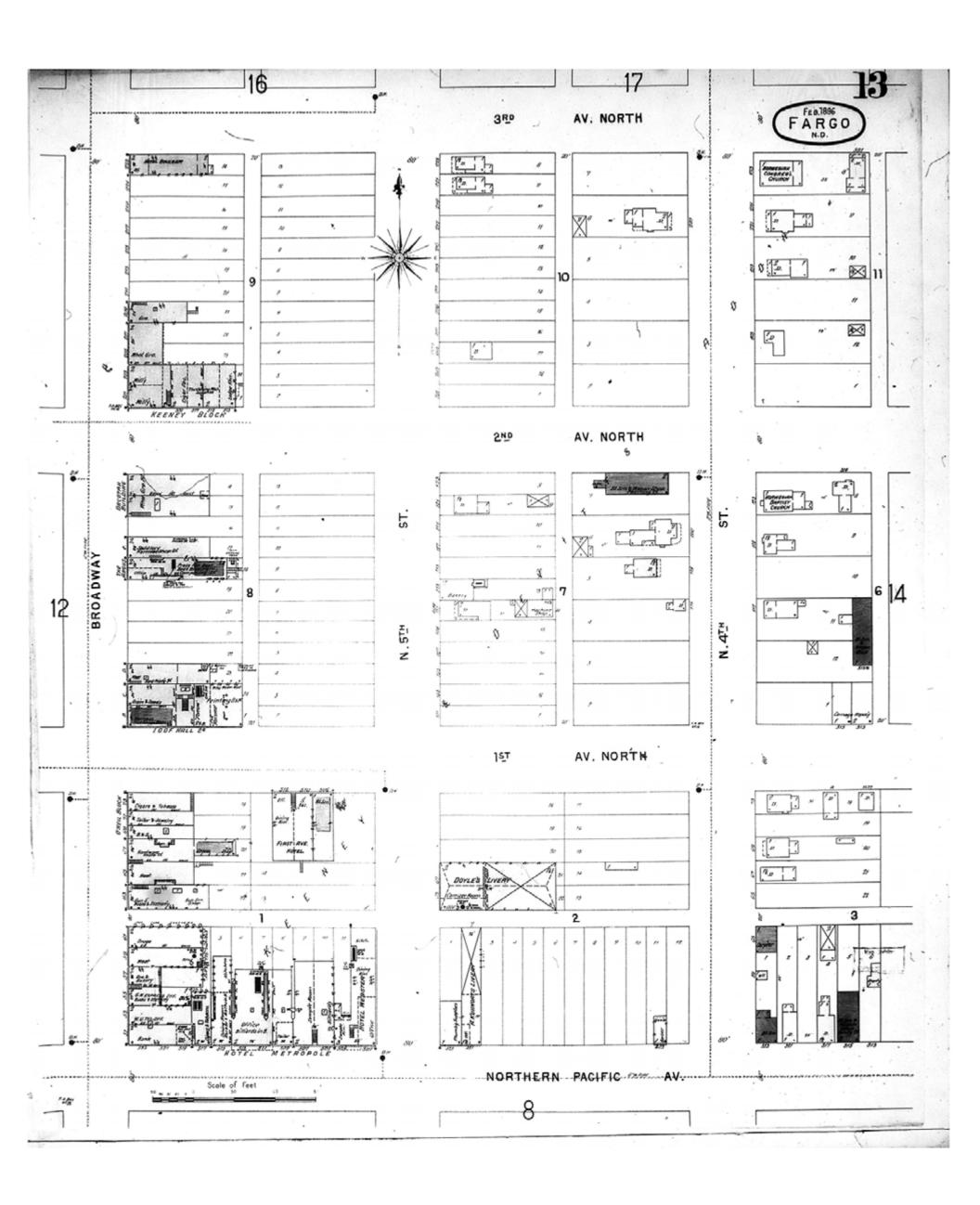
1896

Fargo, ND

Digital Images Created By

Historical Information Gatherers, Inc.

HIG Project No. 121561





Map Type: Fire Insurance

Publisher: Sanborn-Perris Map Co.

Map Date: February 1896

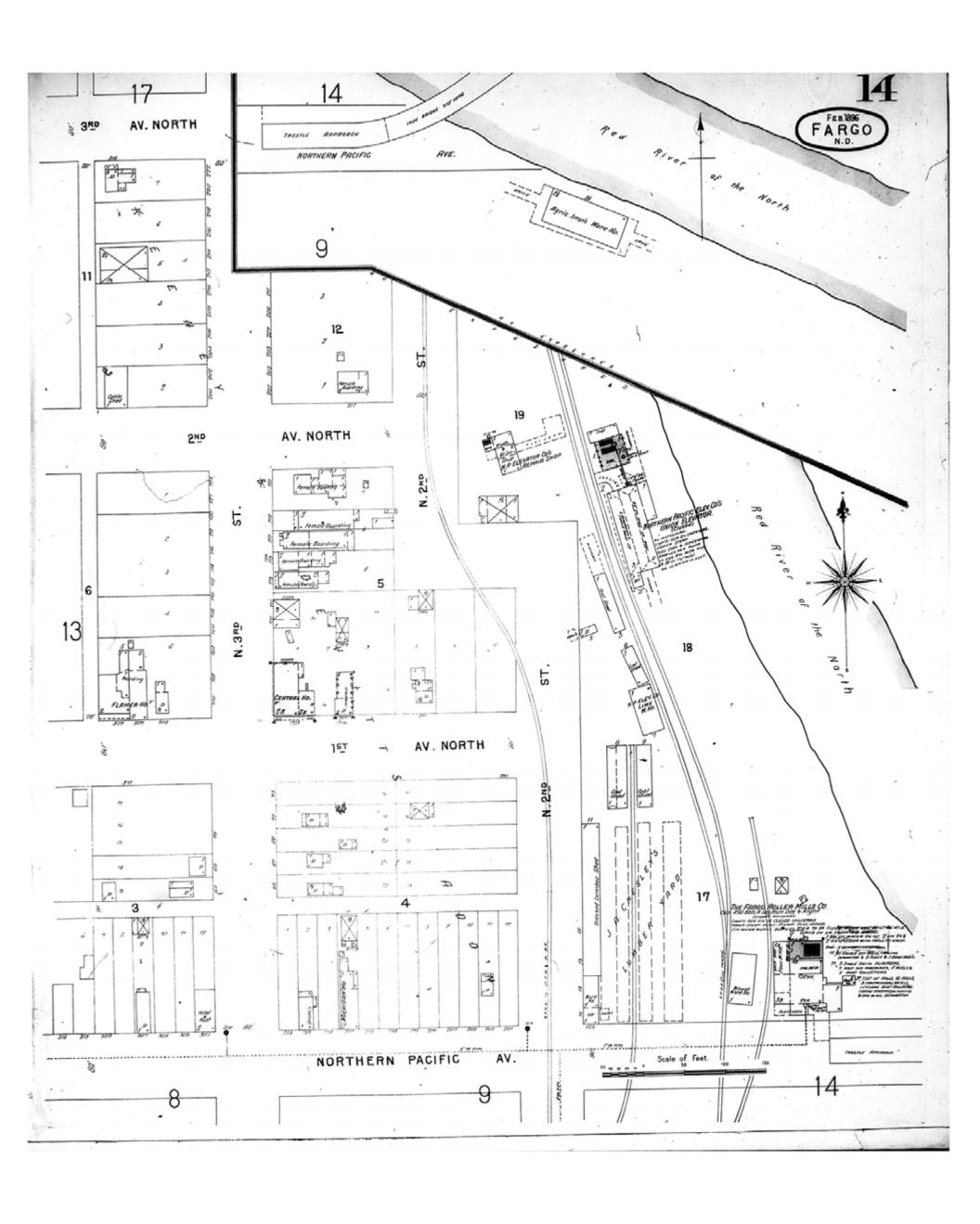
Revised Date:
Republished:
Sheet Number: 13

1896

Fargo, ND

Digital Images Created By Historical Information Gatherers, Inc.

HIG Project No. 121561





Map Type: Fire Insurance

Publisher: Sanborn-Perris Map Co.

Map Date: February 1896

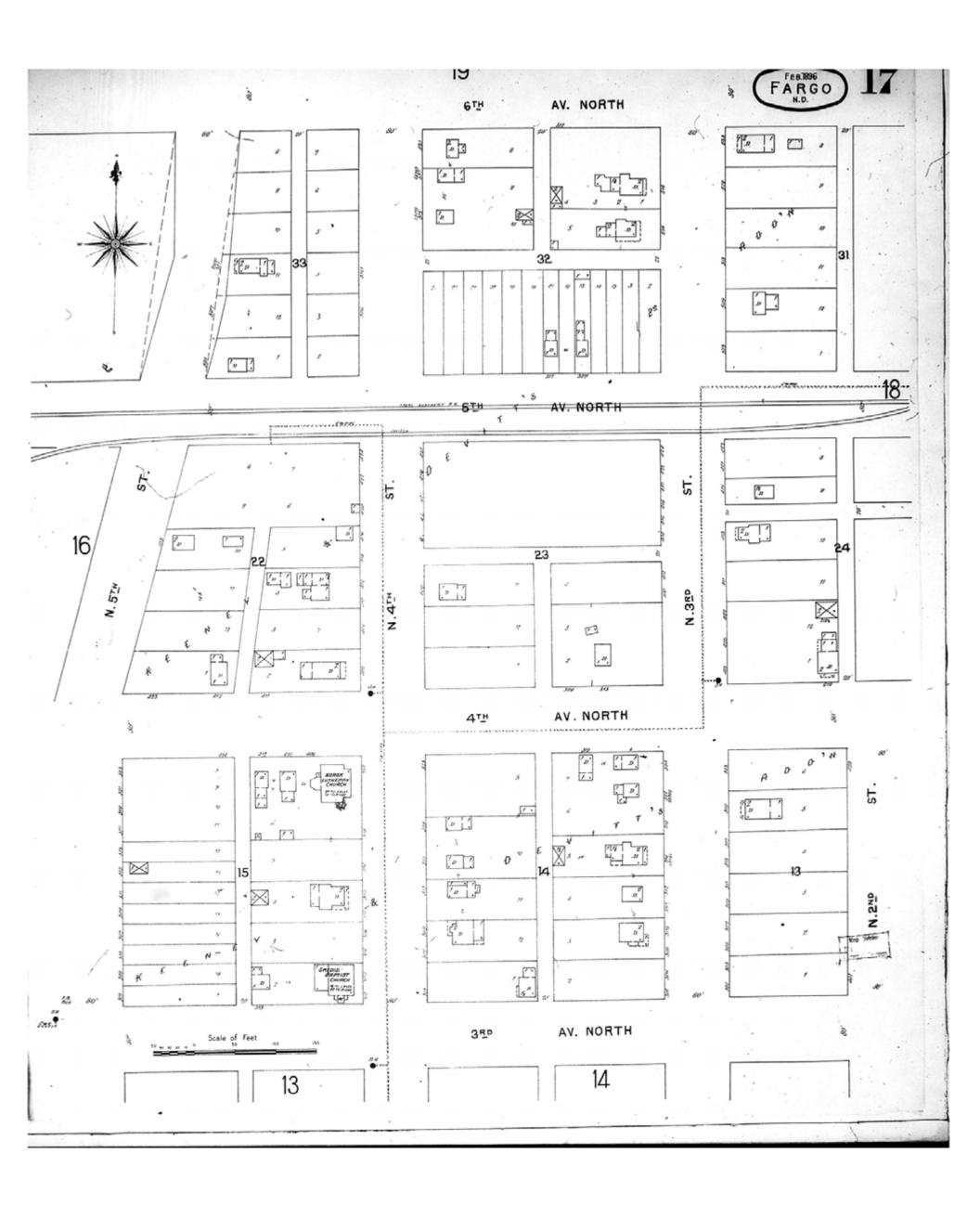
Revised Date:
Republished:
Sheet Number: 14

1896

Fargo, ND

Digital Images Created By Historical Information Gatherers, Inc.

HIG Project No. 121561





Map Type: Fire Insurance

Publisher: Sanborn-Perris Map Co.

Map Date: February 1896

Revised Date:
Republished:
Sheet Number: 17

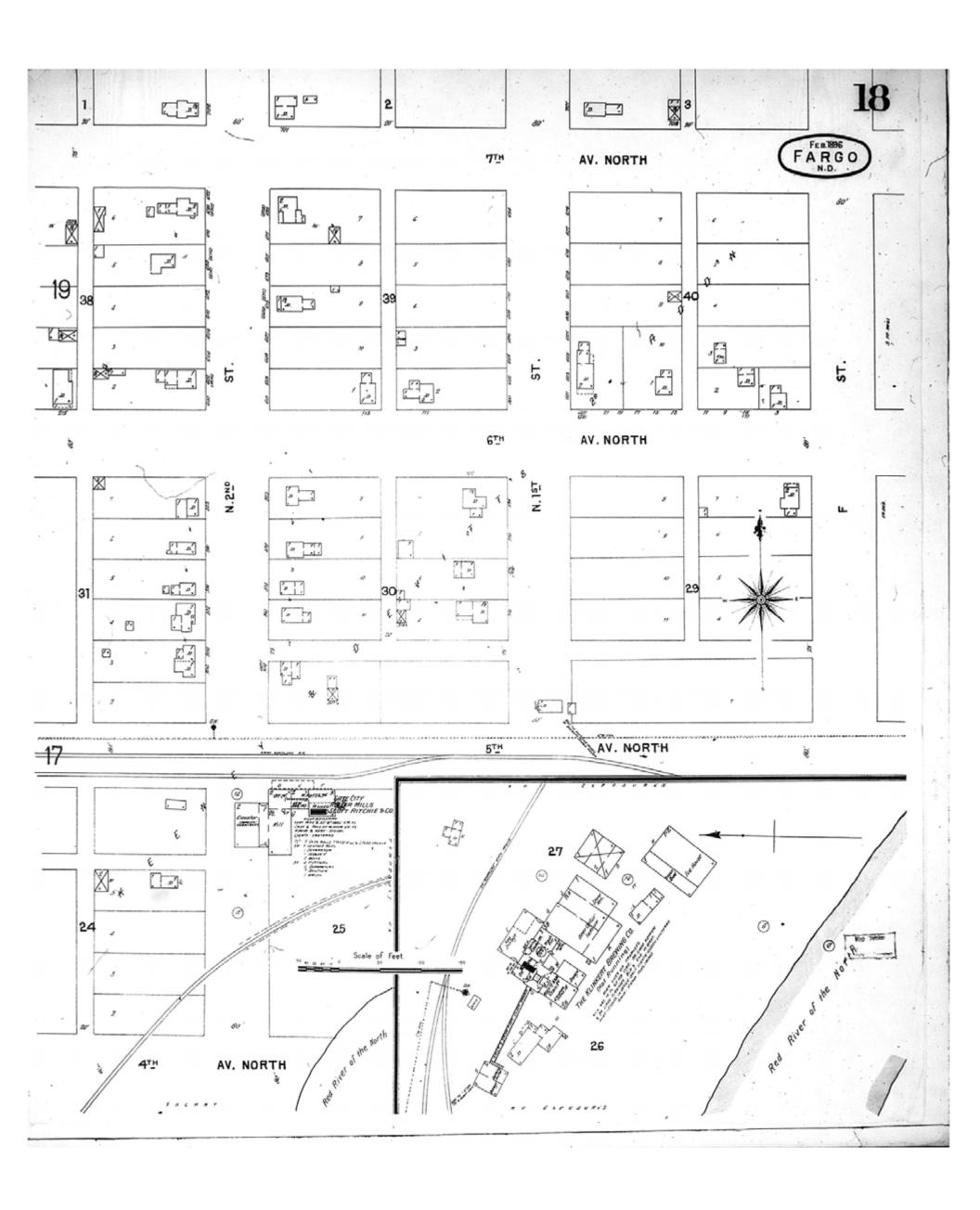
1896

Fargo, ND

Digital Images Created By

Historical Information Gatherers, Inc.

HIG Project No. 121561





Map Type: Fire Insurance

Publisher: Sanborn-Perris Map Co.

Map Date: February 1896

Revised Date:
Republished:
Sheet Number: 18

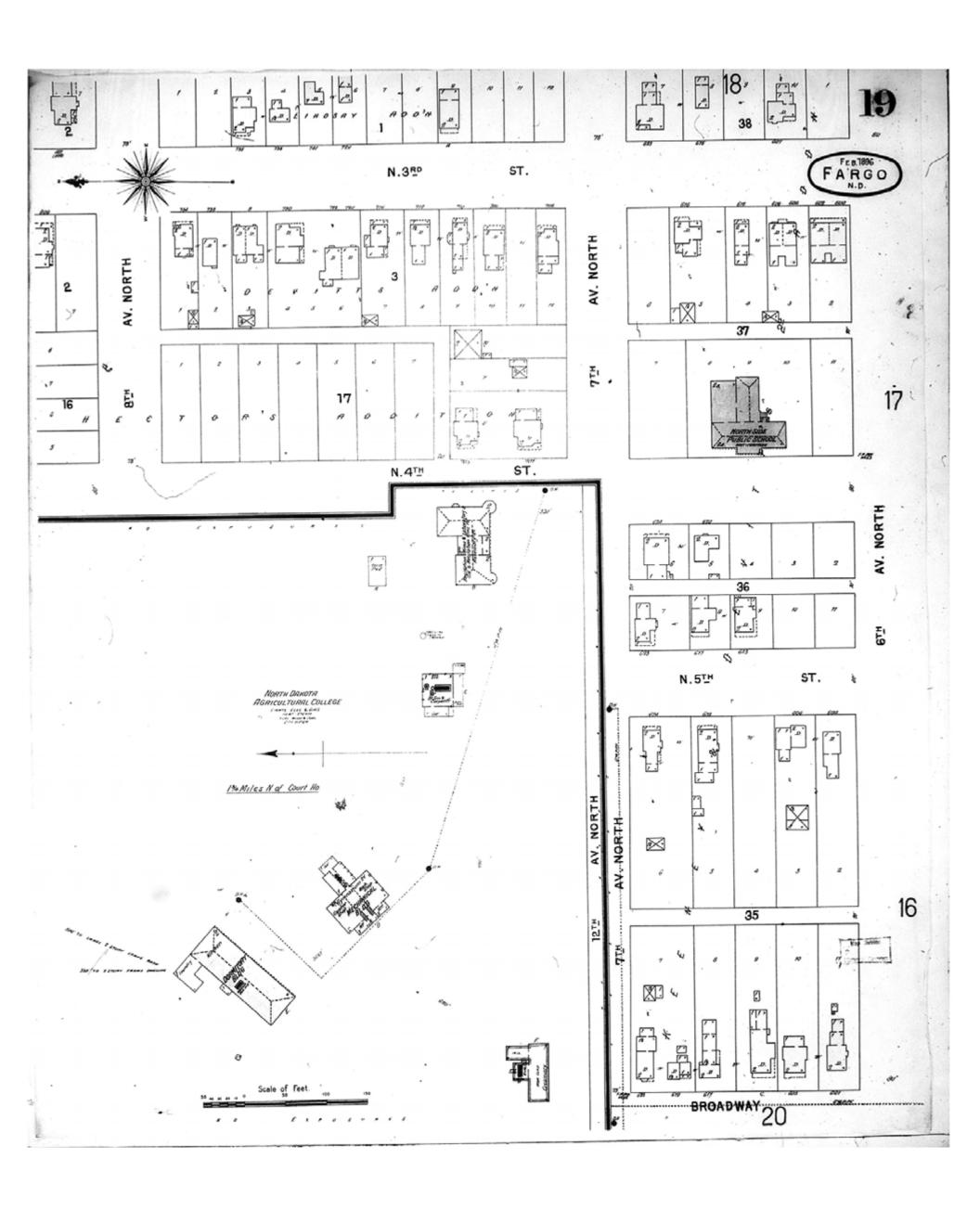
1896

Fargo, ND

Digital Images Created By

Historical Information Gatherers, Inc.

HIG Project No. 121561





Map Type: Fire Insurance

Publisher: Sanborn-Perris Map Co.

Map Date: February 1896

Revised Date:
Republished:
Sheet Number: 19

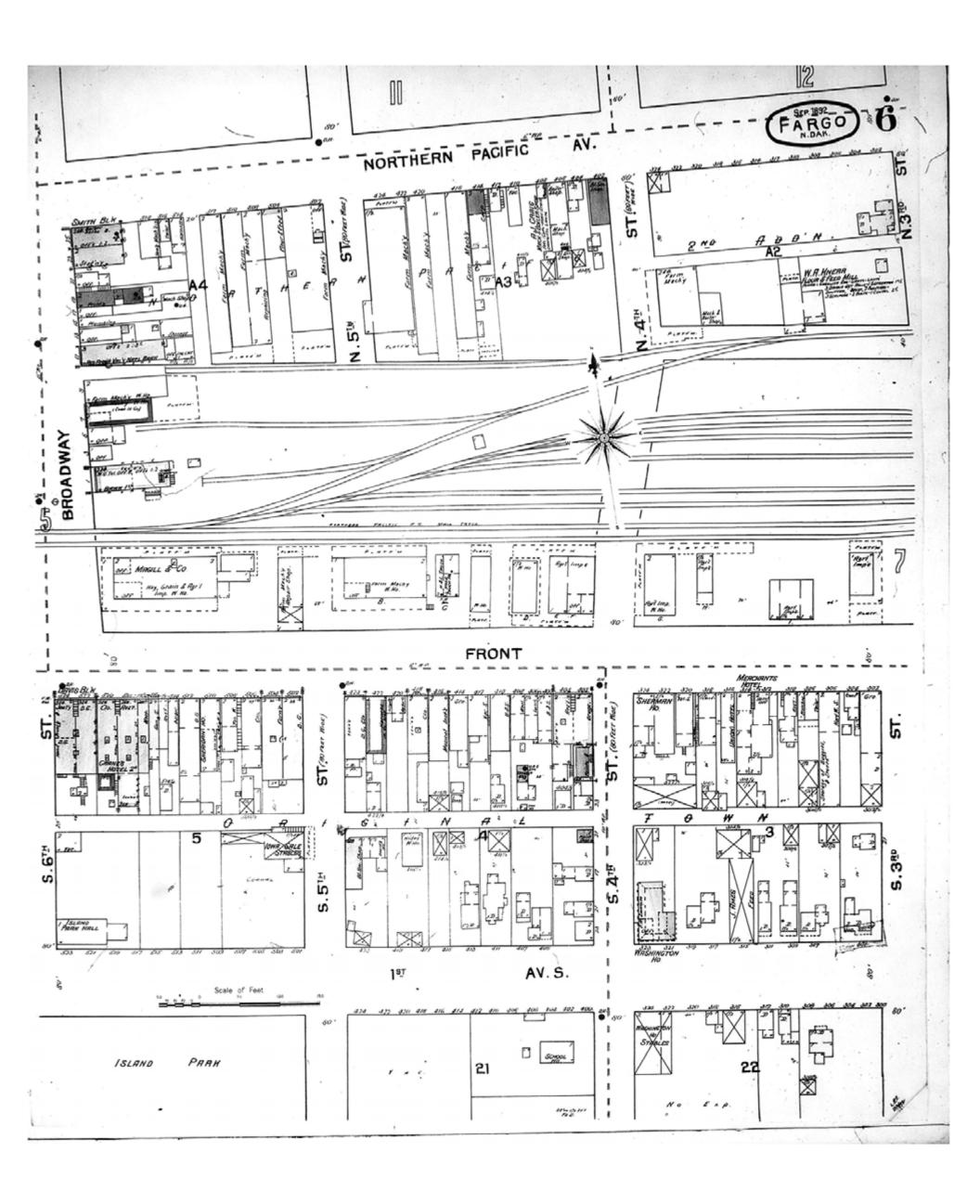
1896

Fargo, ND

Digital Images Created By

Historical Information Gatherers, Inc.

HIG Project No. 121561





Map Type: Fire Insurance

Publisher: Sanborn-Perris Map Co.

Map Date: September 1892

Revised Date:
Republished:
Sheet Number: 6

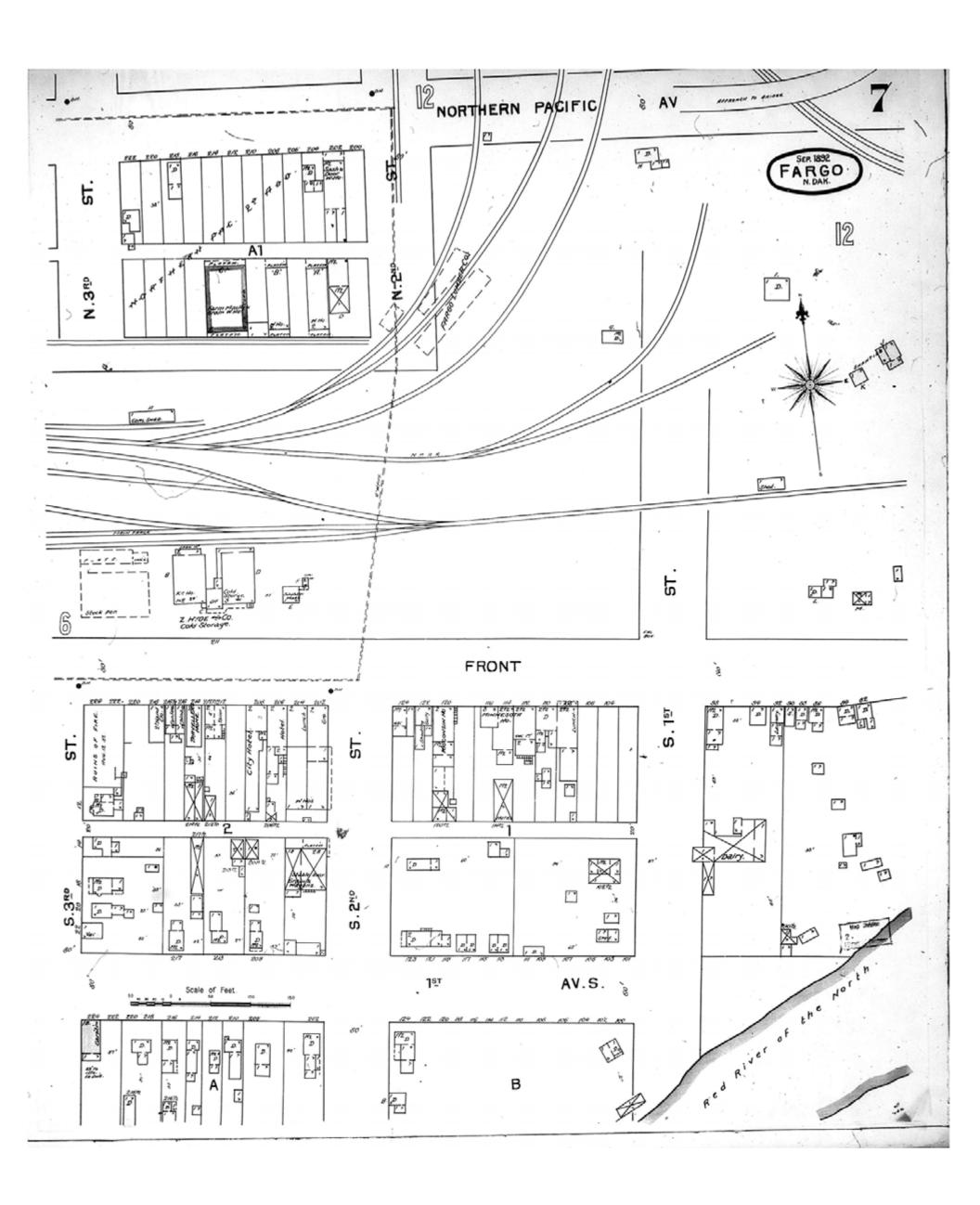
1892

Fargo, ND

Digital Images Created By

Historical Information Gatherers, Inc.

HIG Project No. 121561





Map Type: Fire Insurance

Publisher: Sanborn-Perris Map Co.

Map Date: September 1892

Revised Date:
Republished:
Sheet Number: 7

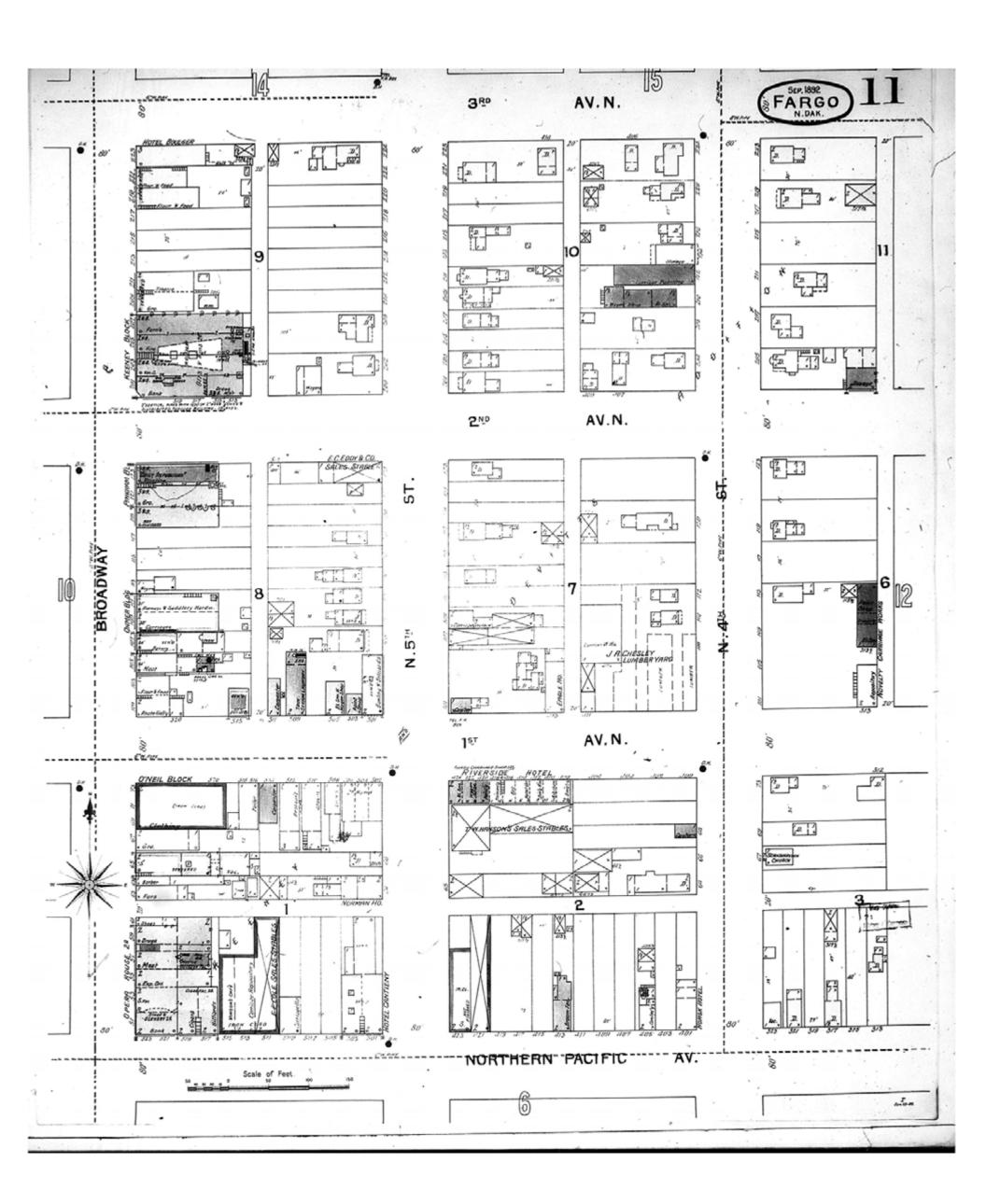
1892

Fargo, ND

Digital Images Created By

Historical Information Gatherers, Inc.

HIG Project No. 121561





Map Type: Fire Insurance

Publisher: Sanborn-Perris Map Co.

Map Date: September 1892

Revised Date:
Republished:
Sheet Number: 11

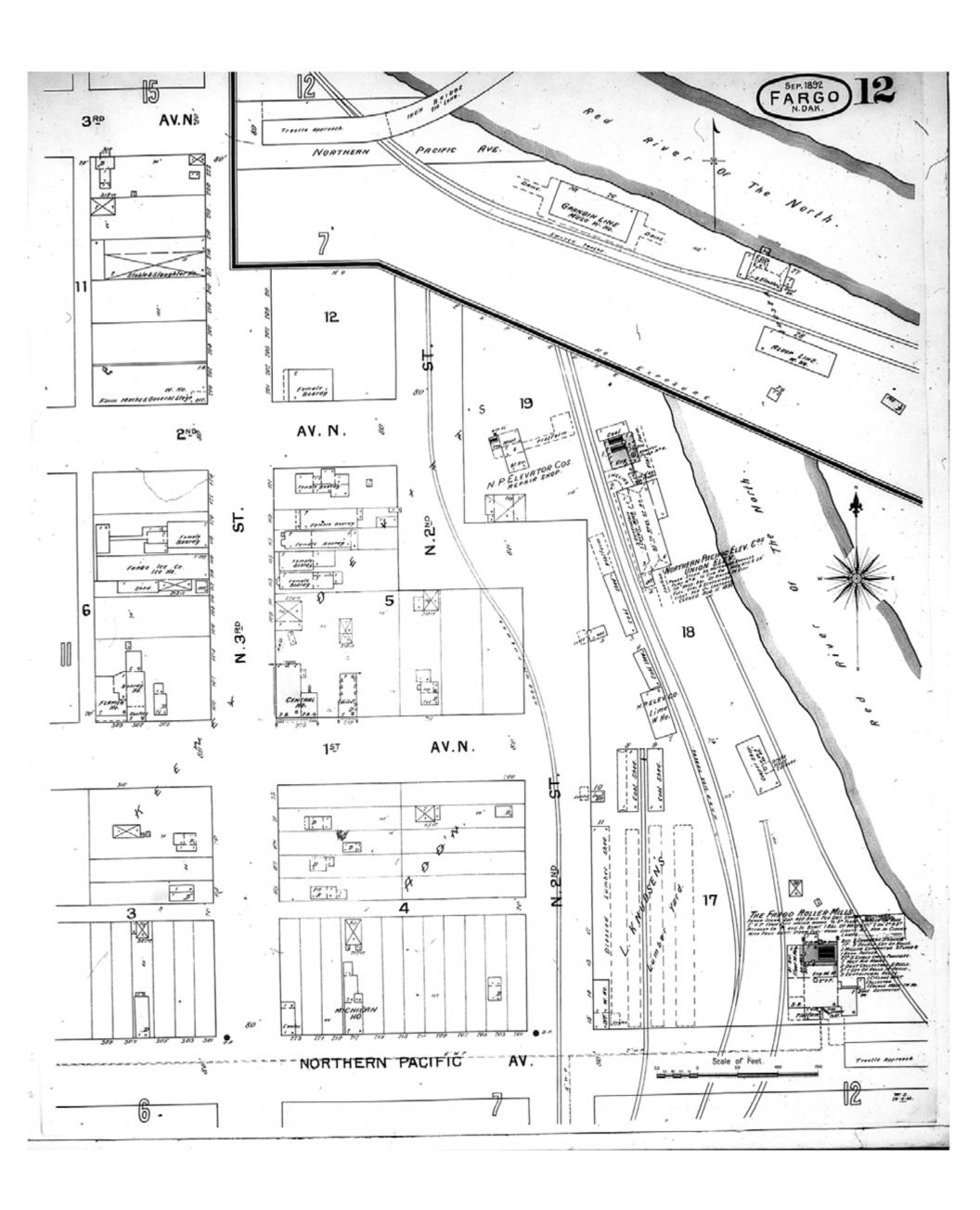
1892

Fargo, ND

Digital Images Created By

Historical Information Gatherers, Inc.

HIG Project No. 121561





Map Type: Fire Insurance

Publisher: Sanborn-Perris Map Co.

Map Date: September 1892

Revised Date:
Republished:
Sheet Number: 12

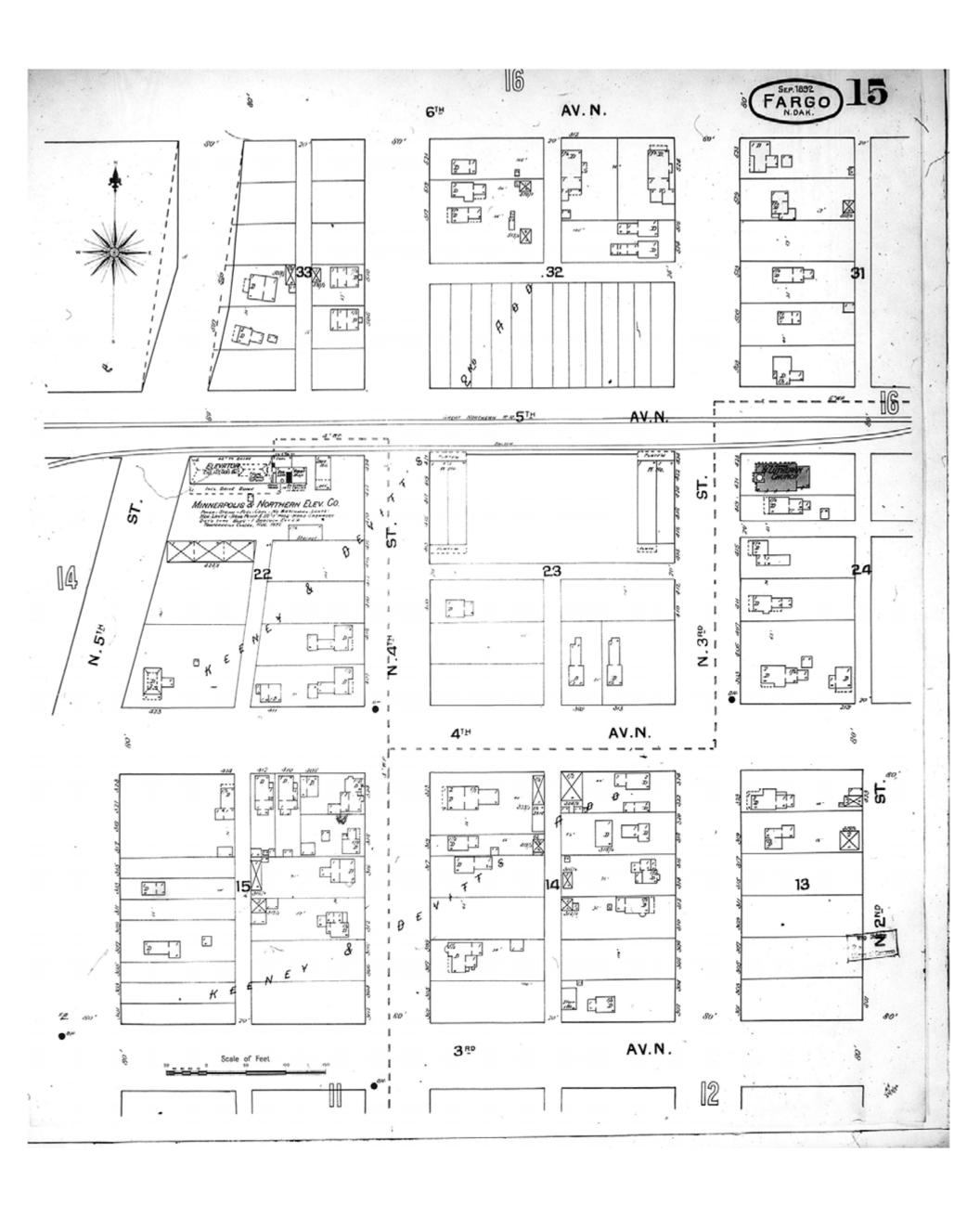
1892

Fargo, ND

Digital Images Created By

Historical Information Gatherers, Inc.

HIG Project No. 121561





Map Type: Fire Insurance

Publisher: Sanborn-Perris Map Co.

Map Date: September 1892

Revised Date:
Republished:
Sheet Number: 15

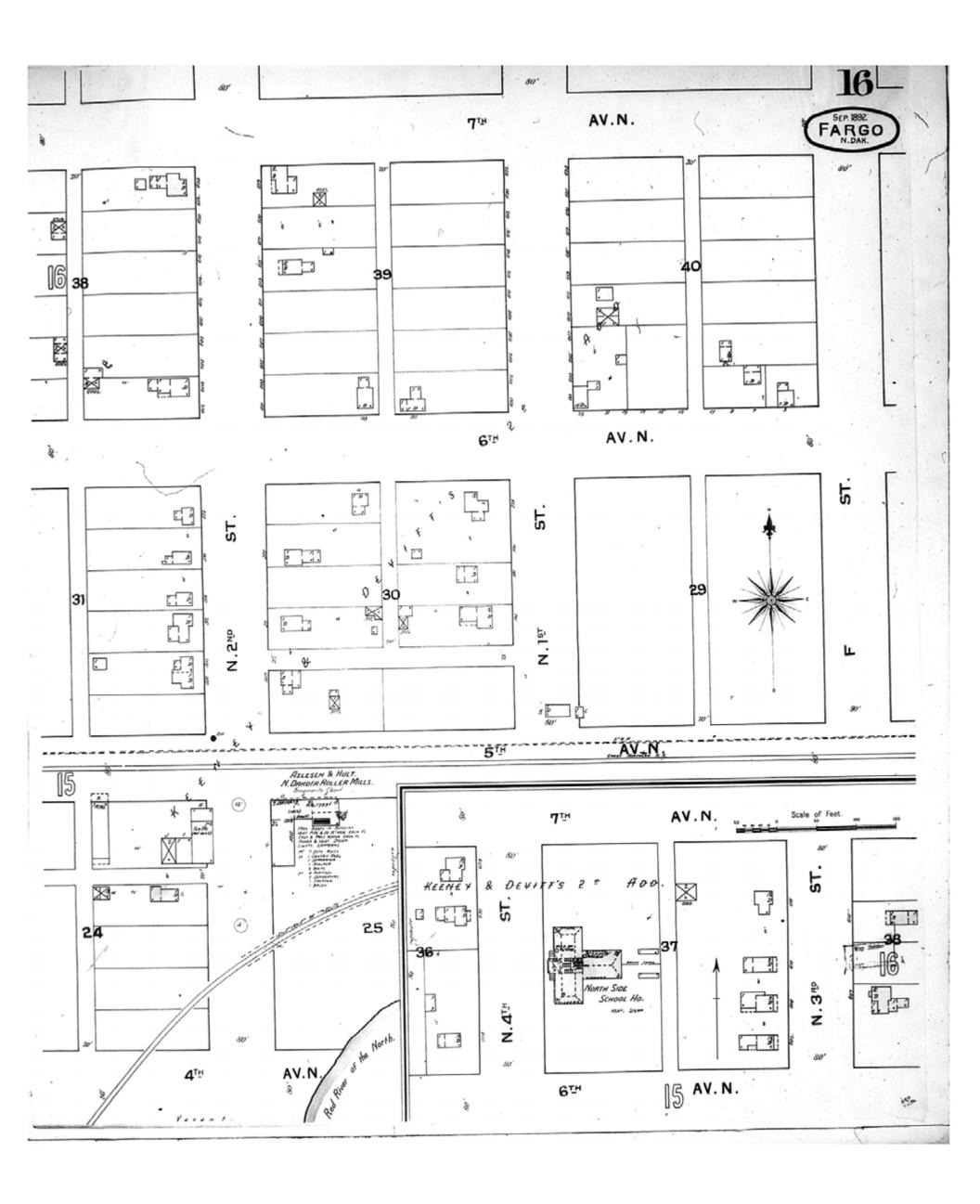
1892


Fargo, ND

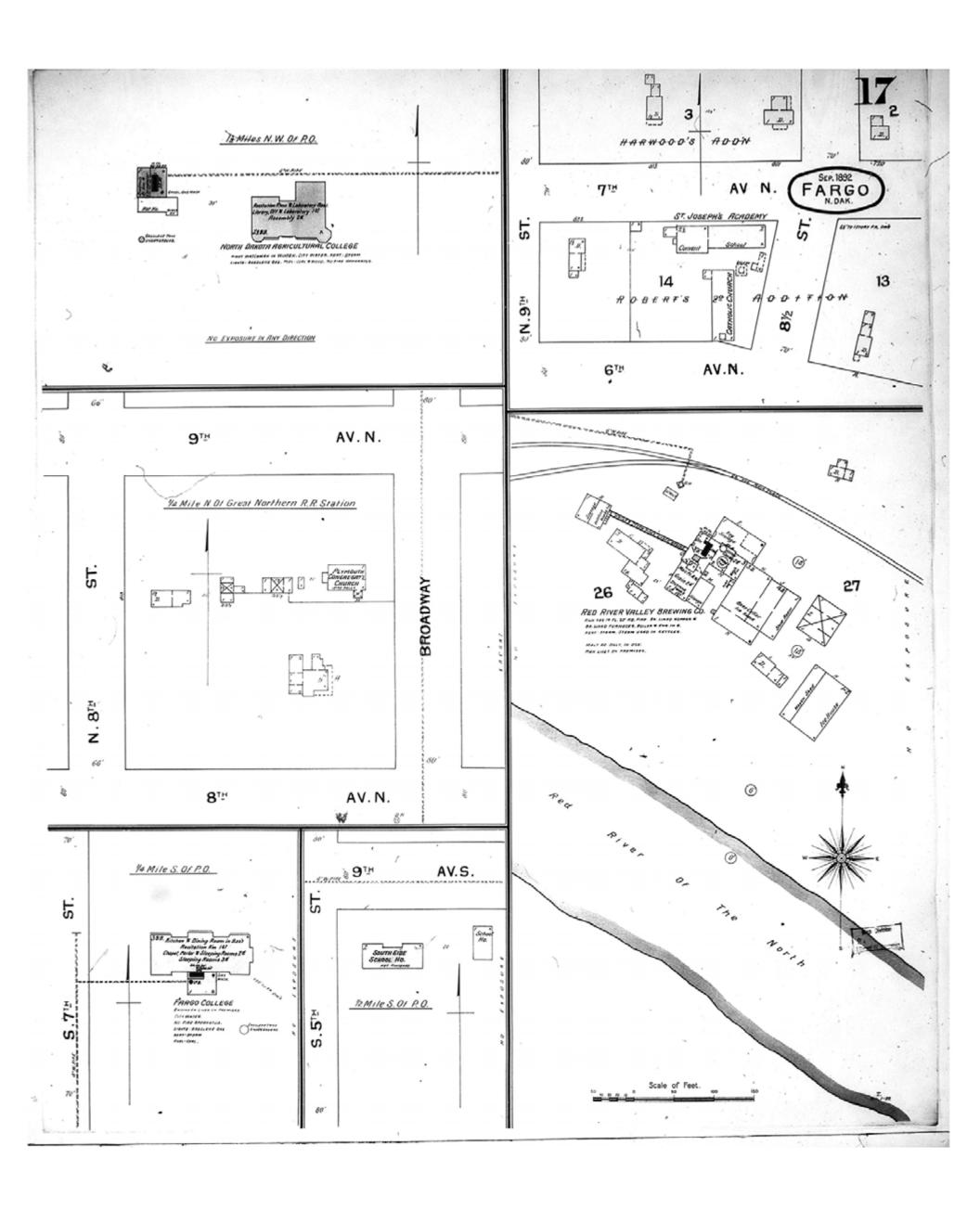
Digital Images Created By

Historical Information Gatherers, Inc.

HIG Project No. 121561









Map Type: Fire Insurance

Publisher: Sanborn-Perris Map Co.

Map Date: September 1892

Revised Date:
Republished:
Sheet Number: 17

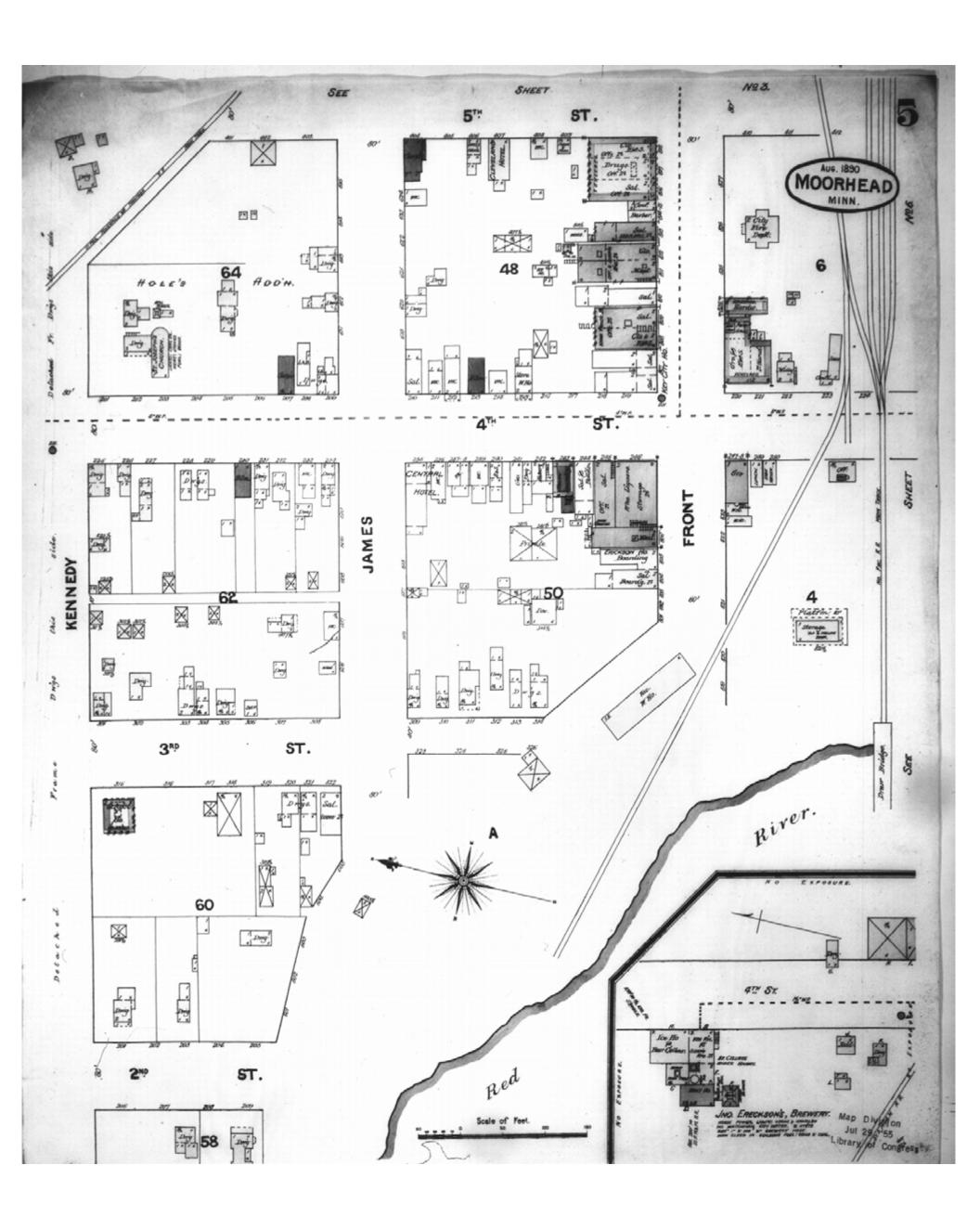
1892

Fargo, ND

Digital Images Created By

Historical Information Gatherers, Inc.

HIG Project No. 121561





Map Type: Fire Insurance

Publisher: Sanborn-Perris Map Co.

Map Date: August 1890

Revised Date:
Republished:
Sheet Number: 5

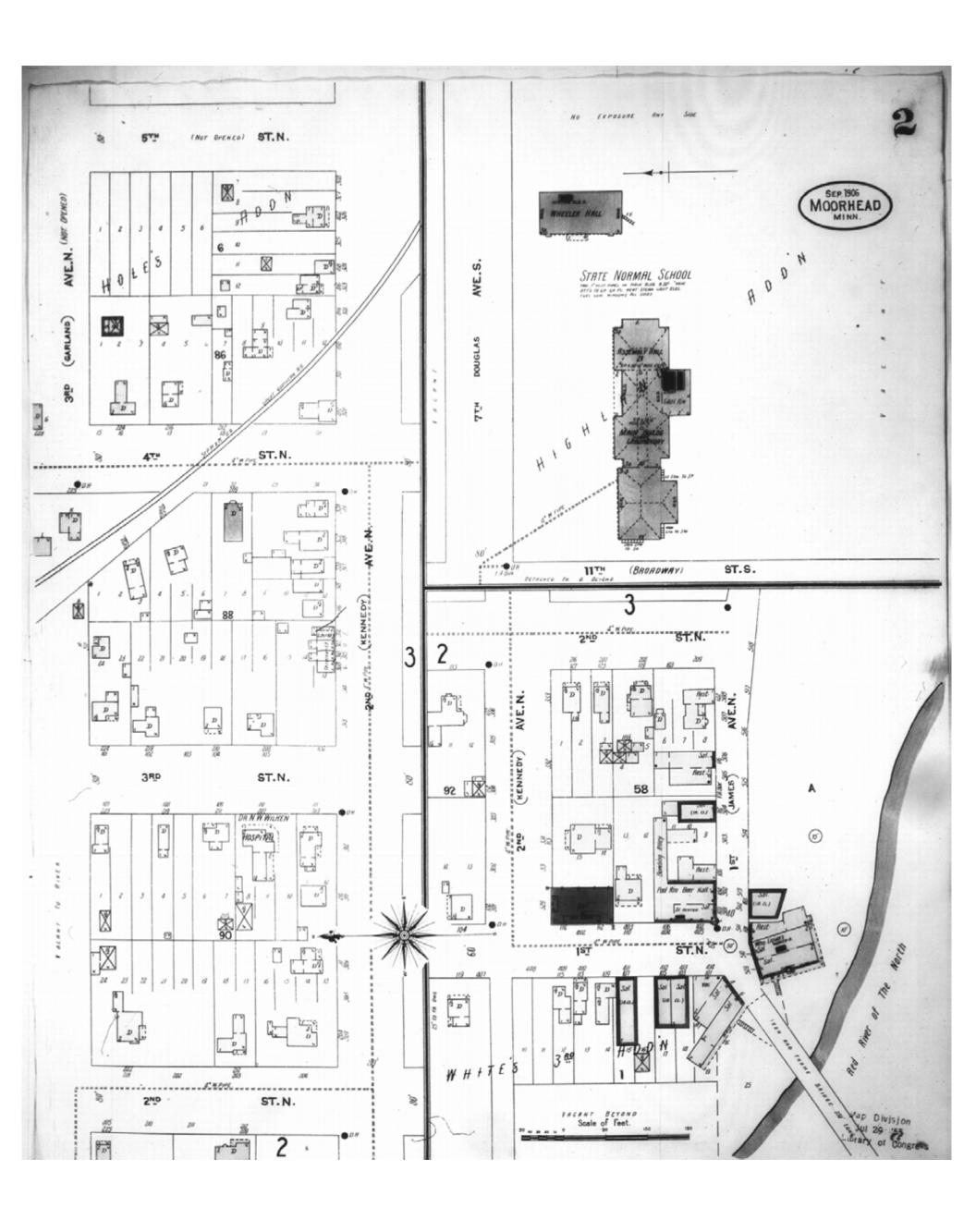
1890

Moorhead, MN

Digital Images Created By

Historical Information Gatherers, Inc.

HIG Project No. 121561





Map Type: Fire Insurance
Publisher: Sanborn Map Co.

Map Date: September 1906

Revised Date:
Republished:
Sheet Number: 2

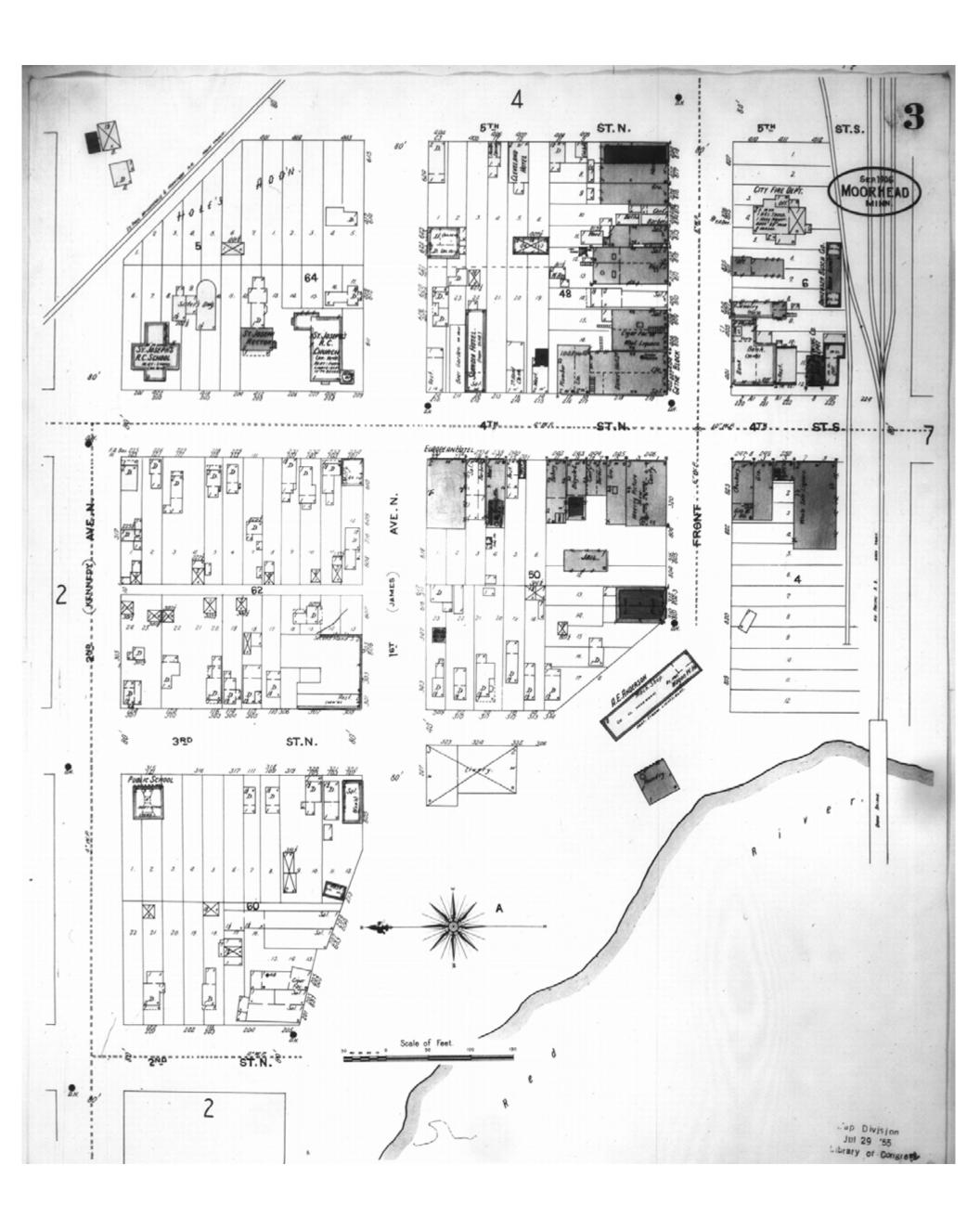
1906

Moorhead, MN

Digital Images Created By

Historical Information Gatherers, Inc.

HIG Project No. 121561





Map Type: Fire Insurance
Publisher: Sanborn Map Co.

Map Date: September 1906

Revised Date:
Republished:
Sheet Number: 3

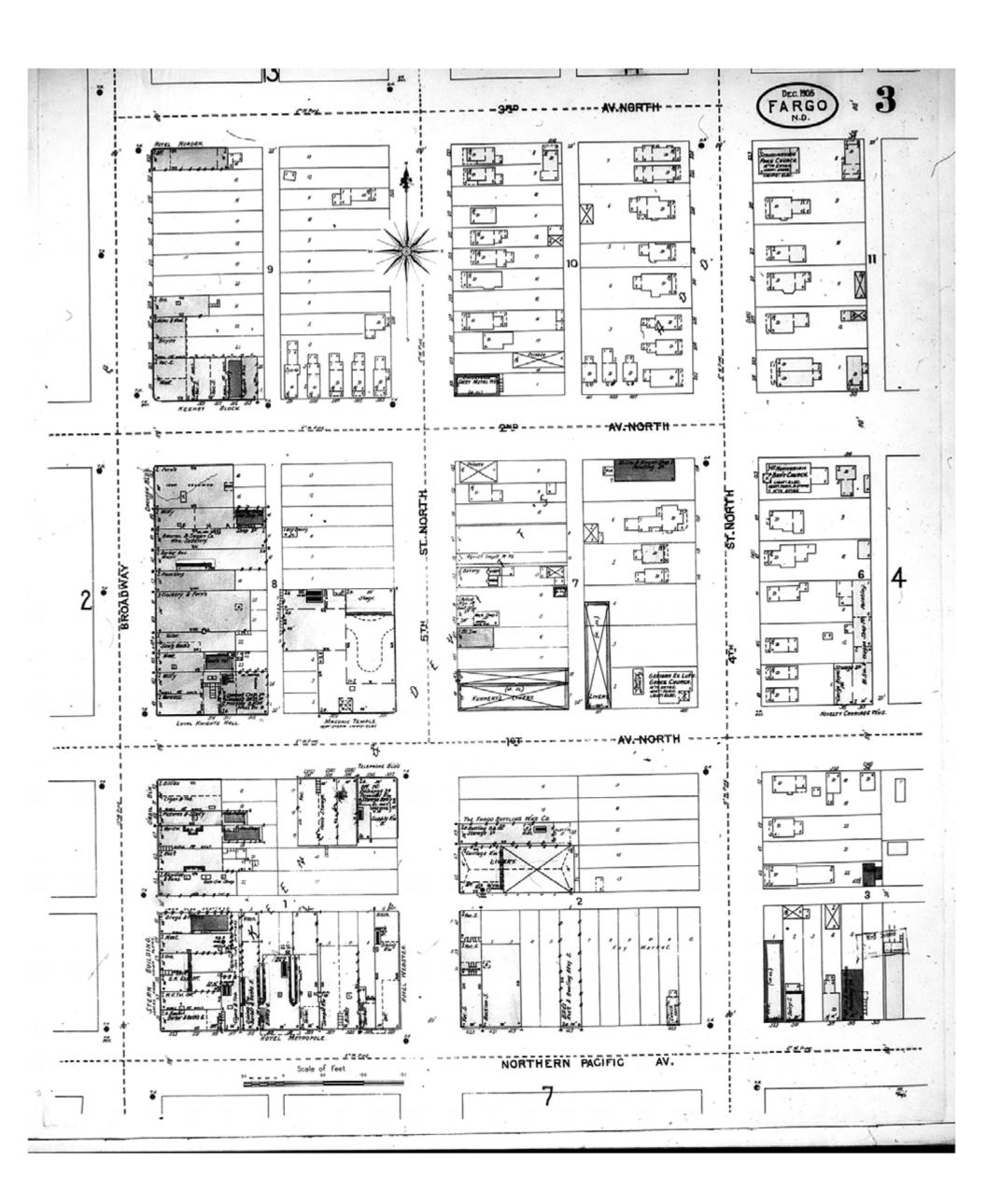
1906

Moorhead, MN

Digital Images Created By

Historical Information Gatherers, Inc.

HIG Project No. 121561





Map Type: Fire Insurance
Publisher: Sanborn Map Co.

Map Date: December 1905

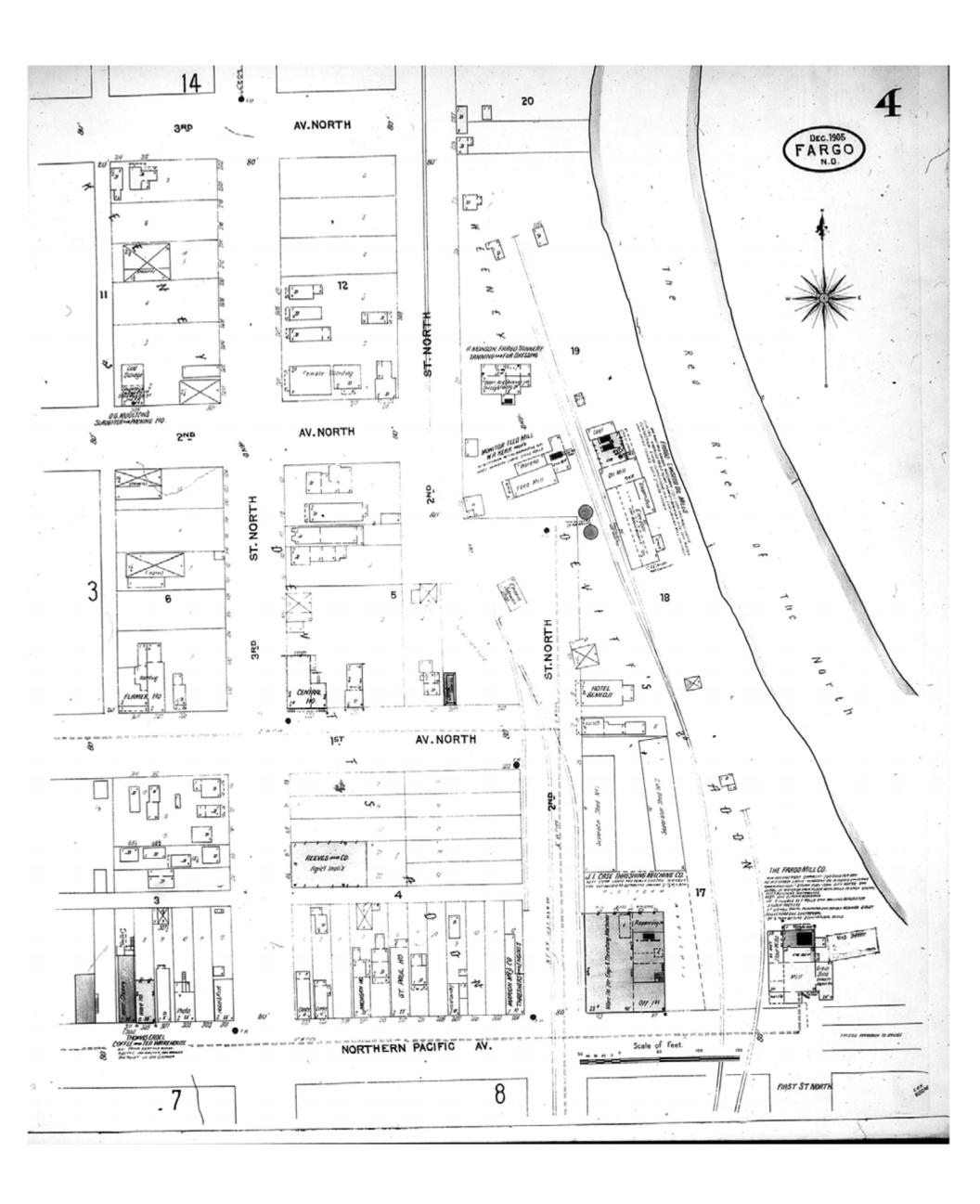
Revised Date:
Republished:
Sheet Number: 3

1905

Fargo, ND

Digital Images Created By Historical Information Gatherers, Inc.

HIG Project No. 121561





Map Type: Fire Insurance
Publisher: Sanborn Map Co.

Map Date: December 1905

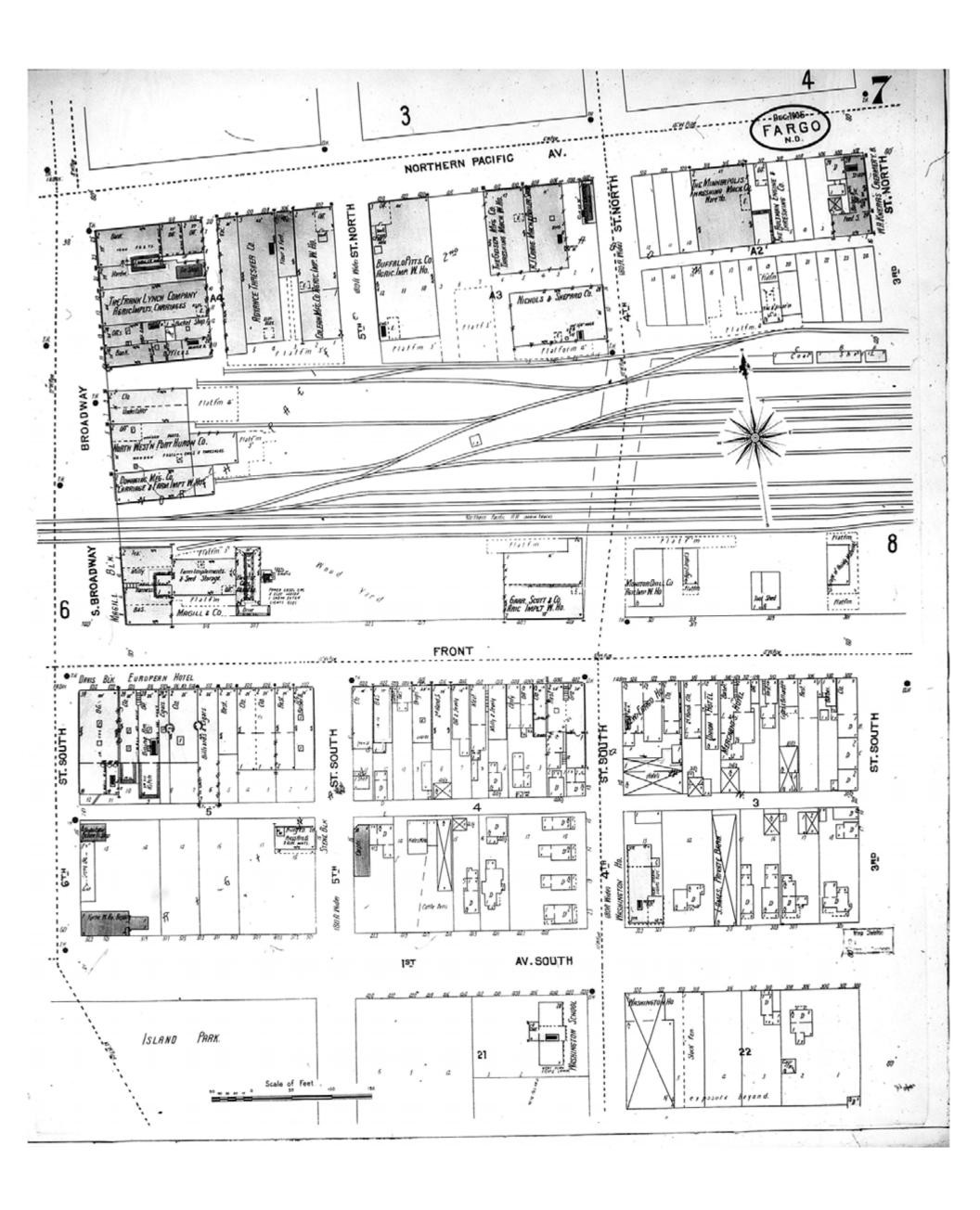
Revised Date:
Republished:
Sheet Number: 4

1905

Fargo, ND

Digital Images Created By Historical Information Gatherers, Inc.

HIG Project No. 121561





Map Type: Fire Insurance
Publisher: Sanborn Map Co.

Map Date: December 1905

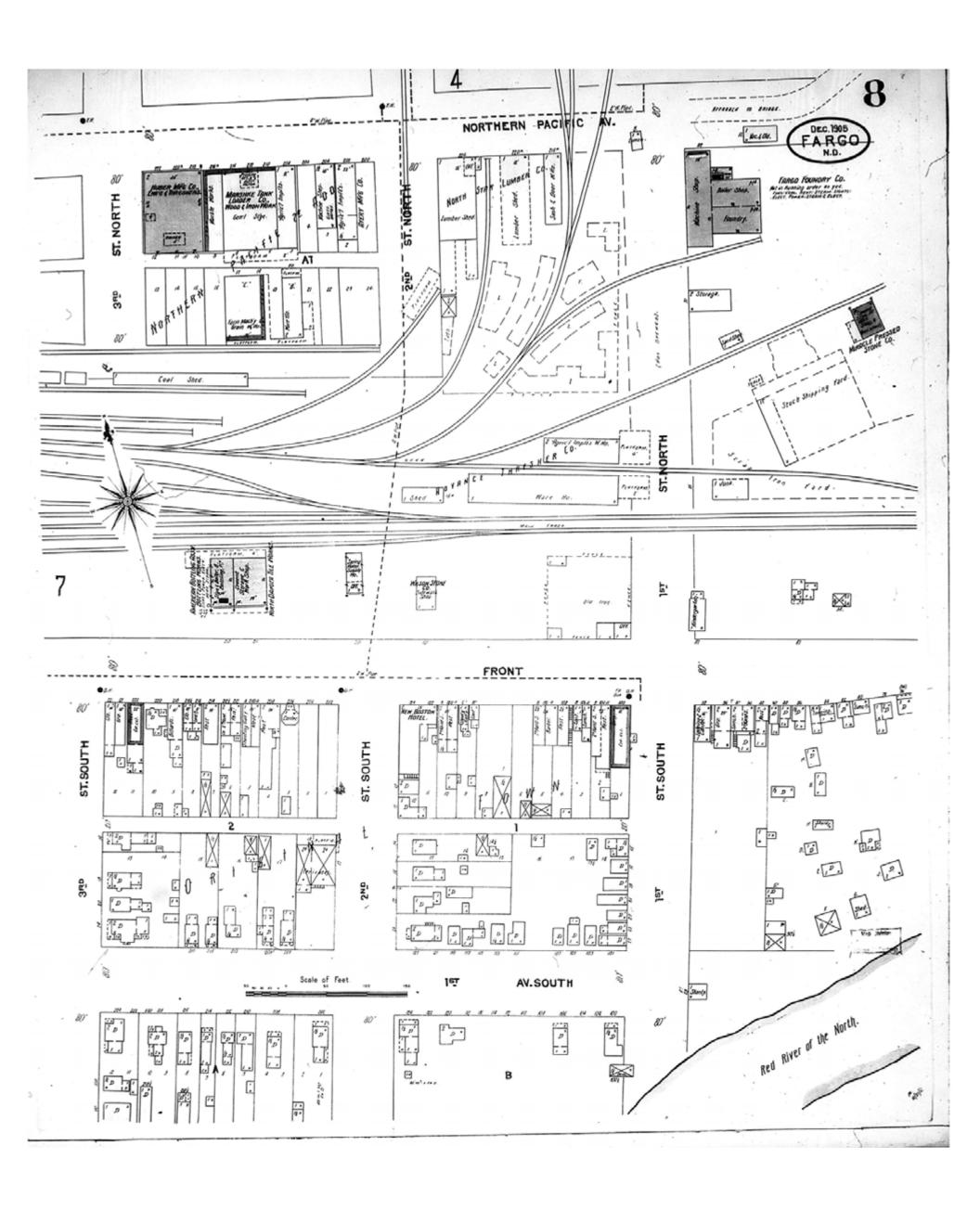
Revised Date:
Republished:
Sheet Number: 7

1905

Fargo, ND

Digital Images Created By Historical Information Gatherers, Inc.

HIG Project No. 121561





Map Type: Fire Insurance
Publisher: Sanborn Map Co.

Map Date: December 1905

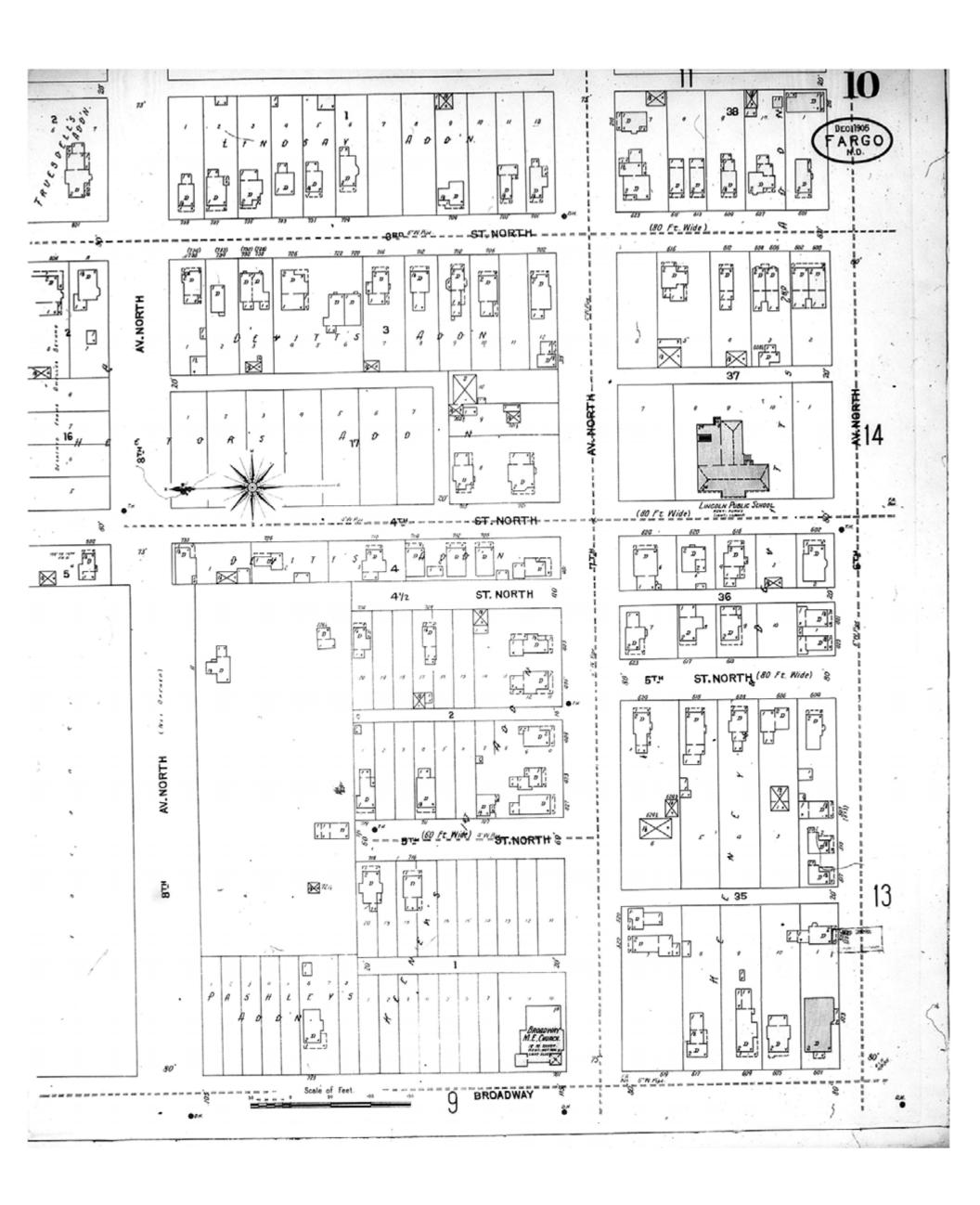
Revised Date:
Republished:
Sheet Number: 8

1905

Fargo, ND

Digital Images Created By Historical Information Gatherers, Inc.

HIG Project No. 121561





Map Type: Fire Insurance
Publisher: Sanborn Map Co.

Map Date: December 1905

Revised Date:
Republished:
Sheet Number: 10

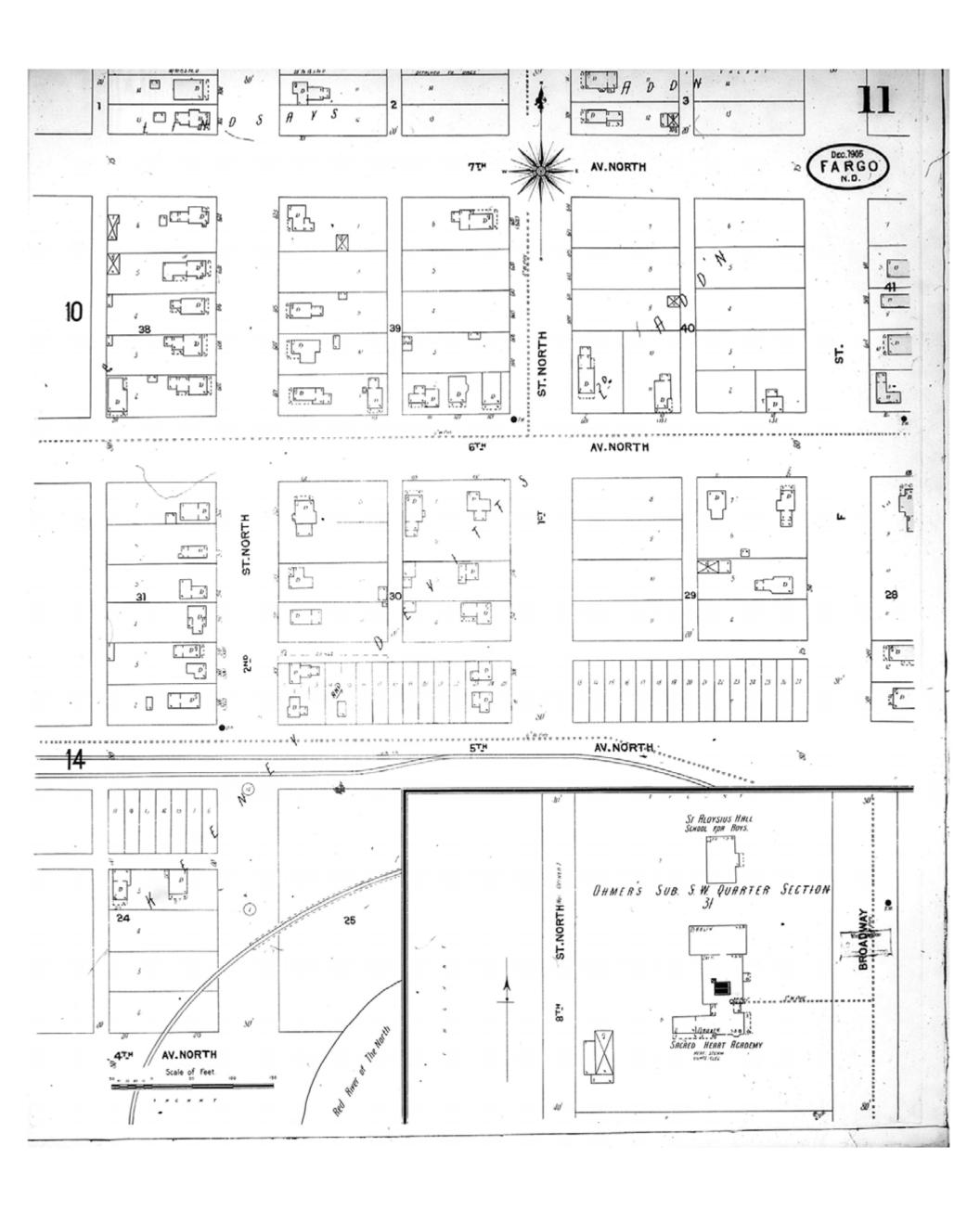
1905

Fargo, ND

Historical Information Gatherers, Inc.

HIG Project No. 121561

Digital Images Created By





Map Type: Fire Insurance
Publisher: Sanborn Map Co.

Map Date: December 1905

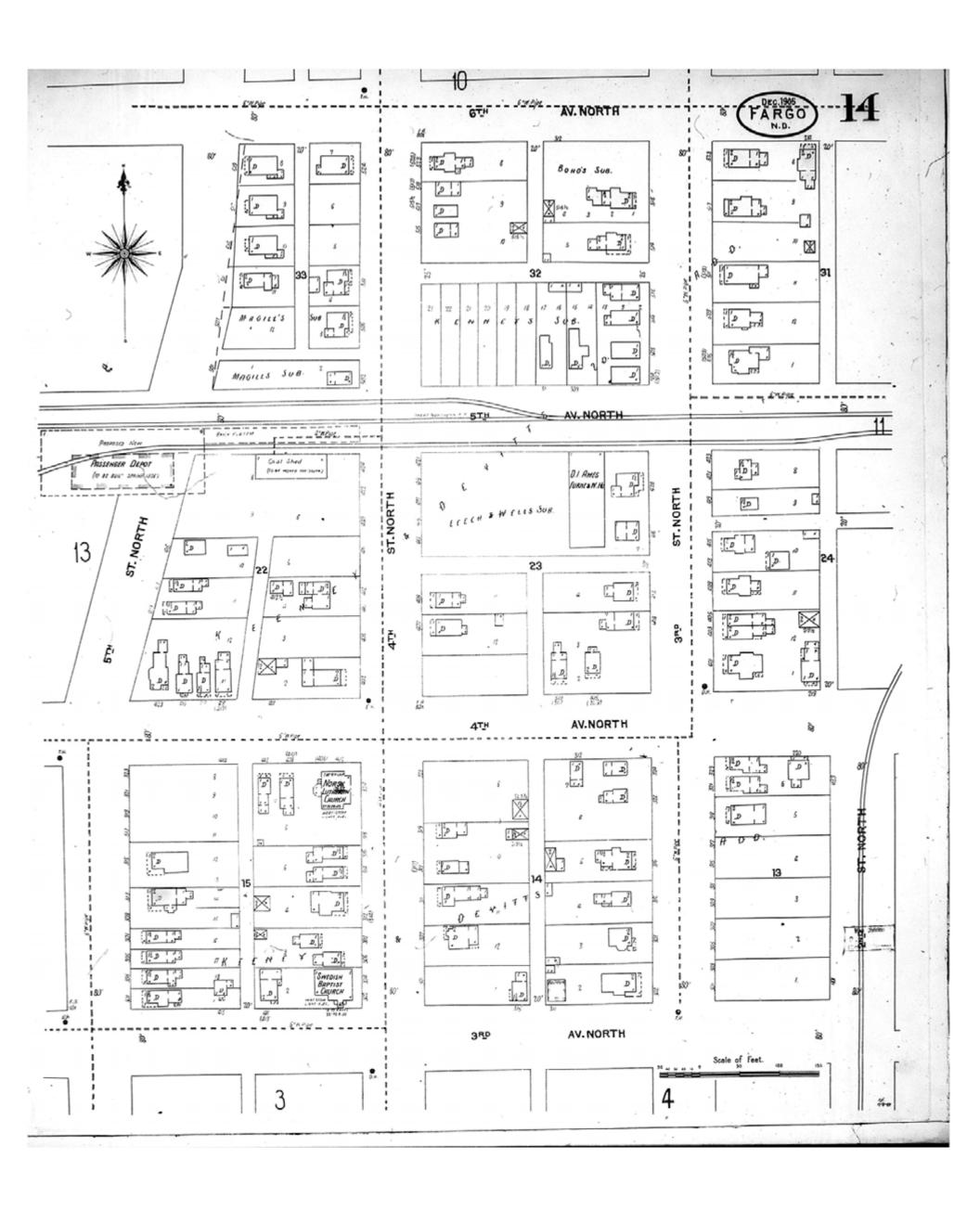
Revised Date:
Republished:
Sheet Number: 11

1905

Fargo, ND

Digital Images Created By Historical Information Gatherers, Inc.

HIG Project No. 121561





Map Type: Fire Insurance
Publisher: Sanborn Map Co.

Map Date: December 1905

Revised Date:
Republished:
Sheet Number: 14

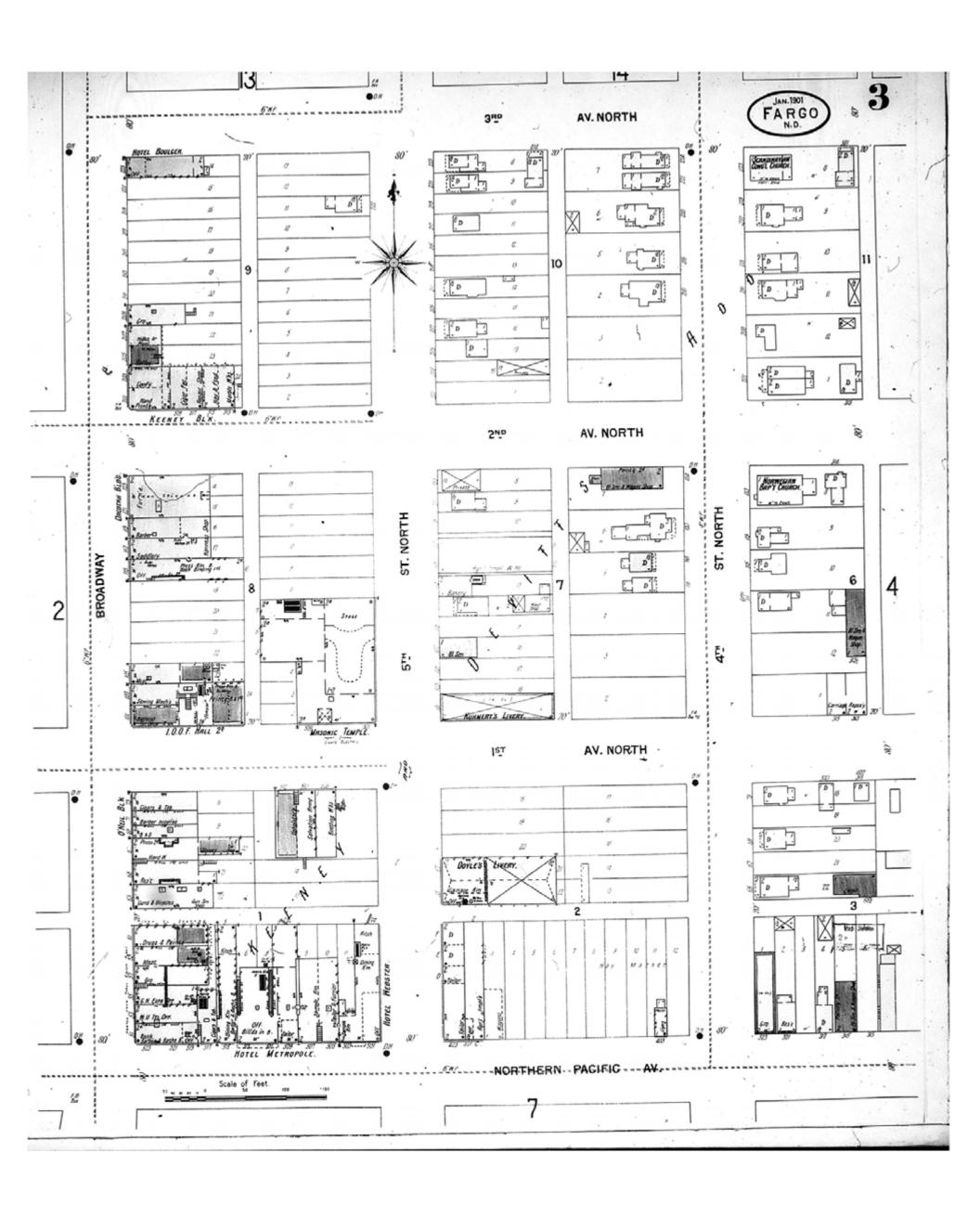
1905

Fargo, ND

Digital Images Created By

Historical Information Gatherers, Inc.

HIG Project No. 121561





Map Type: Fire Insurance

Publisher: Sanborn-Perris Map Co.

Map Date: January 1901

Revised Date:
Republished:
Sheet Number: 3

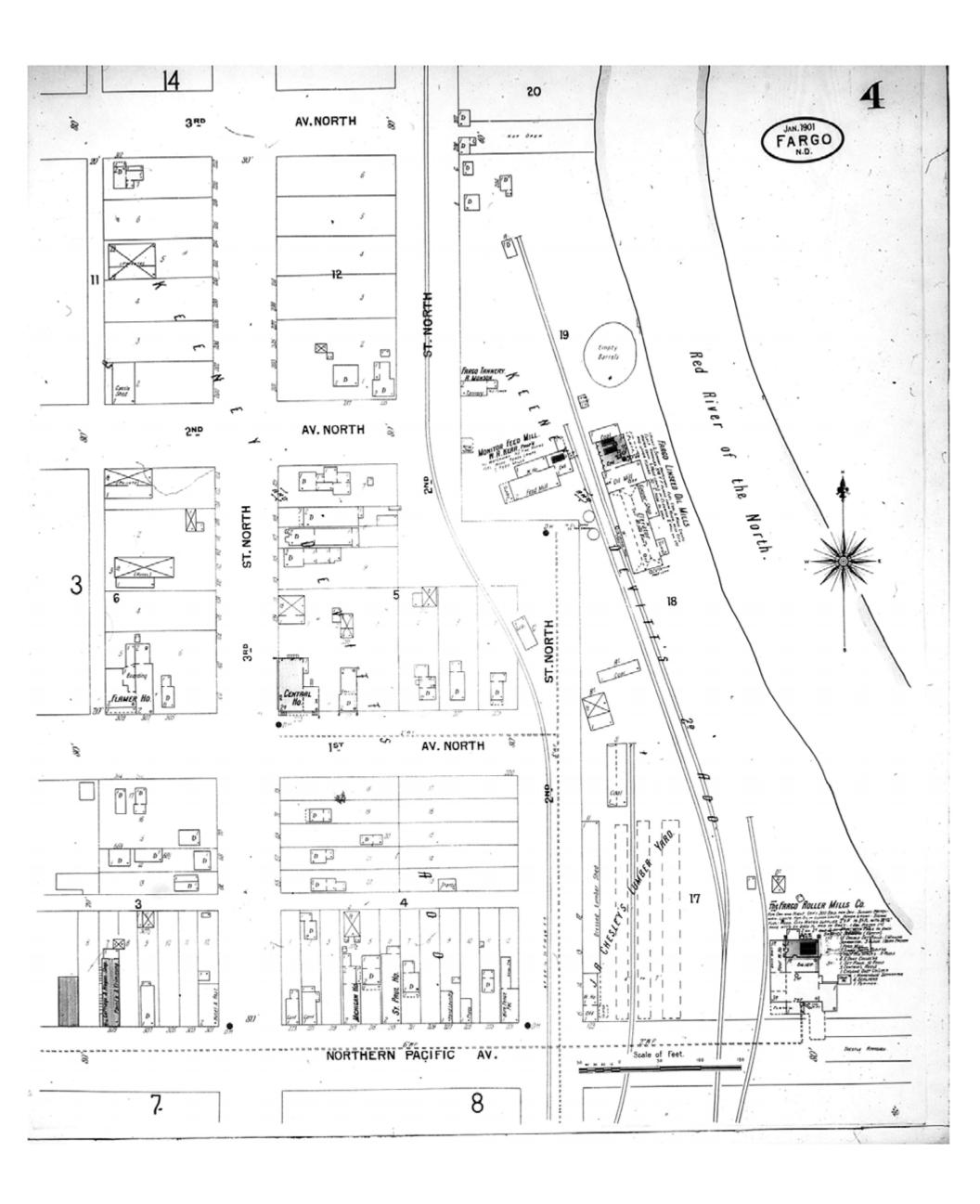
1901

Fargo, ND

Digital Images Created By

HIG Project No. 121561

©2012 Historical Information Gatherers, Inc.





Map Type: Fire Insurance

Publisher: Sanborn-Perris Map Co.

Map Date: January 1901

Revised Date:
Republished:
Sheet Number: 4

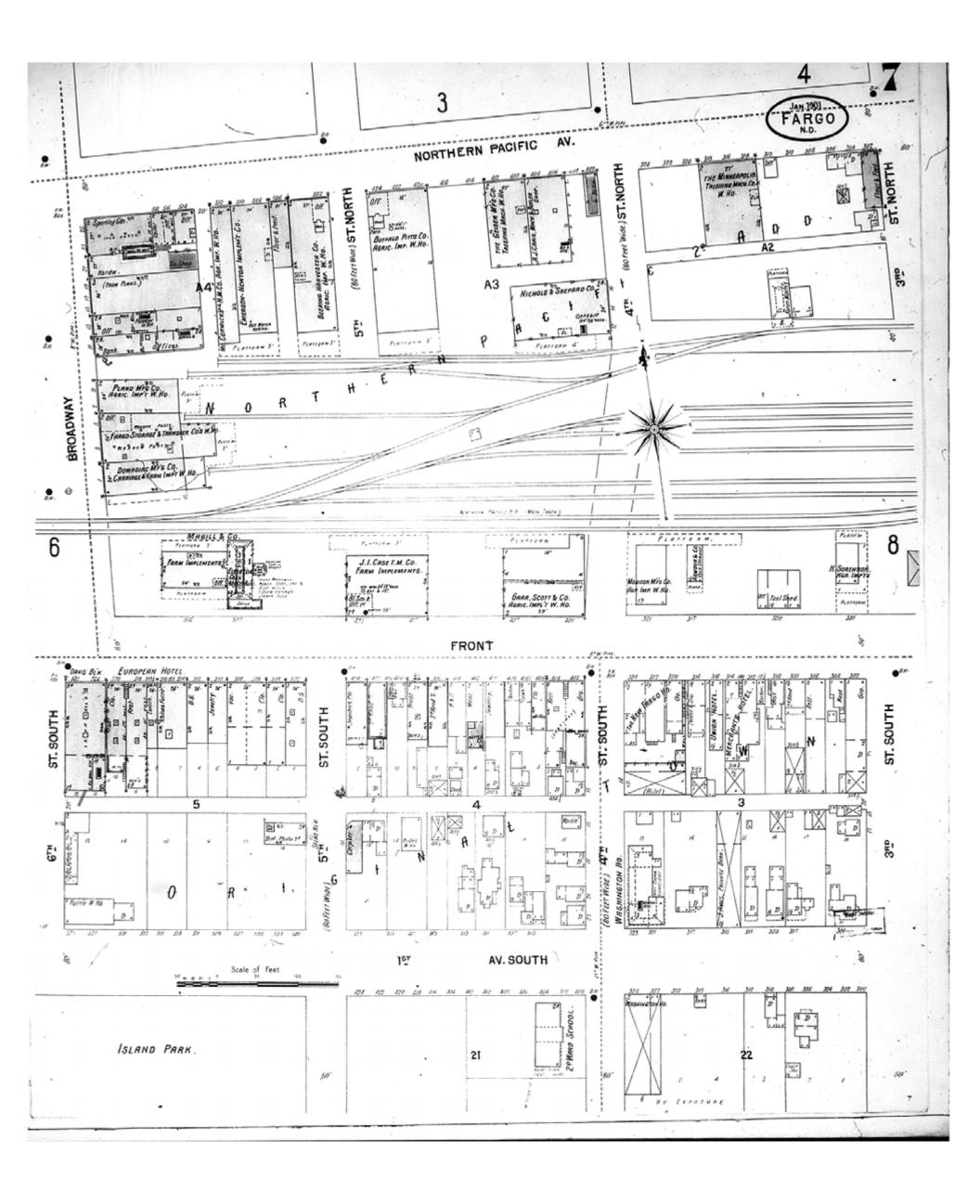
1901

Fargo, ND

Digital Images Created By

HIG Project No. 121561

©2012 Historical Information Gatherers, Inc.





Map Type: Fire Insurance

Publisher: Sanborn-Perris Map Co.

Map Date: January 1901

Revised Date:
Republished:
Sheet Number: 7

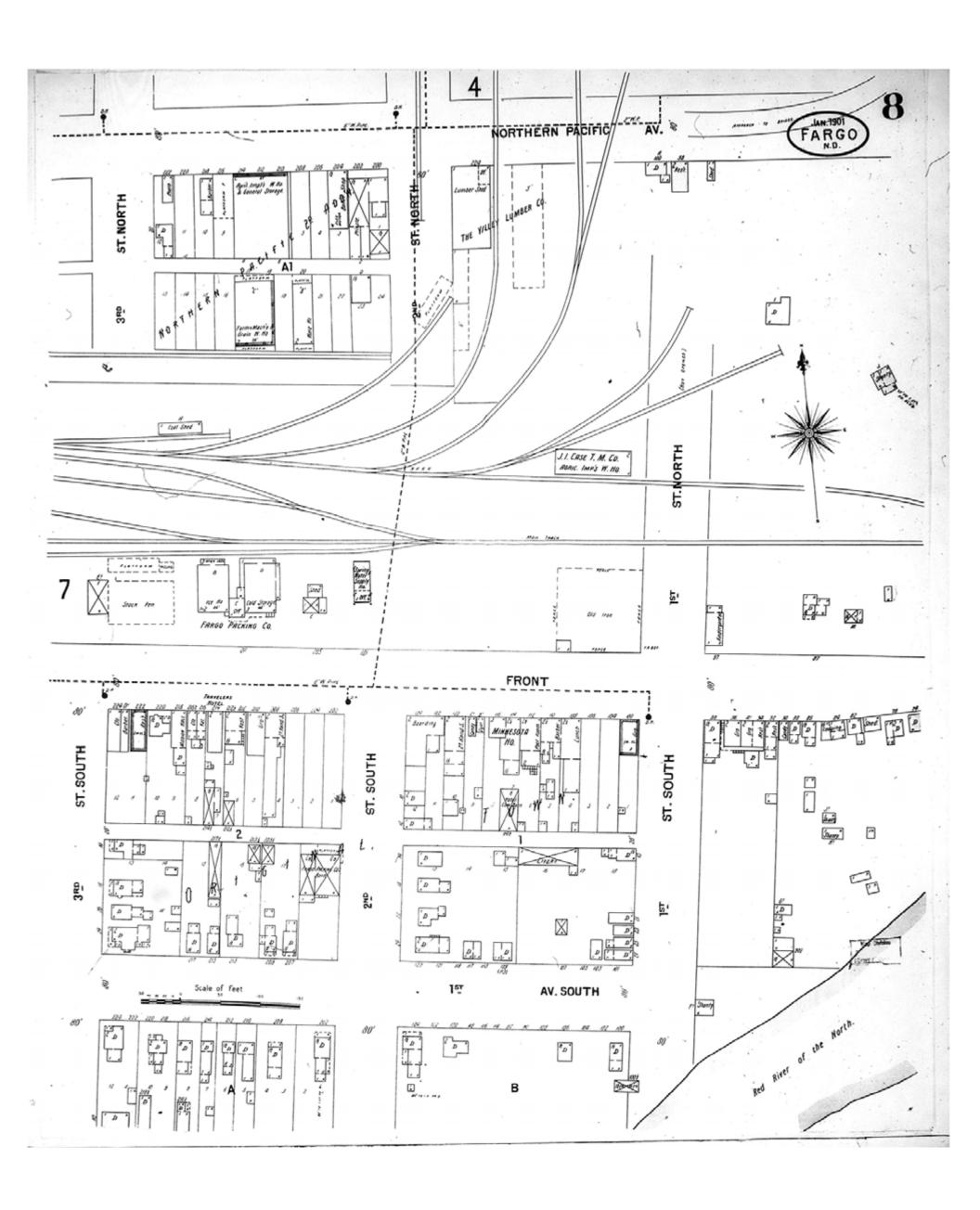
1901

Fargo, ND

Digital Images Created By

Historical Information Gatherers, Inc.

HIG Project No. 121561





Map Type: Fire Insurance

Publisher: Sanborn-Perris Map Co.

Map Date: January 1901

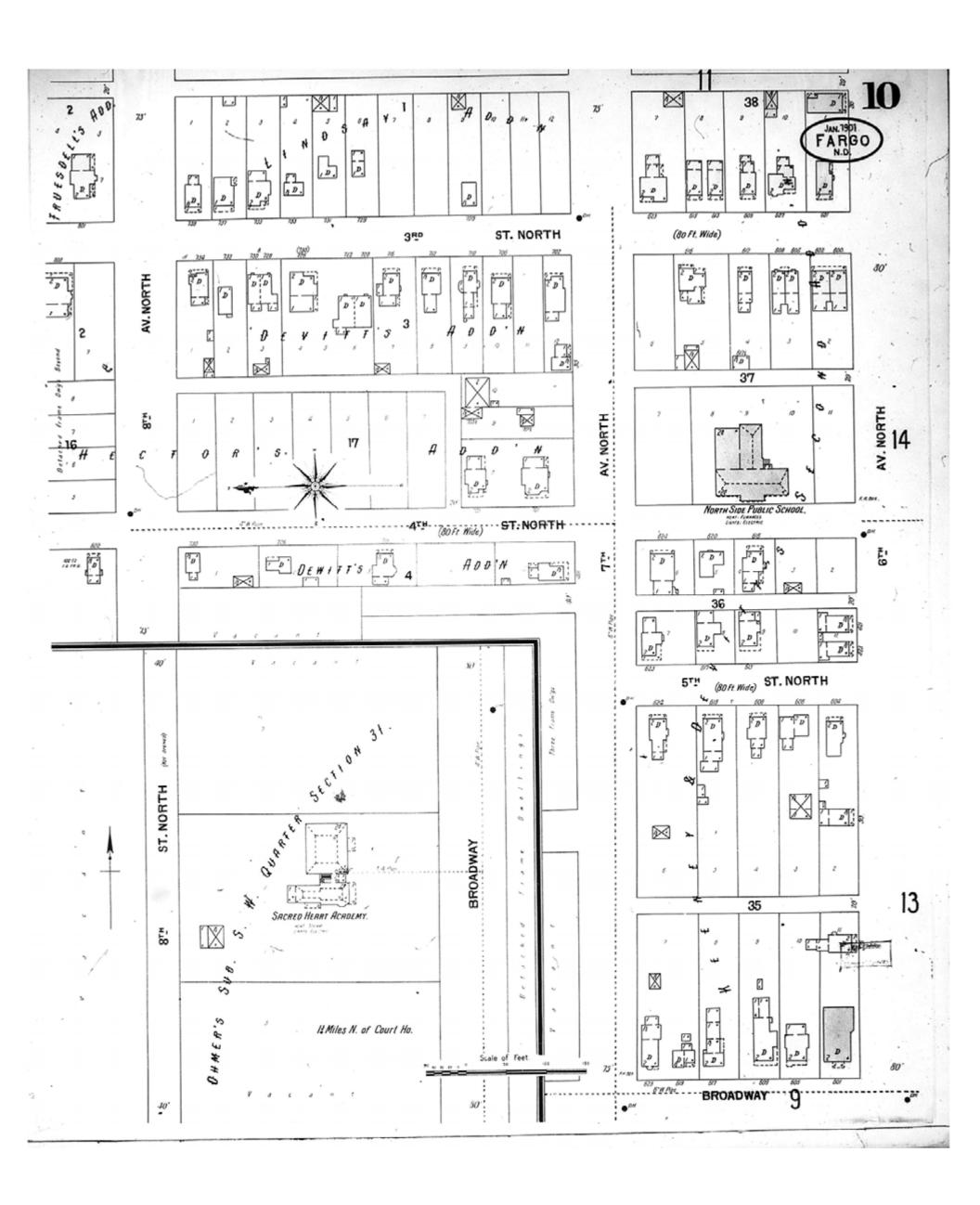
Revised Date:
Republished:
Sheet Number: 8

1901

Fargo, ND

Digital Images Created By Historical Information Gatherers, Inc.

HIG Project No. 121561





Map Type: Fire Insurance

Publisher: Sanborn-Perris Map Co.

Map Date: January 1901

Revised Date:
Republished:
Sheet Number: 10

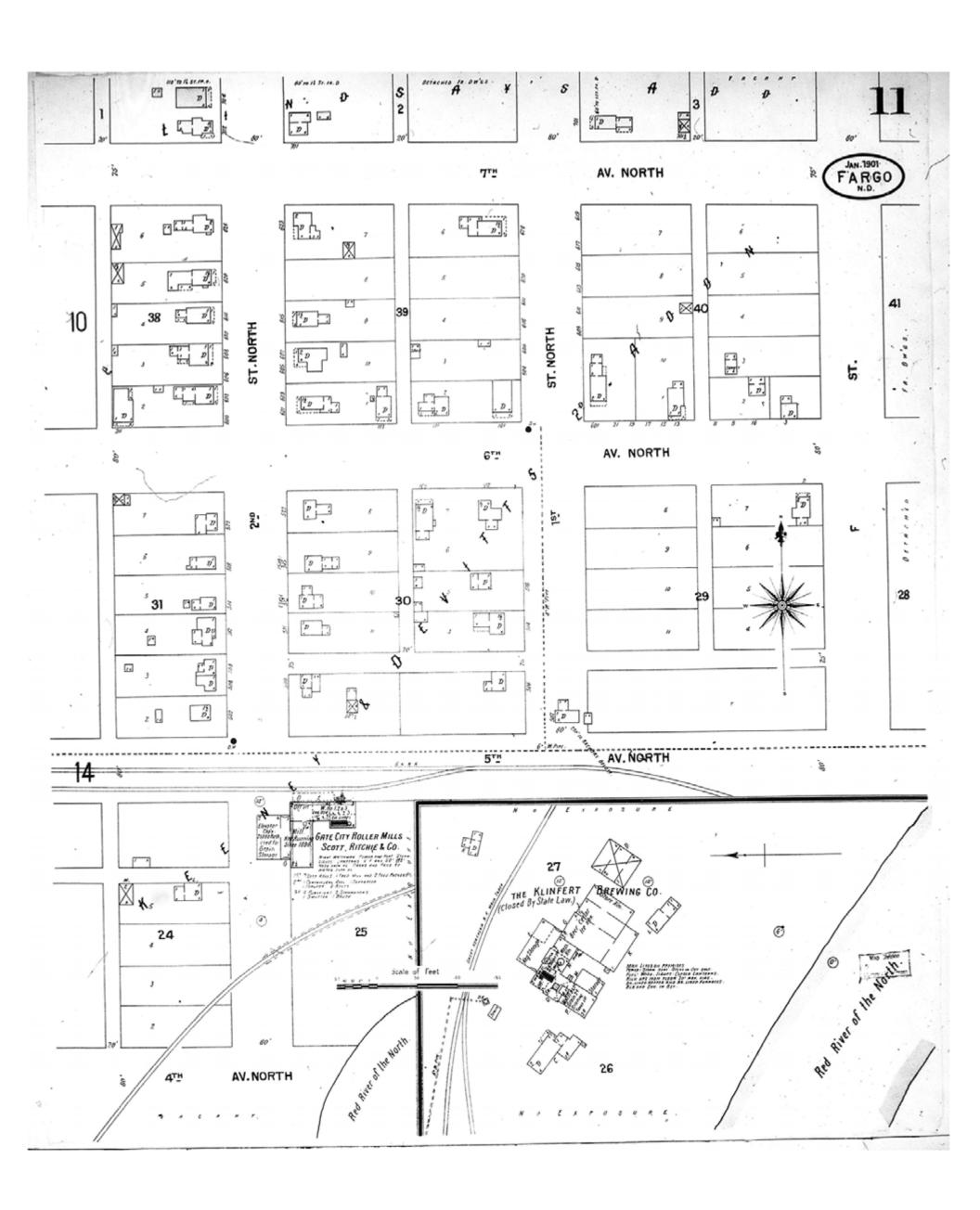
1901

Fargo, ND

Digital Images Created By

Historical Information Gatherers, Inc.

HIG Project No. 121561





Map Type: Fire Insurance

Publisher: Sanborn-Perris Map Co.

Map Date: January 1901

Revised Date:
Republished:
Sheet Number: 11

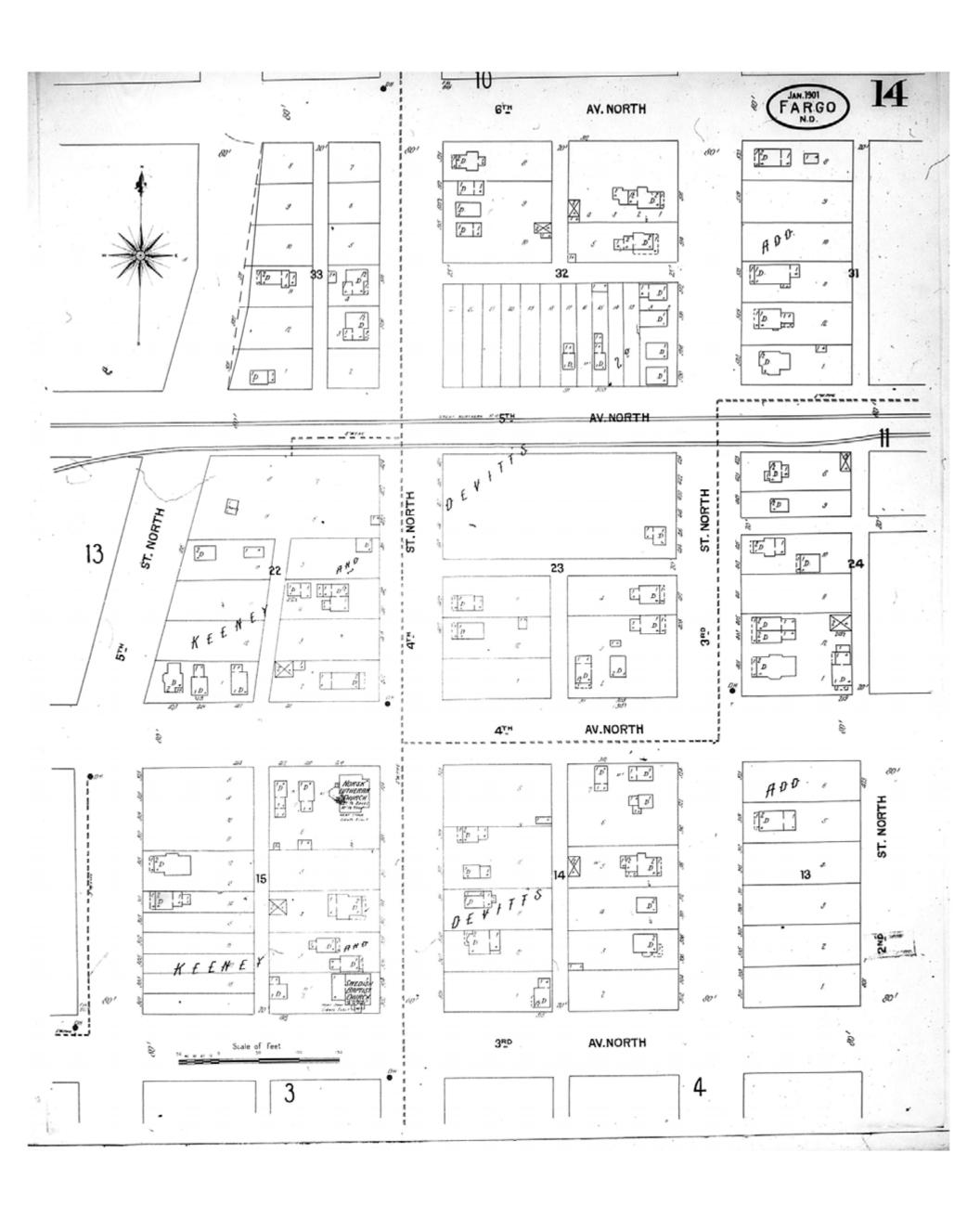
1901

Fargo, ND

Digital Images Created By

Historical Information Gatherers, Inc.

HIG Project No. 121561





Map Type: Fire Insurance

Publisher: Sanborn-Perris Map Co.

Map Date: January 1901

Revised Date:
Republished:
Sheet Number: 14

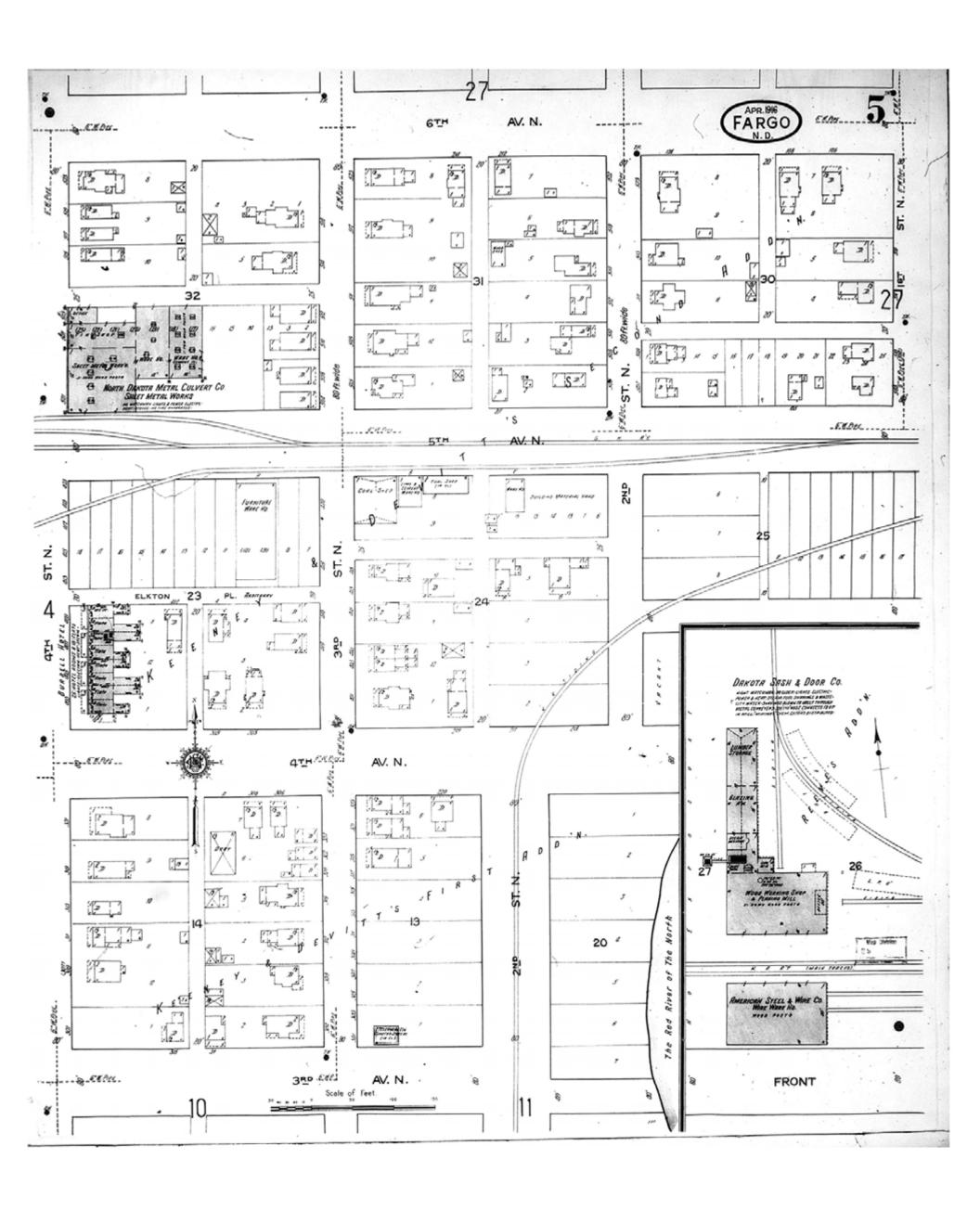
1901

Fargo, ND

Digital Images Created By

Historical Information Gatherers, Inc.

HIG Project No. 121561





Map Type: Fire Insurance
Publisher: Sanborn Map Co.

Map Date: April 1916

Revised Date:
Republished:
Sheet Number: 5

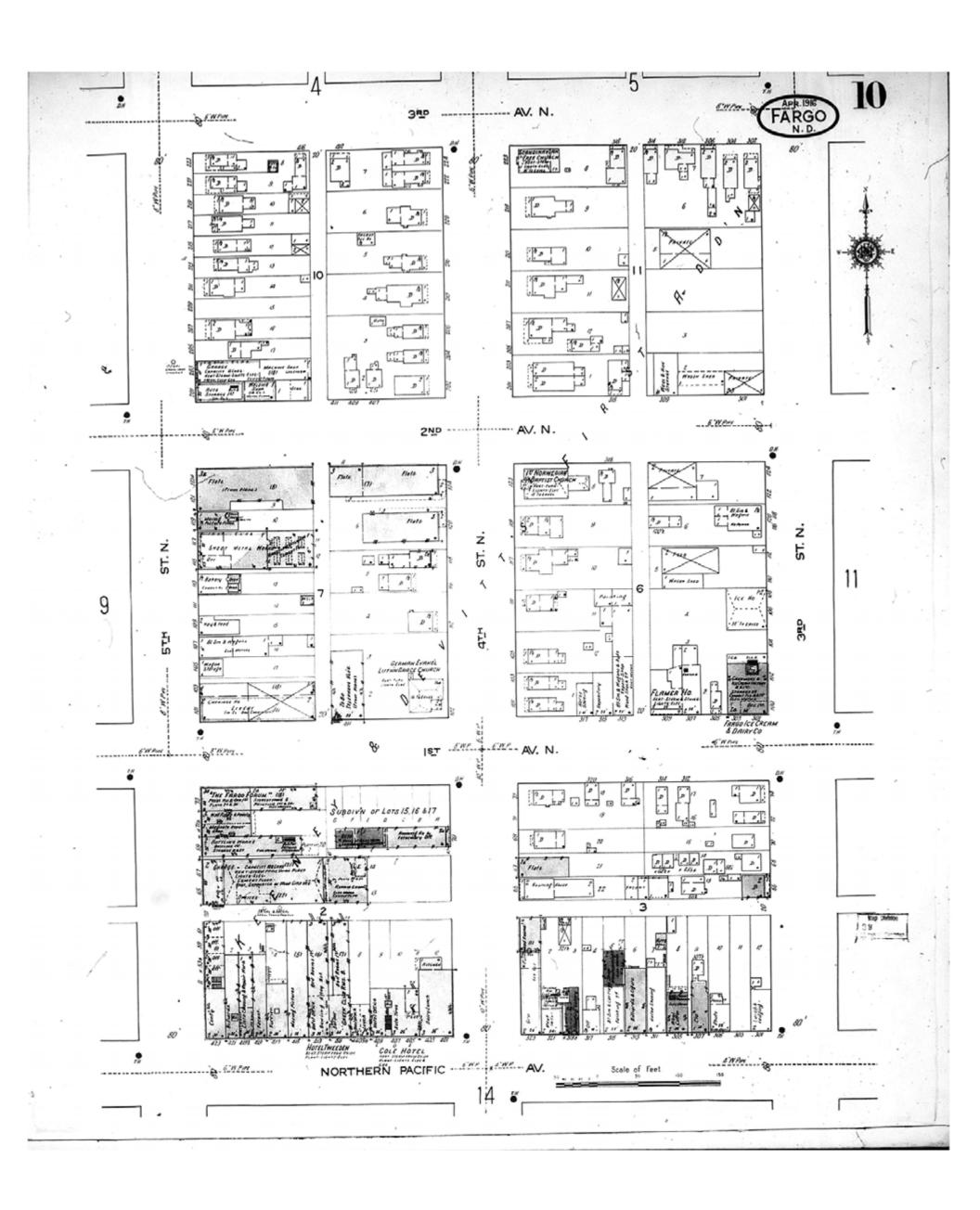
1916

Fargo, ND

Digital Images Created By

Historical Information Gatherers, Inc.

HIG Project No. 121561





Map Type: Fire Insurance
Publisher: Sanborn Map Co.

Map Date: April 1916

Revised Date:
Republished:
Sheet Number: 10

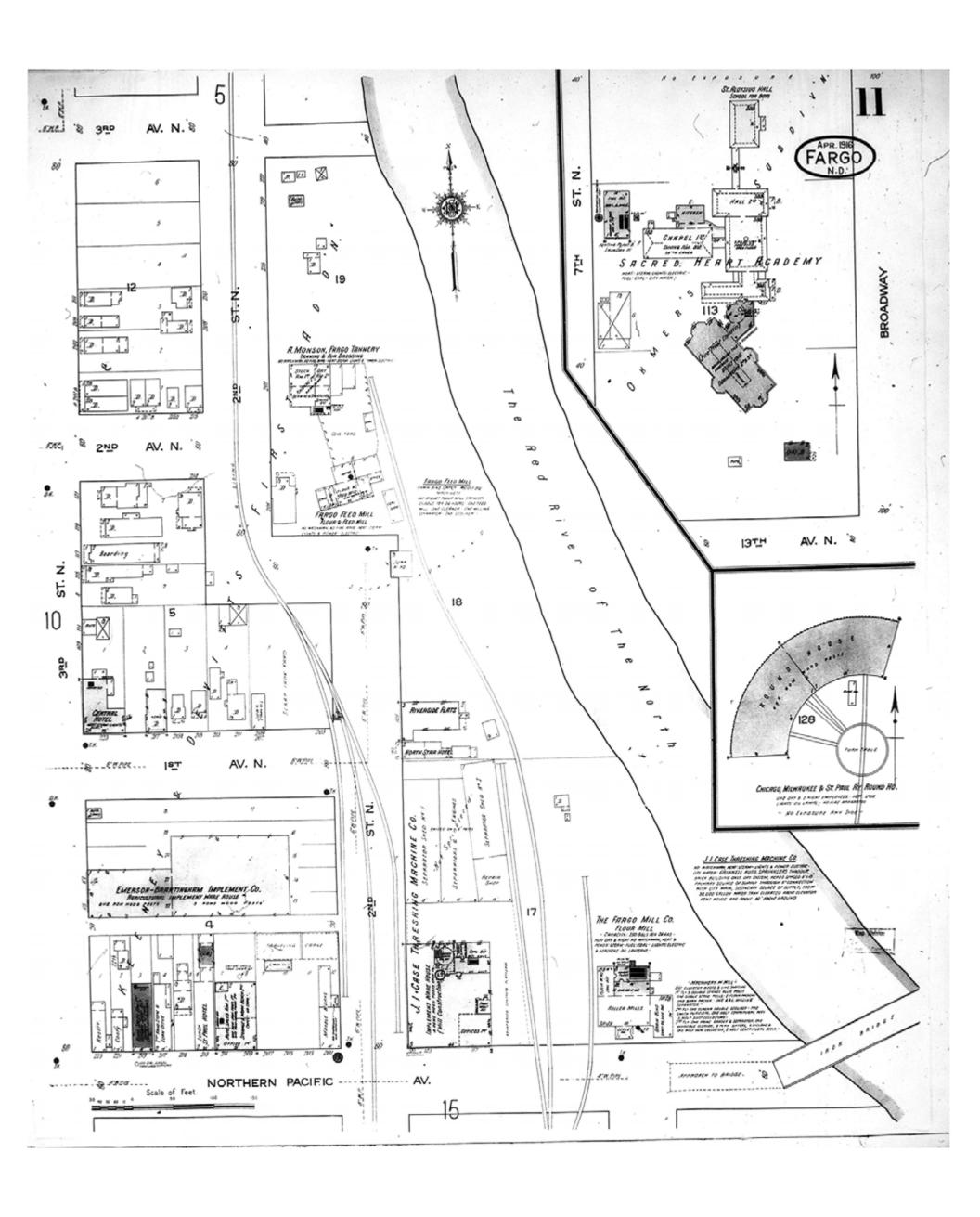
1916

Fargo, ND

Digital Images Created By

Historical Information Gatherers, Inc.

HIG Project No. 121561





Map Type: Fire Insurance
Publisher: Sanborn Map Co.

Map Date: April 1916

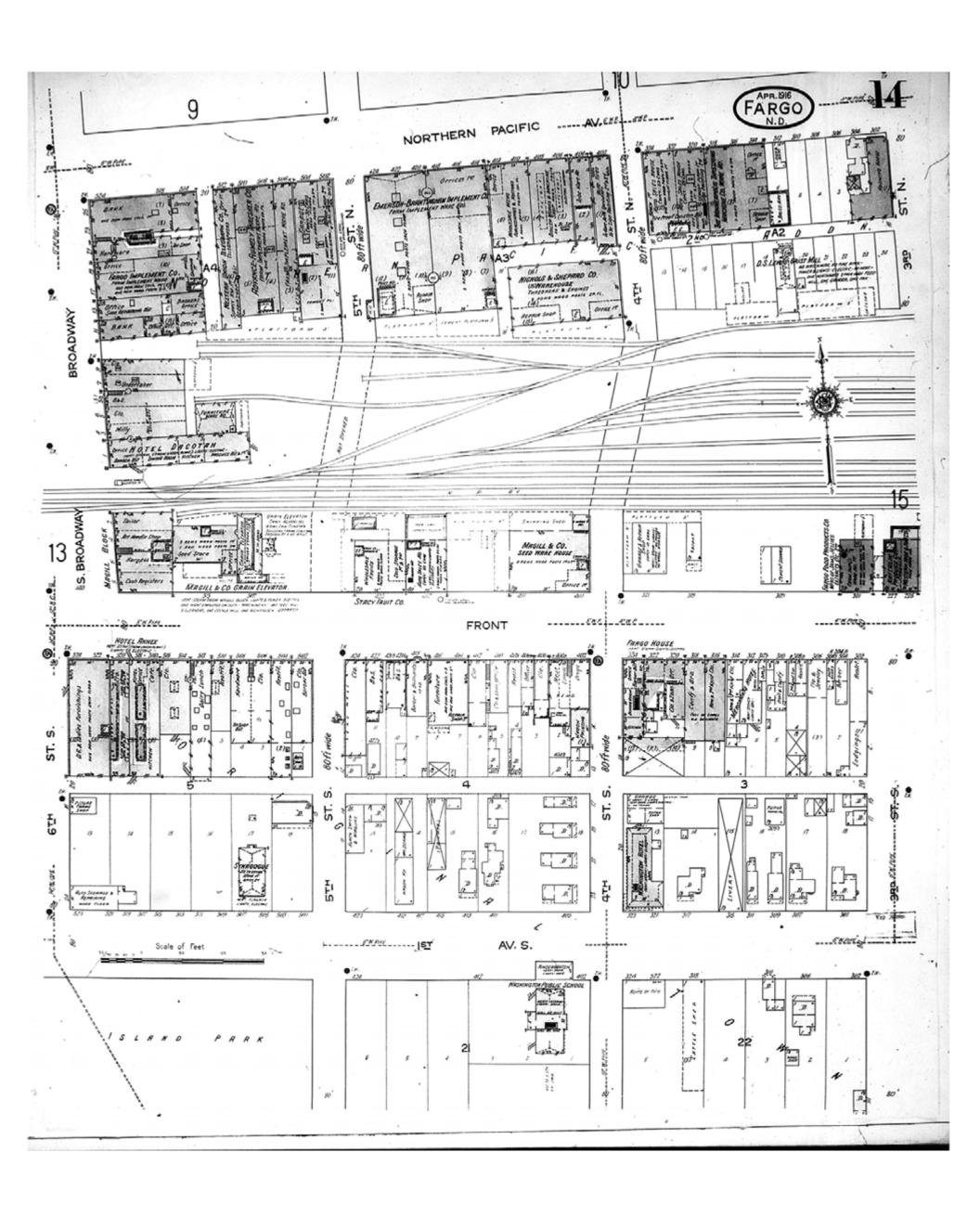
Revised Date:
Republished:
Sheet Number: 11

1916

Fargo, ND

Digital Images Created By Historical Information Gatherers, Inc.

HIG Project No. 121561





Map Type: Fire Insurance
Publisher: Sanborn Map Co.

Map Date: April 1916

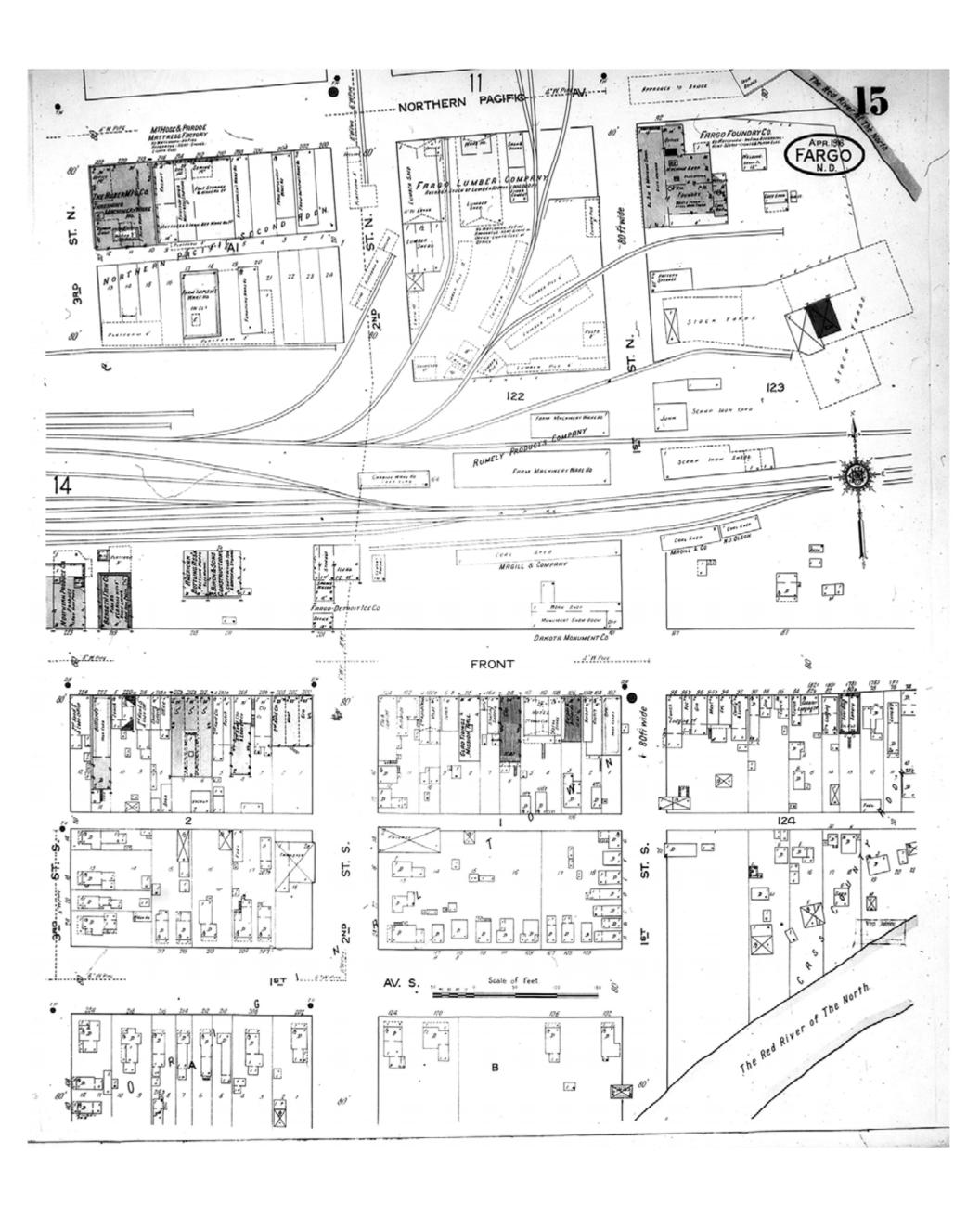
Revised Date:
Republished:
Sheet Number: 14

1916

Fargo, ND

Digital Images Created By Historical Information Gatherers, Inc.

HIG Project No. 121561





Map Type: Fire Insurance
Publisher: Sanborn Map Co.

Map Date: April 1916

Revised Date:
Republished:
Sheet Number: 15

1916

Fargo, ND

Digital Images Created By Historical Information Gatherers, Inc.

HIG Project No. 121561





Map Type: Fire Insurance
Publisher: Sanborn Map Co.

Map Date: April 1916

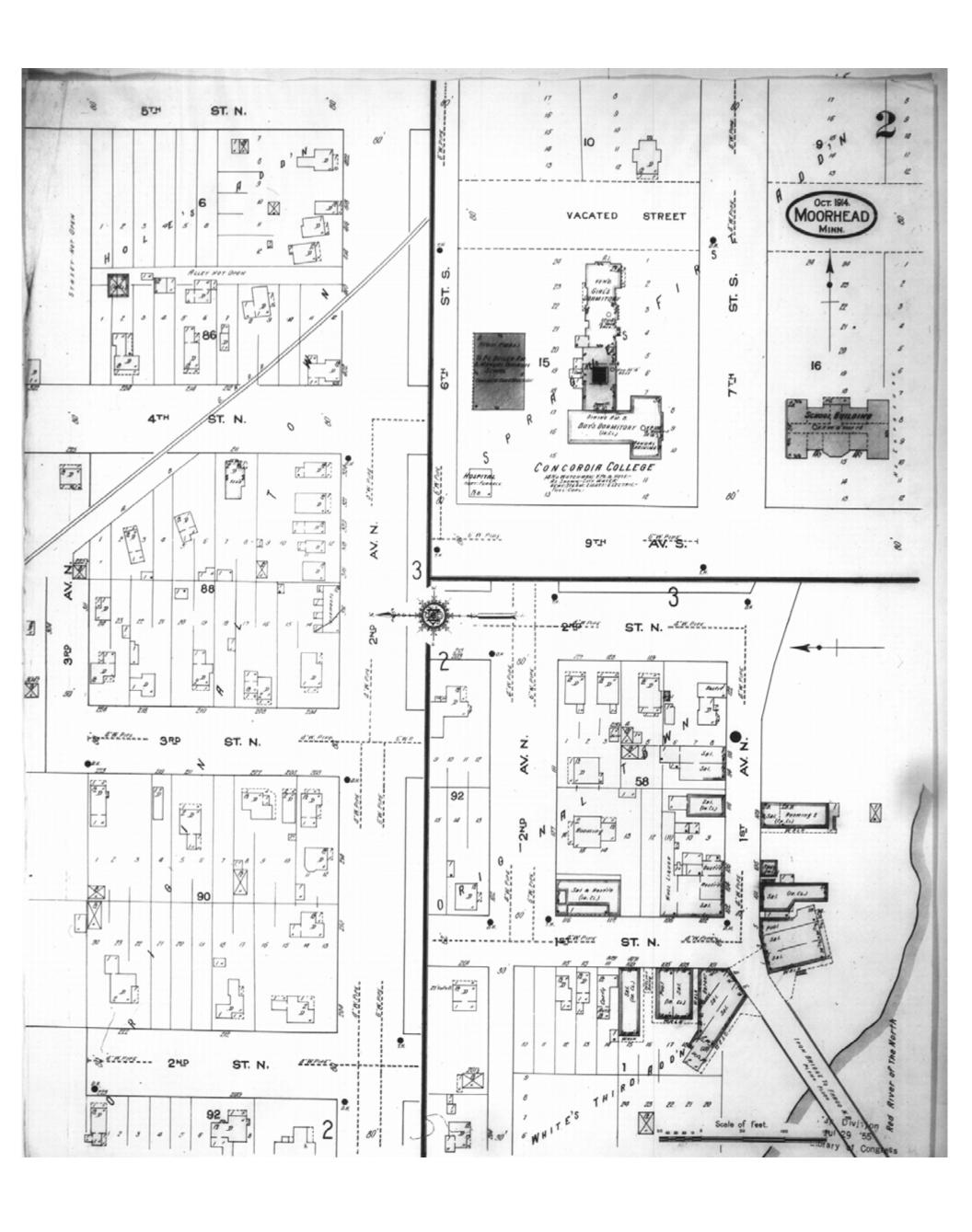
Revised Date:
Republished:
Sheet Number: 27

1916

Fargo, ND

Digital Images Created By Historical Information Gatherers, Inc.

HIG Project No. 121561





Map Type: Fire Insurance
Publisher: Sanborn Map Co.

Map Date: October 1914

Revised Date:
Republished:
Sheet Number: 2

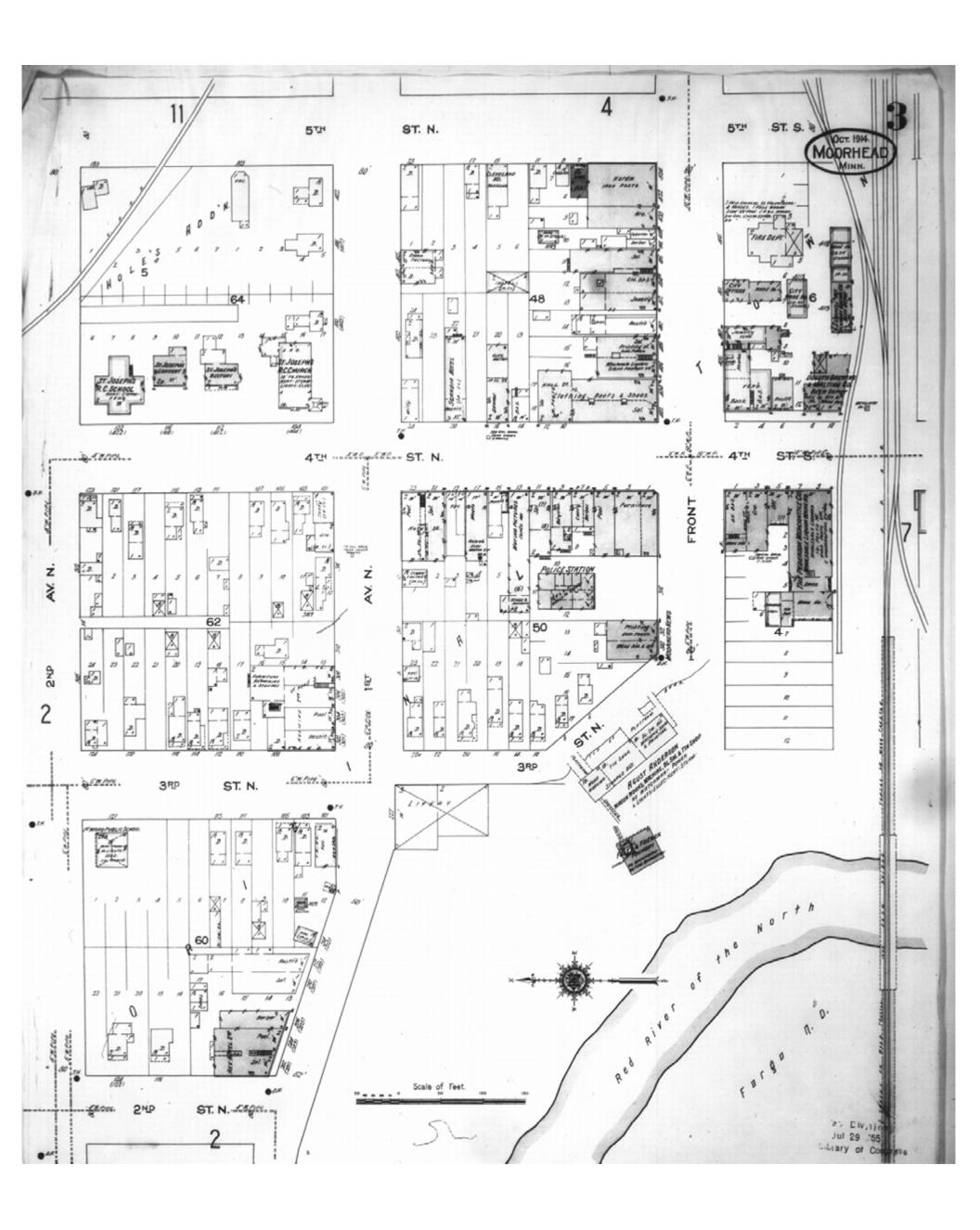
1914

Moorhead, MN

Digital Images Created By

Historical Information Gatherers, Inc.

HIG Project No. 121561





Map Type: Fire Insurance
Publisher: Sanborn Map Co.

Map Date: October 1914

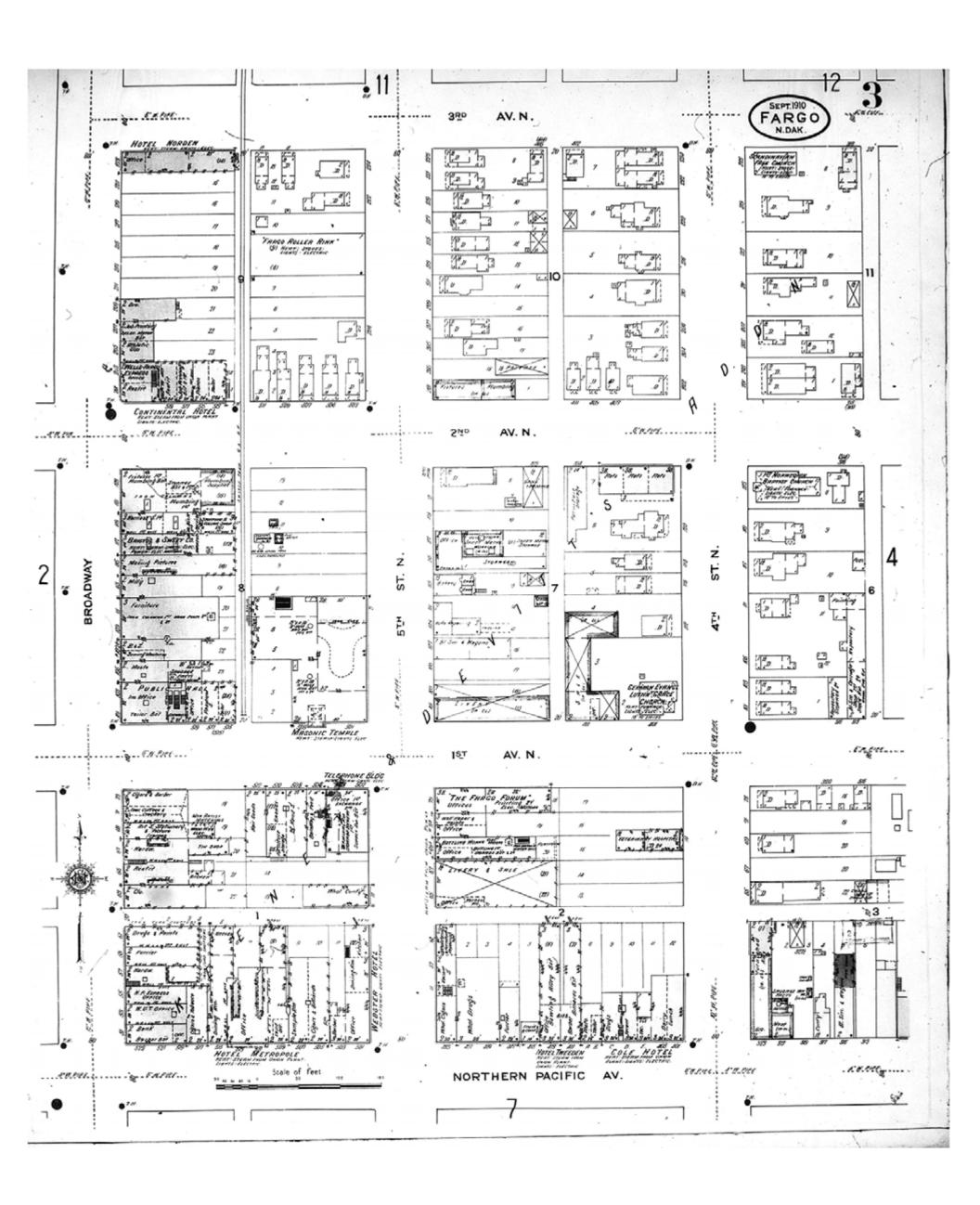
Revised Date:
Republished:
Sheet Number: 3

1914

Moorhead, MN

Digital Images Created By Historical Information Gatherers, Inc.

HIG Project No. 121561





Map Type: Fire Insurance
Publisher: Sanborn Map Co.

Map Date: September 1910

Revised Date:
Republished:
Sheet Number: 3

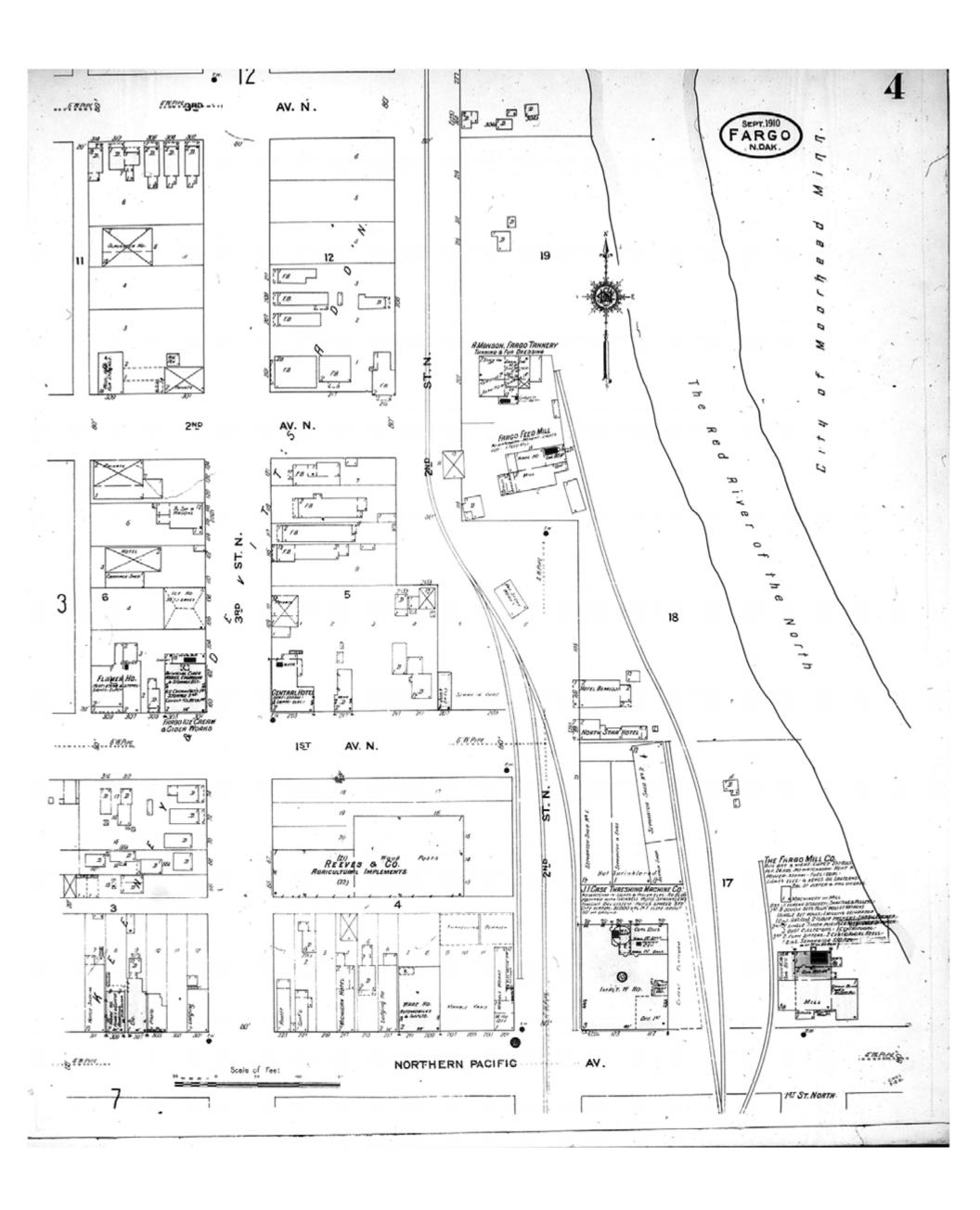
1910

Fargo, ND

Digital Images Created By

HIG Project No. 121561

©2012 Historical Information Gatherers, Inc.





Map Type: Fire Insurance
Publisher: Sanborn Map Co.

Map Date: September 1910

Revised Date:
Republished:
Sheet Number: 4

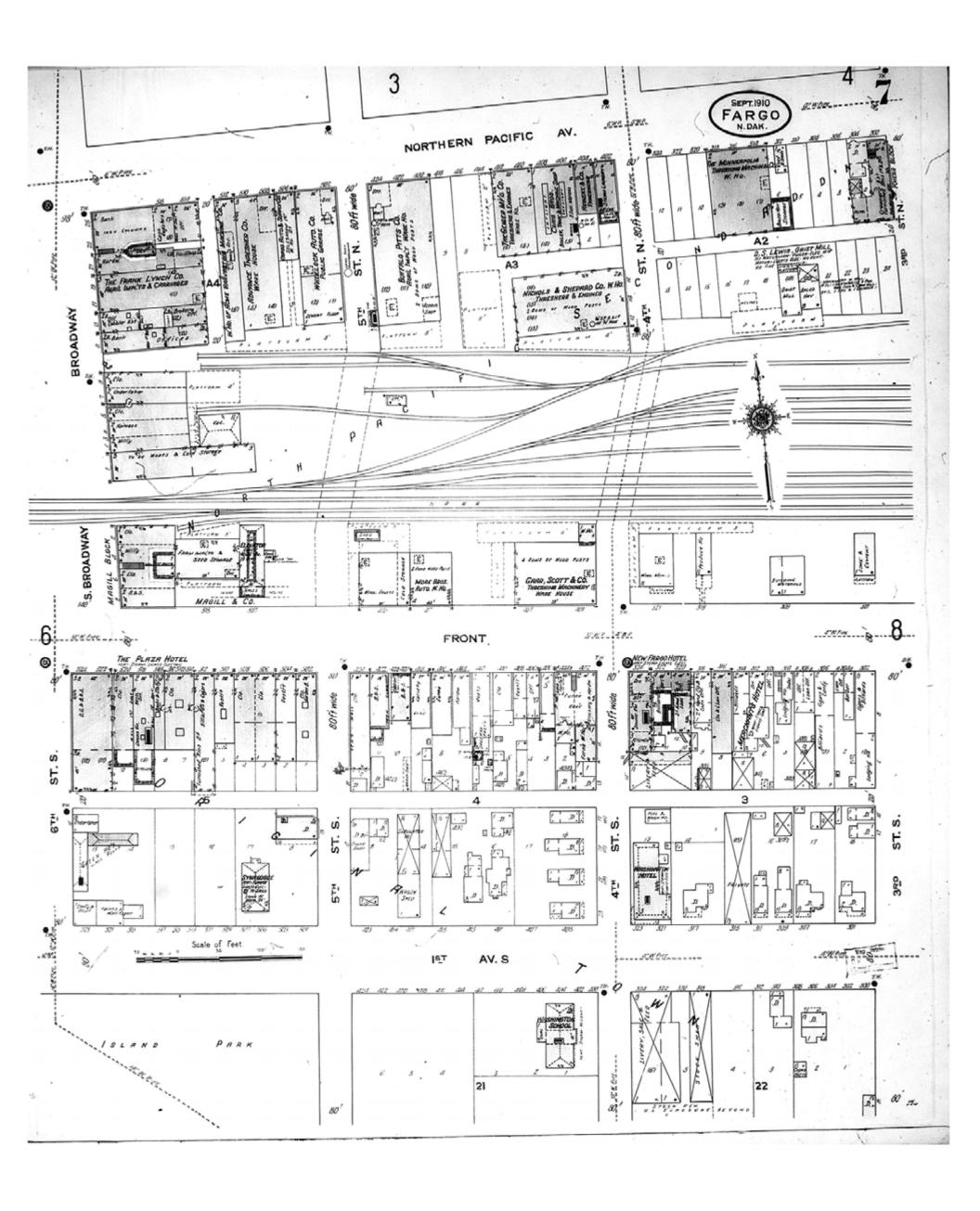
1910

Fargo, ND

Digital Images Created By

Historical Information Gatherers, Inc.

HIG Project No. 121561





Map Type: Fire Insurance
Publisher: Sanborn Map Co.

Map Date: September 1910


Revised Date:
Republished:
Sheet Number: 7

1910

Fargo, ND

Digital Images Created By Historical Information Gatherers, Inc.

HIG Project No. 121561





Map Type: Fire Insurance
Publisher: Sanborn Map Co.

Map Date: September 1910

Revised Date:
Republished:
Sheet Number: 8


1910

Fargo, ND

Digital Images Created By

Historical Information Gatherers, Inc.

HIG Project No. 121561





Map Type: Fire Insurance
Publisher: Sanborn Map Co.

Map Date: September 1910


Revised Date:
Republished:
Sheet Number: 12

1910

Fargo, ND

Digital Images Created By Historical Information Gatherers, Inc.

HIG Project No. 121561





Map Type: Fire Insurance
Publisher: Sanborn Map Co.

Map Date: September 1910


Revised Date:
Republished:
Sheet Number: 15

1910

Fargo, ND

Digital Images Created By Historical Information Gatherers, Inc.

HIG Project No. 121561





Map Type: Fire Insurance
Publisher: Sanborn Map Co.

Map Date: September 1910


Revised Date:
Republished:
Sheet Number: 16

1910

Fargo, ND

Digital Images Created By Historical Information Gatherers, Inc.

HIG Project No. 121561





Map Type: Fire Insurance
Publisher: Sanborn Map Co.

Map Date: 1929 Revised Date: Republished:


Sheet Number: 4

1929

Fargo, ND

Digital Images Created By Historical Information Gatherers, Inc.

HIG Project No. 121561





Map Type: Fire Insurance
Publisher: Sanborn Map Co.

Map Date: 1929 Revised Date:


Republished: Sheet Number: 11 1929

Fargo, ND

Digital Images Created By

HIG Project No. 121561

©2012 Historical Information Gatherers, Inc.





Map Type: Fire Insurance
Publisher: Sanborn Map Co.

Map Date: 1929


Revised Date:
Republished:
Sheet Number: 12

1929

Fargo, ND

Digital Images Created By Historical Information Gatherers, Inc.

HIG Project No. 121561





Map Type: Fire Insurance
Publisher: Sanborn Map Co.

Map Date: 1929 Revised Date:


Republished: Sheet Number: 17 1929

Fargo, ND

Digital Images Created By

Historical Information Gatherers, Inc.

HIG Project No. 121561





Map Type: Fire Insurance
Publisher: Sanborn Map Co.

Map Date: 1929


Revised Date:
Republished:
Sheet Number: 18

1929

Fargo, ND

Digital Images Created By Historical Information Gatherers, Inc.

HIG Project No. 121561





Map Type: Fire Insurance
Publisher: Sanborn Map Co.

Map Date: 1929 Revised Date: Republished: Sheet Number: 45 1929


Fargo, ND

Digital Images Created By

Historical Information Gatherers, Inc.

©2012 Historical Information Gatherers, Inc.

HIG Project No. 121561





Map Type: Fire Insurance
Publisher: Sanborn Map Co.

Map Date: 1929

Revised Date:
Republished:
Sheet Number: 55


1929

Fargo, ND

Digital Images Created By

Historical Information Gatherers, Inc.

HIG Project No. 121561





Map Type: Fire Insurance
Publisher: Sanborn Map Co.

Map Date: 1929 Revised Date: Republished:


Sheet Number: 56

Fargo, ND

1929

Digital Images Created By Historical Information Gatherers, Inc.

HIG Project No. 121561





Map Type: Fire Insurance
Publisher: Sanborn Map Co.

Map Date: 1929

Revised Date:
Republished:
Sheet Number: 57


1929

Fargo, ND

Digital Images Created By

Historical Information Gatherers, Inc.

HIG Project No. 121561





Map Type: Fire Insurance
Publisher: Sanborn Map Co.

Map Date: March 1922

Revised Date:
Republished:
Sheet Number: 2


1922

Moorhead, MN

Digital Images Created By

Historical Information Gatherers, Inc.

HIG Project No. 121561





Map Type: Fire Insurance
Publisher: Sanborn Map Co.

Map Date: March 1922

Revised Date:
Republished:
Sheet Number: 3


1922

Moorhead, MN

Digital Images Created By

Historical Information Gatherers, Inc.

HIG Project No. 121561





Map Type: Fire Insurance
Publisher: Sanborn Map Co.

Map Date: February 1922


Revised Date:
Republished:
Sheet Number: 4

1922

Fargo, ND

Digital Images Created By Historical Information Gatherers, Inc.

HIG Project No. 121561





Map Type: Fire Insurance
Publisher: Sanborn Map Co.

Map Date: February 1922

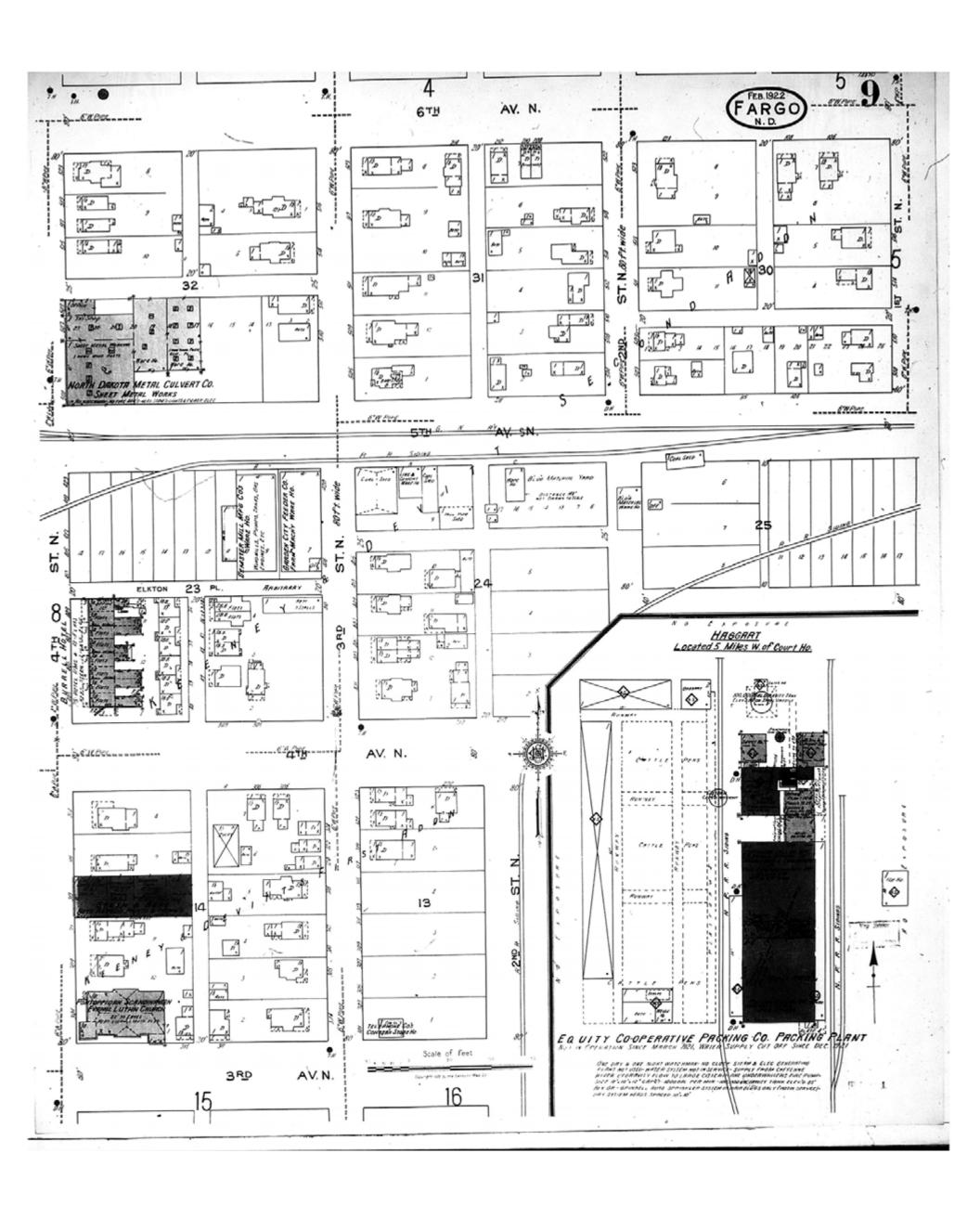
Revised Date:
Republished:
Sheet Number: 5

1922

Fargo, ND

Digital Images Created By Historical Information Gatherers, Inc.

HIG Project No. 121561





Map Type: Fire Insurance
Publisher: Sanborn Map Co.

Map Date: February 1922

Revised Date:
Republished:
Sheet Number: 9


1922

Fargo, ND

Digital Images Created By

Historical Information Gatherers, Inc.

HIG Project No. 121561





Map Type: Fire Insurance
Publisher: Sanborn Map Co.

Map Date: February 1922


Revised Date:
Republished:
Sheet Number: 15

1922

Fargo, ND

Digital Images Created By Historical Information Gatherers, Inc.

HIG Project No. 121561





Map Type: Fire Insurance
Publisher: Sanborn Map Co.

Map Date: February 1922

Revised Date:
Republished:
Sheet Number: 16


1922

Fargo, ND

Digital Images Created By

Historical Information Gatherers, Inc.

HIG Project No. 121561





Map Type: Fire Insurance
Publisher: Sanborn Map Co.

Map Date: February 1922

Revised Date:
Republished:
Sheet Number: 20

1922

Fargo, ND

Digital Images Created By Historical Information Gatherers, Inc.

HIG Project No. 121561





Map Type: Fire Insurance
Publisher: Sanborn Map Co.

Map Date: February 1922

Revised Date:
Republished:
Sheet Number: 35

1922

Fargo, ND

Digital Images Created By

Historical Information Gatherers, Inc.

HIG Project No. 121561