

DIVERSION AUTHORITY FINANCE COMMITTEE FARGO CITY COMMISSION CHAMBERS FARGO, NORTH DAKOTA WEDNESDAY, JULY 24, 2019 4:00 PM

1.	Call to order	
	a. Roll call of members	
2.	Approve minutes from previous meeting	Pages 2-5
3.	Approval of bills	Pages 6-12
4.	Financial Report (Costin)	Pages 13-25
5.	PMC Financial Report (Kim Daily)	Pages 26-34
6.	Contracting Actions (Kim Daily)	
	a. DA Board Approval Contract Actions – recommendation	Pages 35-36
	 None to report this period 	
	b. Co-Executive Director Approved Contract Actions – information	Page 37
	c. CCJWRD Approved Contract Actions – information	Page 38
7.	Other Business	
	a. Property Status Report	Pages 39-47
8.	Next Meeting: August 21, 2019, in the River Room, Fargo City Hall	
9.	Adjournment	

FLOOD DIVERSION FINANCE COMMITTEE JUNE 26, 2019—4:00 PM

1. MEETING TO ORDER

A meeting of the Flood Diversion Finance Committee was held on Wednesday, June 26, 2019, at 4:00 PM in the Fargo Commission Chambers, Fargo City Hall, with the following present: Fargo Finance Director Kent Costin; Fargo City Commissioner Tony Grindberg; Cass County Joint Water Resource District Chairman Dan Jacobson; Clay County Auditor/Treasurer Lori Johnson; Fargo City Mayor Tim Mahoney; Moorhead Finance Director Karla McCall; Cass County Commissioner Chad Peterson; Fargo City Assistant Administrator Michael Redlinger; and Cass County Commissioner Rick Steen. Fargo City Commissioner Tony Gehrig; Moorhead City Councilman Chuck Hendrickson; and Cass County Auditor Michael Montplaisir were absent.

Kim Daily of Jacobs; and John Shockley of Ohnstad Twichell were also present.

2. APPROVAL OF MINUTES FROM PREVIOUS MEETING

MOTION, passed

Mr. Steen moved and Mr. Peterson seconded to approve the minutes from the May 22, 2019, meeting as presented. Motion carried.

3. APPROVAL OF BILLS

Mr. Costin reviewed the bills for the month of June. The largest bill is from Cass County Joint Water Resource District (CCJWRD), which includes a large land acquisition for \$1.2 million.

MOTION, passed

Ms. McCall moved and Mr. Steen seconded to approve the bills in the amount of \$1,865,154.33, and to forward them to the Metro Flood Diversion Authority. On roll call vote, the motion carried unanimously.

4. FINANCIAL UPDATE

Mr. Costin reviewed the financial statement for May. About \$22.3 million has been expended from the FY 2019 budget, and the total disbursed for the project to date is \$476,047,797. The net position is \$96.1 million.

MOTION, passed

Mr. Jacobson moved and Mr. Redlinger seconded to receive and file the Financial Statement for May as presented. On roll call vote, the motion carried unanimously.

5. PMC FINANCIAL REPORT

Kim Daily of Jacobs reviewed the Program Management Consultant (PMC) financial report, including the overall program status and the FY 2019 cash budget.

MOTION, passed

Mr. Costin moved and Mr. Peterson seconded to receive and file the PMC Financial Report for May as presented. On roll call vote, the motion carried unanimously.

6. CONTRACTING ACTIONS

Mr. Redlinger reviewed PMC Task Order 5 for Program Management Services.

Mr. Redlinger said Task Order 5 is a collective work product between the Diversion Authority, administrative and technical staff, and Jacobs. A significant amount of time and effort went into carefully shaping Task Order 5 to set up the next few years appropriately and to reserve options for the Executive Director, once hired, to have a chance to weigh in on program management service.

The agreement will be effective from June 29, 2019, through December 31, 2021. The sub-tasks are defined in the document and include core program management functions, permitting and permit compliance support, and federal and state legislative support services. A 90-day written notice opportunity was also created for the Diversion Authority to provide notice to the PMC to off-ramp some services if desired, specifically in program controls and reporting, federal and state legislative support services, as well as public involvement and outreach services.

Mr. Redlinger also noted that there is some P3 due diligence time in the task order, but the bulk of the P3 activities will be addressed in Task Order 6.

The total budgetary amount established for services is \$19,927,992, and a table of average FTE counts is also included in the attachments.

Mr. Peterson clarified that unless there are major programmatic changes, the total budget amount is the maximum guaranteed price. Mr. Redlinger said yes, and performance tracking will be provided in monthly reports for each sub-task.

Mr. Redlinger said a lot of thought and discussion went into the service length of Task Order 5 in order to right-size the duration of services for fiscal restraint and to allow the Executive Director to be able to dictate his or her options and needs for the future.

MOTION, passed

Dr. Mahoney moved and Mr. Peterson seconded to approve Task Order 5 with CH2M Hill Engineers, Inc. in the amount of \$19,927,992, and to forward the recommendation to the Metro Flood Diversion Authority.

Discussion: Mr. Grindberg said he and Mr. Steen spent a lot of time discussing this task order with the Co-Executive Directors and he is satisfied with the final result. Mr. Grindberg believes the Diversion Authority needs to think and act differently than a year ago as the status quo has changed and agreements that have been in place for several years need to be reevaluated to address cost containment and cost savings to rein in costs and provide more predictability where possible.

Mr. Steen said leadership from this committee, the Co-Executive Directors, and Attorney John Shockley were allowed significant input in the completion of this task order.

On roll call vote, the motion carried unanimously.

Ms. Daily reviewed the Co-Executive Director and Cass County Joint Water Resource District approved contracting actions.

7. WELLS FARGO LOAN EXTENSION

Mr. Shockley said last month the term sheets were approved for the Wells Fargo loan extensions for the two \$100 million loans with Cass County and Fargo.

Mr. Shockley presented the formal resolution approving the loan extension for another two years.

MOTION, passed

Dr. Mahoney moved and Mr. Steen seconded to approve the Resolution Approving the Execution and Delivery of the Intergovernmental Agreement (Series 2019) Between Cass County, North Dakota, and the City of Fargo, North Dakota; Consenting to First Amendment to Loan Agreement Between Wells Fargo Bank, N.A., and Cass County North Dakota; and Consenting to First Amendment to Loan Agreement Between Wells Fargo, N.A., and the City of Fargo, North Dakota, and to forward the recommendation to the Metro Flood Diversion Authority. On roll call vote, the motion carried unanimously.

8. WIFIA LETTER OF INTENT

Mr. Shockley said there is an opportunity for favorable long-term financing via a Water Infrastructure and Innovation Act (WIFIA) loan through the U.S. Environmental Protection Agency (EPA). The first step in the process is to submit a letter of intent. The letter will be then be reviewed and a response sent out within 90 days on whether or not the Diversion Authority will be invited to apply for a loan.

Mr. Shockley said repayment of the loan would not be until a minimum of five years after project completion, with a repayment time of 35 years. Interest rates are based on US Treasury rates, and payments are sculpted based on revenue sources.

The loan request would be for \$500 million, which is in line with requests from other entities.

Mr. Shockley said the program is very competitive, but this is an opportune time to submit an application.

MOTION, passed

Mr. Peterson moved and Ms. McCall seconded to approve the WIFIA Letter of Intent, and to forward the recommendation to the Metro Flood Diversion Authority. Discussion: Mr. Costin commended Mr. Shockley for his work on the letter, which is very comprehensive and well written. On roll call vote, the motion carried unanimously.

9. PROPERTY STATUS REPORT

Ms. Daily said she was asked to present the Property Status Report and to note the progress of acquisitions as shown on the Property Status Acquisition Report, including additional parcels acquired and in negotiation.

10. OTHER BUSINESS

State Water Commission reimbursement request process

Mr. Costin said a joint resolution was put forth for Fargo, Cass County, and CCJWRD to designate the Diversion Authority as the single approving authority for reimbursement requests from the State Water Commission. The current request process takes 30-45 days due to the requirement that each entity approve the request before submittal. While Cass County and Fargo approved the joint resolution, legal counsel for CCJWRD advised against its approval due to the language in 2017 funding appropriations.

Mr. Costin said the 2017 funds will be exhausted by the end of the year and the language in the 2019 legislative appropriations will allow for the appointment of the Diversion Authority as the approving authority for the requests.

11. NEXT MEETING

The next meeting is scheduled for July 24th at 4:00 PM.

12. ADJOURNMENT

MOTION, passed On motion by Dr. Mahoney, seconded by Mr. Peterson and all in favor, the meeting was adjourned at 4:27 PM.

Minutes prepared by Brielle Edwards, HR Assistant

Finance Committee Bills from July 2019

Vendor	Description	
Cass County Joint Water Resource District	Diversion Bills	\$ 2,764,149.80
Dorsey & Whitney	Legal services rendered through May 31, 2019	\$ 90,977.00
Ohnstad Twichell, P.C.	Professional services rendered	\$ 100,982.58
Total Bills Received through July 19, 2019		\$ 2,956,109.38



Cass County

Joint Water

Resource

District

July 3, 2019

Diversion Authority P.O. Box 2806

Fargo, ND 58108-2806

Dan Jacobson Chairman West Fargo, North Dakota

Greetings:

Rodger Olson Manager Leonard, North Dakota RE: Metro Flood Diversion Project

Oxbow-Hickson-Bakke Ring Levee Project

In-Town Levees Project

Ken Lougheed Manager Gardner, North Dakota Enclosed please find copies of bills totaling \$2,764,149.80 regarding the above referenced projects. The breakdown is as follows:

Jacob Gust Manager Fargo, North Dakota Metro Flood Diversion **DPAC** Oxbow-Hickson-Bakke Ring Levee In-Town Levees

2,865.00 399.33

799.50

\$2,760,085.97

Ken Pawluk Manager Fargo, North Dakota

At this time, we respectfully request 100% reimbursement as per the Joint Powers Agreement between the City of Fargo, Cass County and Cass County Joint Water Resource District dated June 1, 2015.

If you have any questions, please feel free to contact us. Thank you.

Sincerely,

CASS COUNTY JOINT WATER RESOURCE DISTRICT

Carol Harbeke Lewis Secretary-Treasurer

Carol Harbeke Lewis Secretary-Treasurer

1201 Main Avenue West West Fargo, ND 58078-1301

Enclosures

701-298-2381 FAX 701-298-2397 wrd@casscountynd.gov casscountynd.gov

157007 77.65.02 The Inch Company 77.65.02 The Inch Compa	Invoice No.	No.	Amount	Vendor	Description
197007 1	4807004	T00504	776,622.28	The Title Company	Property purchase Carrie Sauvaguea etal (OIN 2372)
197007 19704 32 Ohrstad Twichell P.C.	162679	160007	95.00	Ohostad Twichell P.C.	Legal-ROW Certificates
197007 2.246.73 Ornstad Twichell, P.C.	162672	130007	13,004.92	Ohnstad Twichell, P.C.	Legal-Diversion ROW Acquisition
170007 88 00 Onrstad Twichell, P.C.	162719	197007	2,246.73	Ohnstad Twichell, P.C.	Legal-Right of Entry - I29 Grade Raise
100007 3,984.00 Official Matters, P.C.	162720	197007	986.00	Ohnstad Twichell, P.C.	Legal-ROW Wild Rice Structure
160007 1384.00 Ohrstad Twichell, P.C. 160007 2,008.50 Ohrstad Twichell, P.C. 160007 2,000.50 Ohrstad Twichell, P.C. 160007 7,000.50 Ohrstad Twichell, P.C. 160007 2,000.50 Ohrstad Twichell, P.C. 160007 7,000.50 Ohrstad Twichell, P.C. 160007 2,457.00 Ohrstad Twichell, P.C. 160007 7,000.50 Ohrstad Twichell, P.C. 160007 0hrstad Twichell,	162686	1700071	3.984.00	Ohnstad Twichell, P.C.	Legal-Diversion - Southern Embankment Legal-Libstream Mitigation Area
160007	162680	160007	9,865.00	Ohnstad Twichell, P.C.	Legal-Channel Phase I
1,341.00 1,341.00 1,341.00 1,341.00 1,341.00 1,341.00 1,341.00 1,341.00 1,341.00 2,006.50 2,006.50 2,006.14 1,000.10 2,006.50 2,006.14 1,000.14 1,000.10 33,000.10 1,000.14 1,000.10	162681	160007	6,586.00	Ohnstad Twichell, P.C.	Legal-Channel Phase II
170007 2,008.50 Ohnstad Twichell, P.C.	162682	160007	1,384.00	Ohnstad Twichell, P.C.	Legal-Channel Phase III
187007 2,484.00 Onnstad Twitchell P.C. 187007 2,484.00 Onnstad Twitchell P.C. 2004 2,286.234 Ultiple Engineers 2004 2,286.234 Ultiple Engineers 2,807.200 Comparative Commandative Commandative 1,280.00 Comparative Comparative Cass County Electric Cooperative 2,807.200 Cass Rural Water Users District 4,77 Cass County Electric Cooperative 4,78 Cass County Electric Cooperative 4,77 Cass Co	1626/8	160007	804.00	Ohnstad Twichell, P.C.	Legal-Basin Project 2009 - Inlet Structure
R12 2004 253,306;14 Houston-Moore Group	162791	187007	2,006.30	Ohnstad Twichell, P.C.	Legal-basin Project 2009
R12.00049 22.852.34 Ulteig Engineers	1815	2004	53,306,14	Houston-Moore Group	Engineering - Project Momt ROW Services & Relocation Assistance
23,000.00 Chingasa Land Consultants in Chromosasis 22,807.00 Chingasa Land Consultants in Chromosasis 40,000.00 Chingasa Land Consultants 60,000.00 Chingasa Land Consultants 60,000.00 Chingasa Caumy Beach Cooperative Chingasa Caumy Beach Cooperativ	83842	R12.00049	22,852.34	Ulteig Engineers	Engineering-Task Order 2, Proj Mgmt, ROW Services
1,250 On 1,250 On	4358		33,000.00	Crown Appraisals, Inc.	Appraisals
11,285.00 Integra Realty Resources Apprintable	19036-1		32,807.50	Compass Land Consultants, Inc.	Appraisals
11,200 ON Integrate Result Resource: Service to 1667 8 3rd St S Monthead Case Name	4-2019-0067		16,365.00	Integra Realty Resources	Appraisals
18.55 Reat Navi Valley Coop Review Service to 1648 07 48 8 Monothead Case Rural Water Lears District Service to 1648 07 48 8 15 Case County Electric Cooperative Service to 1756 11 12 4 8 15 Case County Electric Cooperative Service to 1756 18 18 18 ES Case County Electric Cooperative Service to 1756 18 18 18 ES Case County Electric Cooperative Service to 1756 18 18 18 ES Case County Electric Cooperative Service to 1756 18 18 18 ES Case County Electric Cooperative Service to 1756 18 18 18 ES Case County Electric Cooperative Service to 1756 18 18 18 ES Case County Electric Cooperative Service to 1756 18 18 18 ES Case County Electric Cooperative Service to 1756 18 18 18 ES Case County Electric Cooperative Service to 1756 18 18 18 ES Case County Electric Cooperative Service to 1756 18 18 18 ES Case County Electric Cooperative Service to 1756 18 18 18 ES Case County Electric Cooperative Service to 1756 18 18 18 ES Case County Electric Cooperative Service to 1756 18 18 18 ES Case County Electric Cooperative Service to 1756 18 18 18 ES Case County Electric Cooperative Service to 1756 18 18 18 ES Case County Electric Cooperative Service to 1756 18 18 18 ES Case County Electric Cooperative Service to 1756 18 18 18 ES Case County Electric Cooperative Service to 1756 18 18 18 ES Case County Electric Cooperative Service to 1756 18 18 18 18 ES Case County Electric Cooperative Service to 1756 18 18 18 18 18 18 18 18 18 18 18 18 18	24-2019-0079		11,250.00	Integra Realty Resources	Appraisals
17.00 Class Churry Beach Cooperative Service to 4416 10 12 At 8 5 44.15 Class Churry Beach Cooperative Service to 1461 112 At 8 5 44.15 Class Churry Beach Cooperative Service to 1744 451 418 5 44.15 Class Churry Beach Cooperative Service to 1744 451 418 5 44.15 Class Churry Beach Cooperative Service to 1744 451 81 82 82 82 82 82 82 82 82 82 82 82 82 82	9142001		188.55	Red River Valley Coop Power Assoc	Service to 16678 3rd St S Moorehead
According to the control of the co	14703		27.00	Cass Rural Water Users District	service to 4848 Cty Rd 81
According to the Project According to the Pr	1125415		44.93	Cass County Electric Cooperative	Service to 4510 112 Av S
1.25 Cass County Electric Cooperative Service to 1747 45 16 Cass County Electric Cooperative Service to 1747 45 16 Service to 1747 45 26 Cass County Electric Cooperative Service to 1747 45 26 Cass County Electric Cooperative Service to 1747 45 26 Cass County Electric Cooperative Service to 1744 25 10 Service to 174	1108/11		42.77	Cass County Electric Cooperative	Service to 16657 38th St SE
17.0007 17.0	1123339		29.61	Cass County Electric Cooperative	Service to 17465 49 St S
170007 1	0962211		41.26	Cass County Electric Cooperative	Service to 17471 49 St S
1,000 1,00	1154065		107.66	Cass County Electric Cooperative	Service to 17474 52nd St SE
1,887,083 143.31 17 17 17 17 17 17 17	113400/		35.61	Cass County Electric Cooperative	Service to 1/4/4 52nd St SE Garage
170007 1.031, 103.17 1.10007 1.031, 103.17 1.10007 1.031, 103.17 1.10007 1.031, 103.17 1.10007 1.031, 103.17 1.10007 1.031, 103.17 1.10007 1.031, 103.17 1.10007 1.031, 103.17 1.10007 1.031, 103.17 1.10007 1.031, 103.17 1.10007 1.031, 103.17 1.0300 1.031, 103.17 1.0300 1.031, 103.17 1.0300 1.031, 103.17 1.031, 103.17 1.031, 103.17 1.0300 1.031, 103.17 1.0300 1.031, 103.17 1.0300 1.031, 103.17 1.031, 10	0.0701		74 607 709 4	The Title County Electric Cooperative	9
State	163071	170007	3 953 00	Obestad Twichell P.C.	94,
38,180.00 Integra Realty Resources 23,500.00 Crown Appraisals, Inc. 23,500.00 Crown Appraisals, Inc. 23,500.00 Crown Appraisals, Inc. 46,27 Cass County Treasurer 423,72 Cass County Treasurer 423,72 Cass County Treasurer 120007 Amount Vendor 120007 799,50 Ohstad Twichell, P.C. Purchase Project Amount CABOWHICKSON-BAKKE RING LEVEE INVOICES Purchase Project Amount Corder No. 160007 2,457,00 Ohnstad Twichell, P.C. 12030-00 204,00 ProSource Technologies 10-TOWN LEVEES INVOICES 10-TOWN LEVEES INVOICES Project Amount 10-TOWN LEVEES INVOICES Total 2,865,00 10-TOWN LEVEES INVOICES Total 2,865,00 118,20 City of Fargo City of Fargo 10-TOWN LEVEES CASTOR CIty of Fargo City of Fargo 10-TOWN LEVEES CASTOR CIty of Fargo City of Fargo 10-TOWN LEVEES CASTOR CIty of Fargo City of Fargo City of Fargo 10-TOWN LEVEES CASTOR CIty of Fargo Ci	754439		808.00	l arkin Hoffman	Post-V Anderson/Prairie Scale Systems
23,500,000 Crown Appraisals, Inc.	4-2019-0069		38,180.00	Integra Realty Resources	Appraisals
3283-00	4361		23,500.00	Crown Appraisals, Inc.	Appraisals
Total	20314	3283-00	5,074.00	ProSource Technologies LLC	Proj Mgmt, Acquisition, and Bio-Geo Services
Total 2,760,086.97 Cass County Treasurer	1129748		46.27	Cass County Electric Cooperative	Service to 5021 171 Ave SE
Total	292		423.72	Cass County Treasurer	weed spraying at the Diversion inlet
Total 2,760,086.97					American de la companya de la compan
DIVERSION PROJECT ASSESSMENT DISTRICT (DPAC) INVOICES		Total	2,760,085.97		
No. Total Total	PINER	SION DEC TASSESSAN	AGA, TOIGTSIG TIME	SECIONAL	A CASA CASA CASA CASA CASA CASA CASA CA
No. Amount Vendor		Project	אינט וטואונטוט ואינ	C) INVOICES	
Total T99.50 Onstad Twichell, P.C.	No.	N N	tai tom A)(ondor	
Total 789.50	162670	120007	799.50	Ohstad Twichell, P.C.	Legal-Diversion Project, Assessment District
Total 799.50					
Discrete Discrete		Total	799.50		
Purchase		000000000000000000000000000000000000000			
Order No. No. Amount No. 160007 2,457.00 Ohnstad Twichell, P.C. 2830-00 204.00 ProSource Technologies Total 2,865.00 ProSource Technologies IN-TOWN LEVEES INVOICES Project Amount No. 121.80 Xcel Energy 159.33 Xcel Energy 118.20 City of Fargo	-	hase Droing	NING FEVER INVO	CES	The delivery control of the de
160007 2,457.00 Ohnstad Twichell, P.C. 2830-00 204.00 ProSource Technologies Total 2,865.00 ProSource Technologies Total 2,865.00 ProSource Technologies N-TOWN LEVEES INVOICES Project Amount Amount No. Amount 159.33 Xeal Energy 118.20 City of Fargo Total 399.33 Total 399.33 Total 150.33 Total		2 0	Amoint	Vendor	Description
2830-00 204.00 ProSource Technologies 2830-00 204.00 ProSource Technologies Total 2,865.00 ProSource Technologies IN-TOWN LEVEES INVOICES Project Amount No. Amount 121.80 City of Fargo Total 399.33 City of Fargo	673		2 457 00	Obnetad Twichell D.C.	Load Days Hickory Days Course and Course
Total 2,865.00 ProSource Technologies Oxbow area work order - relocation ProSource Technologies Oxbow area work order - relocation Oxbow area work order	20212	00.0890	00 800	Drocourse Technologies	Cegar Oxbow-I lichadi raaha Levee pi ujeut
N-Total 2,865.00	20315	2830-00	204.00	ProSource Technologies	Oxbow area work order - relocation
N-Total 2,855.00					
IN-TOWN LEVEES INVOICES		Total	2,865.00		
IN-TOWN LEVELS INVOICES		L			
Mo. Amount Vendor Vendor 121.80 Xcal Energy Clip of Fargo Clip of Fargo Service to 419 3rd St N 118.20 Clip of Fargo Service to 419 3 St N Total 339,33 Total 339,33 Total Service to 419 3 St N Total 339,33 Total 339	acioval	IN-LOWN LEVE	ES INVOICES		The state of the s
121.900 Xcel Energy Electric service to 419 3rd St N 159.33 Xcel Energy Gas service to 419 3rd St N 118.20 City of Fargo Service to 419 3 St N Total 389.33 Total 389.33 City of Fargo Cit	S CN	S CN	tonom A	\\\\\\\\\\\\\\\\\\\\\\\\\\\\\\\\\\\\\\	Dandinian
159.33 Xoal Energy 118.20 City of Fargo Total 399.33	640044520		121.80		
118.20 City of Fargo Total 399.33	640056436		159 33	Xoel Energy	Gas septine to 419 3rd St N
Total 399.33	6000052129		118.20	City of Faroo	Septice to 419 Studies
				000	
		Total	399.33		





MINNEAPOLIS OFFICE 612-340-2600

(Tax Identification No. 41-0223337)

STATEMENT OF ACCOUNT FOR PROFESSIONAL SERVICES

Fargo-Moorhead Flood Diversion Bd of Authority c/o Erik R. Johnson & Associates, Ltd. Attn: Erik Johnson 505 Broadway, Suite 206 Fargo, ND 58102

June 26, 2019 Invoice No. 3507498

Client-Matter No.: 491379-00001 Red River Diversion Project

For Legal Services Rendered Through May 31, 2019

Total For Current Legal Fees

INVOICE TOTAL

Ψ, 0,05 / 10 0
\$139.50
\$90,977.00
\$68,556.50
\$159,533.50

^{*1}f payment has been submitted for prior balance due, please disregard.

For your convenience, please remit payment to the address below or we offer the option of remitting payment electronically by wire transfer. If you have any questions regarding this information, please contact the lawyer you are working with on this project or Dorsey's Accounts Receivable Department at 1-800-861-0760. Thank you.

Mailing Instructions: Dorsey & Whitney LLP P.O. Box 1680 Minneapolis, MN 55480-1680 Wire Instructions: U.S. Bank National Association 800 Nicollet Mall Minneapolis, MN 55402 (This account is only for Wire/ACH payments) ABA Routing Number: 091000022 Account Number: 1047-8339-8282 Swift Code: USBKUS44IMT

\$90,837,50

Please make reference to the invoice number

Service charges are based on rates established by Dorsey & Whitney. A schedule of those rates has been provided and is available upon request. Disbursements and service charges, which either have not been received or processed, will appear on a later statement



Office of the City Attorney

City Attorney Erik R. Johnson Assistant City Attorney Nancy J. Morris

July 10, 2019

Kent Costin Finance Director City of Fargo 225 4th Street North Fargo, ND 58102

Re: Metro Flood Diversion Project

Dear Kent:

I am enclosing a Summary Invoice dated June 26, 2019 from the Dorsey & Whitney Firm in Minneapolis for their professional services rendered through May 31, 2019 on the Metro Flood Diversion Project. If you have any questions, please feel free to contact me. Please remit payment directly to Dorsey Whitney.

Sincere

Erik R. Jolánson

ERJ/lmw Enclosure

cc:

Bruce Grubb



OHNSTAD TWICHELL, P.C.

Attorneys at Law

P.O Box 458 West Fargo, ND 58078-0458 701-282-3249 15-1395

JTS Invoice # 163570

Flood Diversion Board Bond Counsel Work - PPP

Date: July 15, 2019

To:

Flood Diversion Board

P.O Box 2806

Fargo, ND 58108-2806

P	ROFESSIONAL SERVICES RENDERED		
	Hours	Rate	Totals
JTS	70.4	\$310.00	\$21,824.00
СММ	12.8	\$310.00	\$3,968.00
ADC	59.6	\$310.00	\$18,476.00
LDA	4	\$310.00	\$1,240.00
RGH	6.8	\$310.00	\$2,108.00
КЈВ	34.1	\$295.00	\$10,059.50
TJL	57.8	\$265.00	\$15,317.00
CBC	2.5	\$250.00	\$625.00
SRH	21	\$250.00	\$5,250.00
JRS	4.9	\$235.00	\$1,151.50
JDR	18.4	\$165.00	\$3,036.00
AJR	38.7	\$170.00	\$6,579.00
KJS	62.2	\$100.00	\$6,220.00
Total Fees:	393.2		\$95,854.00
Westlaw			\$1,820.82
AT&T			\$34.81
Travel			\$3,265.44
USB			\$7.51
Total Expenses:			\$5,128.58
Grand Total			\$100,982.58

		2019 Rates
JTS	John T. Shockley, Partner, Supervising Attorney	\$310.00
CMM	Christopher M. McShane, Partner	\$310.00
ADC	Andrew D. Cook, Partner	\$310.00
SNW	Sarah M. Wear, Partner	\$310.00
RGH	Robert G. Hoy, Partner	\$310.00
КЈВ	Katie J. Bertsch, Associate	\$295.00
TJL	Tyler J. Leverington, Associate	\$265.00
СВС	Calley B. Campbell, Associate	\$250.00
LWC	Lukas W. Croaker, Associate	\$260.00
SRH	Stephen R. Hanson, Associate	\$250.00
ABG	Bo Gruchala, Associate	\$250.00
JRS	J.R. Strom, Associate	\$235.00
CAS	Carol A. Stillwell, Paralegal	\$165.00
JDR	Joshua D. Roaldson, Paralegal	\$165.00
AJR	Andrea J. Roman, Paralegal	\$170.00
LRK	Lisa R. Kilde, Paralegal	\$160.00
CRA	Christie R. Axness, Paralegal	\$140.00
KJS	Kelsey J. Stock, Law Clerk	\$100.00

Page 2 of 2

PROFESSIONAL SERVICES RENDERED

15-1395 JTS Invoice # 163570	Flood Diversion Board	Bond Counsel Work - PPP
FILE NUMBER	MATTER DESCRIPTION	INVOICE - TOTAL FEES
151395-1	General Topics (Includes General Governance Questions, Notices, etc.)	\$17,086.50
151395-2	Executive Director	\$1,584.00
151395-3	P3 Procurement	\$2,375.00
151395-4	Public Finance Issues	\$6,444.00
151395-5	Consultant Contract Review/Development	\$3,620.50
151395-6	Support of External Litigation Counsel	\$806.00
151395-7	Coordination with Member Entities	\$5,977.50
151395-8	MNDNR Permit Issues	\$5,161.00
151395-11	Legislative Interface/Lobbying Support	\$664.00
151395-12	USACE Interface/Questions	\$187.00
151395-13	Third Party Utility MOU's	\$20,047.50
151395-14	ICS Issues	\$20,613.00
151395-17	EPA WIFIA Loan	\$11,288.00
TOTAL		\$95,854.00

FM Metropolitan Area Flood Risk Management Project Fiscal Accountability Report Design Phase (Fund 790) As of 06/30/2019

	2011	2012	2013	2014	2015	2016	2017	2018	2019	Cumulative Totals
Revenues										
City of Fargo	443,138	7,652,681	7,072,961	19,373,131	28,310,373	35,212,877	31,790,784	30,068,553	15,036,346	174,960,845
Cass County	443,138	7,652,681	7,072,961	19,373,131	28,310,373	111,715,540	14,193,826	14,066,719	7,082,396	209,910,765
State Water Commission			3,782,215	602,918	31,056,740	101,436,302	23,650,143	10,229,504	16,653,324	187,411,146
Other Agencies	98,475	1,700,595	1,571,769	4,305,140	6,291,194	(13,260,368)	-		-	706,805
Reimbursements						33,880	49,699	31,034	-	114,613
Lease/Rental Payments			17,358	154,180	180,341	260,806	350,720	466,494	680,105	2,110,003
Asset Sales				616,774	315,892	175,190	117,079	-	-	1,224,935
Interest Income							505,157	1,246,875	879,542	2,631,574
Miscellaneous			226	626	427		-	356	-	1,635
Total Revenues	984,751	17,005,957	19,517,490	44,425,900	94,465,340	235,574,227	70,657,409	56,109,535	40,331,713	579,072,321
Expenditures										
7905 Army Corp Payments	-	-	875,000	1,050,000	2,725,000	47,279,000	1,230,000	-	-	53,159,000
7910 WIK - Administration	107,301	331,321	77,614	169,019	282,227	545,555	500,885	958,066	450,404	3,422,392
7915 WIK - Project Design	149,632	5,366,147	3,220,859	9,118,723	4,660,226	2,719,505	2,631,656	2,426,701	882,269	31,175,718
7920 WIK - Project Management	679,037	7,223,650	4,695,477	3,579,339	4,500,955	8,464,392	14,714,801	7,061,890	3,387,557	54,307,098
7925 WIK - Recreation		163,223					-	-	-	163,223
7930 LERRDS - North Dakota	48,664	3,843,620	2,763,404	17,013,358	55,948,209	46,717,049	40,728,316	8,758,761	10,917,664	186,739,045
7931 LERRDS - Minnesota		27,996	287,907	13,068	32,452	1,815,566	35,457	4,354	2,967	2,219,766
7940 WIK Mitigation - North Dakota				587,180			225,293	100,316	-	912,789
7941 WIK Mitigation - Minnesota							-	-	-	-
7950 Construction - North Dakota				1,738,638	19,269,055	42,263,916	5,976,235	805,378	5,277,054	75,330,276
7951 Construction - Minnesota							-	-	-	-
7952 Construction - O/H/B				11,282,504	5,044,001	776,720	7,365,462	7,478,270	471,595	32,418,552
7955 Construction Management				556,209	2,867,422	5,182,366	1,498,050	294,744	238,121	10,636,912
7980 Operations & Maintenance							6,403	28,538	41,493	76,435
7990 Project Financing		50,000	70,000	216,376	566,600	5,435,289	8,305,600	9,975,391	6,415,415	31,034,671
7995 Project Eligible - Off Formula Costs						-	-	-	-	-
7999 Non Federal Participating Costs	116					-	221,568	-	-	221,684
Total Expenditures	984,750	17,005,957	11,990,261	45,324,414	95,896,147	161,199,358	83,439,726	37,892,409	28,084,540	481,817,562

FM Metropolitan Area Flood Risk Management Project Statement of Net Position June 30, 2019

	Amount
Assets	
Cash	\$ 89,032,147
Receivables	
State Water Commission *	9,066,785
Proceeds from Oxbow Lot Sales	 499,674
Total assets	98,598,606
Liabilities	
Retainage payable	1,340,347
Rent Deposit	 3,500
Total liabilities	1,343,847
NET POSITION	\$ 97,254,759

FM Metropolitan Area Flood Risk Management Project FY 2019 Summary Budget Report (In Thousands) As of 30 Jun 2019

	2019 Approved Budget	Current Month	Fiscal Year To Date	% Expended	Outstanding Encumbrances	Remaining Budget Balance
Revenue Sources						
City of Fargo	_	2,473	15,036			
Cass County	_	1,481	7,082			
State of ND - 50 % Match	_	1,474	8,351			
State of ND - 100% Match	_	883	8,302			
State of Minnesota	_		-			
Other Agencies	_		-			
Financing Proceeds	_	50	889			
Reimbursements	_		-			
Sales of Assets	_		-			
Property Income	_	610	680			
Miscellaneous	-		-			
Total Revenue Sources	162,723	6,971	40,341	-	-	122,382
Funds Appropriated						
Diversion Channel & Assoc. Infrastructure	14,948	66	568	0%	2,876	11,505
Southern Embankment & Assoc. Infrastructure	1,136	-	33	3%	2,294	(1,191)
Other Mitigation Projects	3,960	70	722	18%	736	2,502
In-Town Flood Protection	50,509	-	5496	11%	6,611	38,403
Enabling Work / Other	656	0	0	0%	-	656
Land Acquisition & Mitigation	66,519	(131)			,	•
Engineering & Design Fees	3,813	212	1176	31%	5,223	(2,586)
Program Management	11,154	613	3096		•	(14,724)
Contingency			0			
Debt Service	9,996	4,940	6385			,
Maintenance	32	-	41	130%	-	(9)
Total Appropriations	162,724	5,770	28,085	17%	83,713	50,926

METRO FLOOD DIVERSION AUTHORITY Wednesday 10 July 2019 **Summary of Expenses** Data Through Date: Sunday, June 30, 2019 EXP-2019-06 Check **Transaction** Proiect **Account Number Check Date** Vendor Name Description **Project Description** Number Number Amount 790-7910-429.33-20 6/25/2019 JB06190018 CITY OF FARGO-AUDITORS OFFICE \$5.203.31 CHARGE FOR COF TIME-06/19 V00102 General & Admin. WIK \$5,203.31 Other Services / Accounting Services 790-7910-429.33-25 7/4/2019 739 P CARD BMO \$125.512.44 Ohnstad Twichell PC V00102 General & Admin. WIK Other Services / Legal Services \$125,512.44 790-7910-429.38-68 7/4/2019 739 P CARD BMO \$3,000.00 FREDRIKSON AND BYRON P General & Admin. WIK V00102 Other Services / Lobbvist \$3,000.00 790-7915-429.33-05 6/13/2019 296993 HOUSTON-MOORE GROUP LLC \$6,873.00 LEVEE DESIGN & SUPPORT V01613 LEVEE DESIGN & SUPPORT 6/13/2019 296993 HOUSTON-MOORE GROUP LLC V01615 \$15,897.50 DRAFT OPERATION PLANS DRAFT OPERATIONS PLAN 6/13/2019 296993 HOUSTON-MOORE GROUP LLC \$62,348.13 PERMIT SUBMITTAL PREP V01616 PERMIT SUBMITTAL PREP 6/13/2019 296993 HOUSTON-MOORE GROUP LLC \$39,992.62 GRADE RAISE DESIGN V01620 SEAI-129 GRADE RAISE DSGN 6/13/2019 296993 HOUSTON-MOORE GROUP LLC \$13,198.45 UPSTREAM MITIGATION SUPPO V01622 MITIGATION SUPPORT SRVCS 6/13/2019 296993 HOUSTON-MOORE GROUP LLC \$3,939.00 TASK 26 WORK IN KIND V01626 WORK-IN-KIND (WIK) Other Services / Engineering Services \$142,248.70 790-7920-429.33-05 6/13/2019 296993 HOUSTON-MOORE GROUP LLC \$69,393.83 TASK ORDER 1 PROJECT MGMT **HMG - PROJECT MANAGEMENT** V01601 Other Services / Engineering Services \$69.393.83 790-7920-429.33-79 6/13/2019 296961 CH2M HILL ENGINEERS INC \$462,061.62 INTERIM PROGRAM MGMT V00208 CH2M HILL-4.2.18-10.12.18 Other Services / Construction Management \$462,061.62 790-7930-429.33-05 6/13/2019 296993 HOUSTON-MOORE GROUP LLC \$4,745.70 BOUNDARY SURVEYING V01628 **BOUNDARY SURVEYING SRVCS** Other Services / Engineering Services \$4,745.70 790-7930-429.33-25 7/4/2019 739 P CARD BMO \$127,021.50 DORSEY AND WHITNEY LLP V00101 **Dorsey Whitney Legal** 7/4/2019 739 P CARD BMO \$467.00 Ohnstad Twichell PC V00103 General & Admin. LERRDS Other Services / Legal Services \$127,488.50 790-7930-429.33-79 6/13/2019 296961 CH2M HILL ENGINEERS INC \$237,937.91 PROPERTY ACQUISITION MGMT V00210 CH2M HILL-LAND ACQUISITON **Other Services / Construction Management** \$237,937.91 790-7930-429.71-31 6/17/2019 22209 CITY OF FARGO-AUDITORS OFFICE -\$373,437.00 224-REFUND OF COURT DEPOS V01701 ND LAND PURCH-OUT OF TOWN Land / Easements -\$373.437.00 790-7950-429.33-05 6/13/2019 296993 HOUSTON-MOORE GROUP LLC \$178.50 SEAI PROJECT SERVICES CONSTRUCTN/BID SVCS WP28A V01624 6/13/2019 296993 HOUSTON-MOORE GROUP LLC \$1.016.13 COMPLIANCE OBSERVATION V01629 WORK COMPLIANCE OBSERV. Other Services / Engineering Services \$1,194.63

METRO FLOOD DIVERSION AUTHORITY Wednesday 10 July 2019										
Data Through Date:	Sunday, June	e 30, 2019	Sum	nmary of Expenses						
			EX	P-2019-06						
Account_Number Check Date Check Number Vendor_Name				Transaction Amount	Description	Project Number	Project_Description			
790-7952-429.33-05	6/13/2019	296993	HOUSTON-MOORE GROUP LLC	\$21,987.89	SERVICES DURING CONSTRUCT	V01623	CONSTRUCTN/BID SVCS WP43			
			Other Services / Engineering Services	\$21,987.89						
790-7990-429.33-25	7/4/2019	739	P CARD BMO	\$2,657.50	Ohnstad Twichell PC	V00102	General & Admin. WIK			
			Other Services / Legal Services	\$2,657.50						
790-7990-520.80-10	7/8/2019	JB06190026	CITY OF FARGO-AUDITORS OFFICE	\$3,519,000.00	6.1.2019 CFP DEBT PAYMENT	V02824	COF - CFP BOND PAYMENTS			
			Debt Service / Bond Principal	\$3,519,000.00						
790-7990-520.80-20	7/8/2019	JB06190026	CITY OF FARGO-AUDITORS OFFICE	\$1,420,470.00	6.1.2019 CFP DEBT PAYMENT	V02824	COF - CFP BOND PAYMENTS			
			Debt Service / Interest on Bonds	\$1,420,470.00						
790-7990-520.80-32	7/8/2019	JB06190026	CITY OF FARGO-AUDITORS OFFICE	\$300.00	6.1.2019 CFP DEBT PAYMENT	V02824	COF - CFP BOND PAYMENTS			
			Debt Service / Paying Agent & Trustee	\$300.00						
			Total Amount Invoiced this period	\$5,769,765.03						
				\$0.00	Less Paid Retainage					
				\$5,769,765.03	Total Less Paid Retainage					

FM Metropolitan Area Flood Risk Management Project Cumulative Vendor Payments Since Inception As of June 30, 2019

Vendors		Approved Contract/Invoice Amount		Liquidated		Outstanding Encumbrance	Purpose
CASS COUNTY JOINT WATER RESOUR	\$	222,995,271.79	\$	180,916,344.35	\$	42,078,927.44	
CH2M HILL ENGINEERS INC	\$	71,494,715.97	\$	49,542,340.19	\$	21,952,375.78	Program, Project, Construction and Land Management
ARMY CORP OF ENGINEERS	\$	53,159,000.00		53,159,000.00	\$		Local Share
HOUSTON-MOORE GROUP LLC	\$	49,802,262.02	\$	42,777,406.54	\$	7,024,855.48	Engineering Services
INDUSTRIAL BUILDERS INC	\$	48,010,165.37	\$	41,533,861.68	\$	6,476,303.69	Const - 2nd St North Pump Station Project and 2nd Street Floodwall
OUTV OF FAROO	φ.	40.004.004.00	•	40.004.004.00	_		Relocation, Accounting Svcs, and Bank
CITY OF FARGO	\$	18,604,021.29	\$	18,604,021.29	\$	-	Loan Advance DS Payments
SERVICES I	\$	17,605,821.19	\$	17,493,762.16	\$	112,059.03	Street Floodwall
OXBOW, CITY OF	\$	15,527,276.94	\$	15,147,483.12	\$	379,793.82	MOU Agreement
MEYER CONTRACTING INC	\$	12,149,874.79	\$	12,129,612.10	\$	20,262.69	Construction/Demolition Services
DORSEY & WHITNEY LLP	\$	6,950,979.57	\$	6,950,979.57	\$	-	Legal Services
ASHURST LLP	\$	6,715,133.70	\$	3,895,542.81	\$	2,819,590.89	PPP (P3) Legal Counsel
CASS COUNTY TREASURER	\$	5,708,430.43	\$	5,225,551.43	\$	482,879.00	Property Taxes and Bank Loan Advance DS Payments
JP MORGAN CHASE-LOCKBOX	_o	2 277 000 00	¢	2.746.626.72	d.	620 272 27	Financial Advisor
PROCES OHNSTAD TWICHELL PC	\$		\$	2,746,626.73	\$	630,373.27	ROE and Bonding Legal Fees
		3,159,982.42		3,159,982.42	\$	-	5 5
MINNESOTA DNR	\$	2,632,755.60	\$	2,632,755.60	\$	-	EIS Scoping
CENTURYLINK	\$	2,586,742.00	\$	2,586,742.00	\$	-	Utility Relocation
LANDWEHR CONSTRUCTION INC	\$	2,316,627.66	\$	2,305,622.16	\$	11,005.50	Const - In-Town Demolition Contracts
URS CORPORATION	\$	1,922,118.42	\$	1,805,670.90	\$	116,447.52	Engineering Services
KENNELLY & OKEEFFE	\$	1,729,110.56	\$	1,729,110.56	\$	-	Home Buyouts
HOUGH INCORPORATED	\$	1,639,524.33	\$	1,639,524.33	\$	-	Const - 2nd Street South Flood Control
REINER CONTRACTING INC CONSOLIDATED	\$	1,599,646.21	\$	1,599,646.21	\$	-	Management
COMMUNICATIONS	\$	1,063,096.11	\$	1,063,096.11	\$	-	Utility Relocation Electronic Data Mgmt and Record
ORACLE AMERICA, INC	\$	1,015,290.00	\$	306,856.00	\$	708,434.00	Storage System
TERRACON CONSULTING ENGINEERS	\$	909,149.49	\$	840,105.41	\$	69,044.08	Materials Testing
RILEY BROTHERS		007.074.00	_	007.074.00			Construction - County Roads 16 & 17
CONSTRUCTION	\$	807,871.82		807,871.82	\$	-	Realignment
XCEL ENERGY	\$,	\$	753,515.88	\$	-	Utility Relocation
MOORE ENGINEERING INC	\$	662,468.17	\$	662,468.17	\$	-	Engineering Services
US BANK	\$		\$	626,849.03	\$	-	Loan Advance DS Payments
DUCKS UNLIMITED	\$	587,180.00		587,180.00	\$	-	Wetland Mitigation Credits
HOUSTON ENGINEERING INC	\$	576,669.57	Ф	576,669.57	\$	-	Engineering Services
ERIK R JOHNSON & ASSOCIATES	\$	558,910.83	\$	557,078.03	\$	1,832.80	Legal Services Retention Projects - Engineering
RED RIVER BASIN COMMISSION	\$	500,000.00	\$	500,000.00	\$		Services
CROWN APPRAISALS INC	\$	500,000.00	\$	500,000.00	\$	-	Flowage Easements Valuation
HOFFMAN & MCNAMARA NURSERY&LAN	\$	486,502.29	\$	464,141.16	\$	22,361.13	Construction - Landscape
NORTHERN TITLE CO	\$	484,016.00	\$	484,016.00	\$	-	Land Purchases
AT & T	\$	461,031.30	\$	461,031.30	\$	-	Utility Relocation
SCHMIDT AND SONS		<u> </u>	e	· · · · · · · · · · · · · · · · · · ·	¢.	400 000 00	Ovhow Housing Releasting
CONSTRUCTION	\$	460,858.00	\$	351,178.00	\$	109,680.00	Oxbow Housing Relocation
BRAUN INTERTEC CORP FARGO MOORHEAD	\$	431,381.25	\$	372,643.04	\$	58,738.21	Quality Testing
METROPOLITAN	\$	368,858.35	\$	253,858.35	\$	115,000.00	Lidar Imaging
NDSU BUSINESS OFFICE	\$	344,145.00	\$	183,408.50	\$	160,736.50	Ag Risk Study Services
ACONEX (NORTH AMERICA) INC	\$	306,856.00	\$	306,856.00	\$	-	Storage System
BEAVER CREEK ARCHAEOLOGY	\$	291,990.00	\$	146,109.77	\$	145,880.23	Engineering Services

FM Metropolitan Area Flood Risk Management Project Cumulative Vendor Payments Since Inception As of June 30, 2019

Vendors		Approved tract/Invoice Amount		Liquidated		Outstanding Encumbrance	Purpose
702 COMMUNICATIONS	\$	266,892.07	\$	266,892.07	\$		Utility Relocation
SPRINT	\$	256,409.37	\$	256,409.37	\$	-	Utility Relocation
INC	\$	240,000.00	\$	183,813.50	\$	56,186.50	P3 Risk Advisory Services
BUFFALO-RED RIVER		·		<u></u>		·	Retention Projects - Engineering
WATERSHED DI	\$	221,568.00	\$	221,568.00	\$	-	Services
CASS RURAL WATER USERS DIST	\$	213,335.00	\$	213,335.00	\$	-	Utilities and Utility Relocation Oxbow MOU - Golf Course Consulting
ROBERT TRENT JONES	\$	200,000.00	\$	200,000.00	\$	_	Agreement
FREDRIKSON & BYRON, PA	\$	184,230.06	\$	184,230.06	\$	-	Lobbying Services
SPRINGSTED INCORPORATED	\$	178,010.15	\$	178,010.15	\$	-	Financial Advisor
S & S LANDSCAPING CO INC	\$	150,528.50	\$	31,123.00	\$	119,405.50	Construction - Landscape
PFM PUBLIC FINANCIAL	<u> </u>	100,020.00	_	01,120.00	_	110,100.00	20.10.100.00.1
MANAGEMEN GRAY PANNELL & WOODWARD	\$	146,460.00	\$	146,460.00	\$	-	Financial Advisor
LLP	\$	143,800.68	\$	143,800.68	\$	-	Legal Services
AT&T NETWORK OPERATIONS	\$	125,238.30	\$	125,238.30	\$		Utility Relocation
CENTURYLINK ASSET ACCOUNTING-B	\$	118,871.82	\$	118,871.82	\$	_	Utility Relocation
ENVENTIS	\$	115,685.62	\$	115,685.62	\$	-	Utility Relocation
UNITED STATES GEOLOGICAL	Ť	,	_	,	Ť		,
SURVE	\$	104,600.00	\$	104,600.00	\$	-	Stage Gage Installation
CASS COUNTY ELECTRIC-4100 32 A	\$	104,195.00	\$	97,995.00	\$	6,200.00	Utility Services / Relocation
EL ZAGAL TEMPLE HOLDING CO	\$	76,000.00		76,000.00		-	Easement Purchase for El Zagal Levee
HKA GLOBAL, INC	\$	74,353.00	\$	74,353.00	\$	-	Professional Services
GERSON LEHRMAN GROUP, INC.	\$	60,819.00	\$	60,819.00	\$		Legal Services
NIXON PEABODY LLC	\$		\$	60,000.00	\$	-	Legal Services
ADVANCED ENGINEERING INC	\$	50,000.00		50,000.00	\$	-	Public Outreach
IN SITU ENGINEERING	\$	47,973.00	\$	47,973.00	\$	-	Quality Testing
US GEOLOGICAL SURVEY	\$	46,920.00	\$	46,920.00	\$	-	Stage Gage Installation
WARNER & CO	\$	40,567.00	\$	40,567.00	\$	-	General Liability Insurance
MIDCONTINENT			•				
COMMUNICATIONS	\$	37,318.95	\$	37,318.95	\$	4 400 07	Utility Relocation
CPS HR CONSULTING CLAY COUNTY AUDITOR	\$	36,983.09 34,538.71	\$	32,793.22 34,538.71	\$	4,189.87	HR Consulting Property Tax, Home Buyout Demo
AMERICAN ENTERPRISES INC	\$	34,000.00	\$	34,000.00	\$		Test Pits
GEOKON INC	\$	33.815.36	\$	33.815.36	\$	_	Vibrating Wire Piezometer Equipment
COLDWELL BANKER	\$	33,066.02		33,066.02		-	Property Management Services
NAASTAD BROTHERS, INC	\$		\$	-	\$	30,856.40	Roadway Ditch Work
WESTERN AREA POWER		·			Ė	,	,
ADMINISTRAT	\$		\$	30,000.00	_	-	P3 Support Services
ND WATER USERS ASSOCIATN	\$		\$	25,000.00		-	Membership Dues
XCEL ENERGY-FARGO	\$	16,275.85		16,275.85		-	Utility Relocation
PRIMORIS AEVENIA INC MOORHEAD, CITY OF	\$	16,230.00 15,062.90	\$	16,230.00 15,062.90		-	Utility Relocation ROE Legal Fees
MAP SERVICE CENTER	\$	14,500.00	_	14,500.00		-	Permit fee
BRIGGS & MORGAN PA	\$	12,727.56	\$	12,727.56		-	Legal Services
PROSOURCE TECHNOLOGIES,				·			
INC	\$	8,324.94	\$	8,324.94	_	-	Vibrating Wire Piezometer Equipment
NEWMAN SIGNS INC	\$		\$	5,816.00	\$	-	Sinage
ONE	\$	3,575.00		3,575.00		-	Legal Services
MCKINZIE METRO APPRAISAL STUDIO 7 PRODUCTIONS	\$	3,200.00 3,170.00	\$	3,200.00 3,170.00	\$	-	Appraisal Services Video Productions
BUILDING & GROUNDS	φ	3,170.00	Φ	3,170.00	Φ	-	VIGEO FIDUUCIIOIIS
MANAGEMENT	\$	2,592.50	\$	2,592.50	\$	-	Lawn Mowing Services

FM Metropolitan Area Flood Risk Management Project Cumulative Vendor Payments Since Inception As of June 30, 2019

Vendors	d	Approved Contract/Invoice Amount		Liquidated		Outstanding Encumbrance	Purpose
SEIGEL COMMUNICATIONS		7					
SERVICE	\$	2,345.00	\$	2,345.00	\$	-	Public Outreach
BNSF RAILWAY CO	\$	2,325.00	\$	2,325.00	\$		Permits for In-Town Levee Projects
COUGAR TREE CARE INC	\$	2,300.00	\$	2,300.00	\$	-	Tree Removal
FORUM COMMUNICATIONS							_
(LEGALS)	\$	2,224.20	\$	2,224.20	\$	-	Advertising Services
FORUM COMMUNICATIONS							
(ADVERT)	\$	1,743.77	\$	1,743.77	\$	-	Advertising Services
NORTH DAKOTA TELEPHONE CO	\$	1,697.00	\$	1,697.00	\$	_	Communication
ERBERT & GERBERTS SUBS	\$	1,232.29	\$	1,232.29	\$	-	lunches for the task force meetings
HUBER, STEVE	\$	1.056.43	\$	1.056.43	\$	-	Home Buyouts
	_	.,555.10	_	.,000.10	Ť		SEEDING, ROAD REPAIR, DUST
WARREN TOWNSHIP	\$	1,023.72	\$	1,023.72	\$	-	CONTROL
DEDT OF MATURAL DECOUR	•	1 000 00	·	1 000 00			DND David Orfate David Application From
DEPT OF NATURAL RESOUR	\$	1,000.00	\$	1,000.00	\$	•	DNR Dam Safety Permit Application Fee
TRIO ENVIRONMENTAL CONSULTING	\$	747.60	\$	747.60	\$	_	Asbestos and LBP Testing - Home Buyouts
NDSU-DINING-STORE 685	\$	701.75	\$	701.75	\$		Meeting Incidentals
RED RIVER TITLE SERVICES INC	\$	675.00	\$	675.00	\$		9
HEARTLAND SEEDS, INC.	\$	600.00	\$	600.00	\$		Abstract Updates Lawn Mowing Services
· ·					Ŀ		•
BNSF RAILWAY COMPANY	\$	600.00	\$	600.00	\$	-	MOU Agreement
CIVIL DESIGN INC	\$	595.00	\$	595.00	\$	-	MOU Agreement
RED RIVER VALLEY COOPERATIVE A	\$	536.96	\$	536.96	\$		Flootricity Home Buyeute
FERRELLGAS	\$	496.00	\$	496.00	\$	-	Electricity - Home Buyouts Propane - Home Buyouts
BROKERAGE PRINTING	,		\$	496.00	-	-	Custom Printed Forms
	\$	473.33	٠		\$	-	
DAWSON INSURANCE AGENCY	\$	388.52	\$	388.52	\$	-	Property Insurance - Home Buyouts
KOCHMANN, CARTER GALLAGHER BENEFIT SERVICES	\$	315.00	\$	315.00	\$	-	Lawn Mowing Services
INC	\$	250.00	\$	250.00	\$	_	Job Description Review
DONS PLUMBING	\$	240.00	\$	240.00	\$		Winterize - Home Buyouts
DONO! LOWING	Ψ	240.00	Ψ	240.00	Ψ	•	Williams - Home Duyouts
HARWOOD TOWNSHIP, CASS, ND	\$	208.91	\$	208.91	\$	-	Township Meeting Expenses
WALMART STORE #4352	\$	161.97	\$	161.97	\$	-	Meeting Incidentals
CURTS LOCK & KEY SERVICE INC	\$	138.10	\$	138.10	\$	-	Service Call - Home Buyouts
GOOGLE LOVEINTHEOVEN	\$	116.00	\$	116.00	\$	-	Meeting Incidentals
LANE, BARRET	\$	108.77	\$	108.77	\$	-	Lodging Expense
FEDERAL EXPRESS	-		-		Ė		0 0 1 2 2 2
CORPORATION	\$	71.89	\$	71.89	\$	-	Postage
Grand Total	\$	565,530,981.41	\$	481,817,562.08	\$	83,713,419.33	

FM Metropolitan Area Flood Risk Management Project Lands Expense - Life To Date As of June 30, 2019

Property Address Commercial Relocations - Fargo Park East Apartments - 1 2nd St S Howard Johnson - 301 3rd Ave N Fargo Public School District - 419 3rd St N Mid America Steel - NP Ave, North Case Plaza - 117 NP Ave N Shakey's Pizza - DFI AP LLC - 203 4th Ave N Home Buyouts - Fargo 1322 Elm St N 1326 Elm St N 1341 N Oak St 1330 Elm St N	6/23/2015 11/2/2015 3/16/2016 6/21/2016 1/12/2017 3/21/2017	9,240,246.10 3,266,079.60 1,903,475.78 437,371.41 250,449.12 1,002,367.69	Deposit	708,126.94 3,752,607.61 6,469,727.55	- (1,100.00)	9,948,373.04
Park East Apartments - 1 2nd St S Howard Johnson - 301 3rd Ave N Fargo Public School District - 419 3rd St N Mid America Steel - NP Ave, North Case Plaza - 117 NP Ave N Shakey's Pizza - DFI AP LLC - 203 4th Ave N Home Buyouts - Fargo 1322 Elm St N 1326 Elm St N 1341 N Oak St	11/2/2015 3/16/2016 6/21/2016 1/12/2017 3/21/2017	3,266,079.60 1,903,475.78 437,371.41 250,449.12	- - -	3,752,607.61		
Howard Johnson - 301 3rd Ave N Fargo Public School District - 419 3rd St N Mid America Steel - NP Ave, North Case Plaza - 117 NP Ave N Shakey's Pizza - DFI AP LLC - 203 4th Ave N Home Buyouts - Fargo 1322 Elm St N 1326 Elm St N 1341 N Oak St	11/2/2015 3/16/2016 6/21/2016 1/12/2017 3/21/2017	3,266,079.60 1,903,475.78 437,371.41 250,449.12	- - -	3,752,607.61		
Fargo Public School District - 419 3rd St N Mid America Steel - NP Ave, North Case Plaza - 117 NP Ave N Shakey's Pizza - DFI AP LLC - 203 4th Ave N Home Buyouts - Fargo 1322 Elm St N 1326 Elm St N 1341 N Oak St	3/16/2016 6/21/2016 1/12/2017 3/21/2017	1,903,475.78 437,371.41 250,449.12	-			7,017,587.21
Mid America Steel - NP Ave, North Case Plaza - 117 NP Ave N Shakey's Pizza - DFI AP LLC - 203 4th Ave N Home Buyouts - Fargo 1322 Elm St N 1326 Elm St N 1341 N Oak St	6/21/2016 1/12/2017 3/21/2017 11/19/2014	437,371.41 250,449.12	-		- '	8,373,203.33
Shakey's Pizza - DFI AP LLC - 203 4th Ave N Home Buyouts - Fargo 1322 Elm St N 1326 Elm St N 1341 N Oak St	3/21/2017			5,370,000.00	-	5,807,371.41
Home Buyouts - Fargo 1322 Elm St N 1326 Elm St N 1341 N Oak St	11/19/2014	1,002,367.69	-	-	-	250,449.12
1322 Elm St N 1326 Elm St N 1341 N Oak St			-	-	-	1,002,367.69
1326 Elm St N 1341 N Oak St						
1341 N Oak St	12/22/2014	347,270.27	-	47,168.14	-	394,438.41
	12/23/2014	230,196.41	-	8,001.02	-	238,197.43
1330 Elm St N	1/29/2015	309,888.24	-	78,889.24	-	388,777.48
	2/12/2015	229,982.44	-	62,362.63	-	292,345.07
18 North Terrace N	4/2/2015	129,698.25	-	44,688.72	-	174,386.97
1318 Elm St N	5/29/2015	229,012.67	-	55,452.01	-	284,464.68
724 North River Road	6/8/2015	194,457.83	-	35,615.30	-	230,073.13
1333 Oak Street N	6/24/2015	238,513.23	-	5,249.00	-	243,762.23
26 North Terrace N	9/11/2015	138,619.58	-	12,620.00	-	151,239.58
16 North Terrace N 24 North Terrace N	9/24/2015	227,987.50	-	96,717.14	-	324,704.64
	11/25/2015	182,437.38	-	29,269.60	-	211,706.98
1314 Elm Street N	12/18/2015	225,800.09	-	42,025.00	-	267,825.09
12 North Terrace N 1313 Elm Street N	2/9/2016 1/23/2017	10,191.00 350,000.00	-	3,360.00	-	10,191.00 353,360.00
	1/23/2017	350,000.00	-	3,360.00	-	353,360.00
Home Buyouts - Moorhead 387 170th Ave SW	11/1/2012	201 000 01			(8.440.00)	273,369.91
16678 3rd St S	11/1/2013	281,809.91 214,000.00	-	84,060.80	(8,440.00)	298,060.80
Home Buyouts - Oxbow						
105 Oxbow Drive	11/28/2012	216,651.85	_	-	(181,249.54)	35,402.31
744 Riverbend Rd	12/3/2012	343,828.30	-	2,435.00	- '	346,263.30
121 Oxbow Drive	7/31/2013	375,581.20	_	-	(186,918.33)	188,662.87
333 Schnell Drive	9/20/2013	104,087.79			(100,910.55)	104,087.79
346 Schnell Drive	2/13/2014	512,970.73		7,200.00	-	520,170.73
345 Schnell Drive	10/24/2014	478,702.98	_	6,869.44	_	485,572.42
336 Schnell Drive	1/29/2015	310,888.51	-	185,620.00	-	496,508.51
5059 Makenzie Circle	5/21/2015	2,698,226.97	-	10,549.70	-	2,708,776.67
357 Schnell Dr / 760 River Bend Rd	6/18/2015	466,720.80	-	176,524.79	-	643,245.59
349 Schnell Dr / 761 River Bend Rd	6/26/2015	306,725.20	-	309,992.53	-	616,717.73
748 Riverbend Rd / 755 River Bend Rd	9/1/2015	480,783.92	-	205,699.82	-	686,483.74
361 Schnell Dr / 764 River Bend Rd	9/2/2015	490,091.32	-	267,757.65	-	757,848.97
752 Riverbend Rd / 768 River Bend Rd	9/4/2015	469,078.13	-	507,103.56	-	976,181.69
353 Schnell Dr / 772 River Bend Rd	9/11/2015	494,342.87	-	312,212.95	-	806,555.82
SE 1/4-23-137-49 & NW 1/4 SW 1/4 24-137-49 - Heitman	9/30/2015	1,328,151.00	-	-	-	1,328,151.00
350 Schnell Dr / 769 River Bend Rd	12/15/2015	491,024.01	-	279,237.35	-	770,261.36
365 Schnell Drive	1/7/2016	125,077.88	-			125,077.88
852, 856, 860, & 864 Riverbend Rd	1/11/2016	1,222,608.19	-	10,891.60		1,233,499.79
334 Schnell Dr / 751 River Bend Rd	1/15/2016	321,089.77	-	284,349.88	-	605,439.65
749 Riverbend Rd / 433 Trent Jones Dr	2/1/2016	598,885.43	-	469,875.64	-	1,068,761.07
326 Schnell Drive	2/19/2016	326,842.17	-	225,073.09	-	551,915.26
309 Schnell Dr / 325 Trent Jones Dr	5/12/2016	539,895.97	-	574,412.28	-	1,114,308.25
810 Riverbend Rd / 787 River Bend Rd	6/6/2016	672,125.84	-	640,625.43	-	1,312,751.27
833 Riverbend Rd / 446 Trent Jones Dr	7/14/2016	801,671.69	-	590,292.66	-	1,391,964.35
328 Schnell Dr / 347 Trent Jones Dr 839 Riverbend Road	7/14/2016	320,803.64	-	329,117.70	-	649,921.34
332 Schnell Dr / 335 Trent Jones Dr	7/20/2016	1,775,311.60 328,639.47	-	10,631.50 356,643.81	-	1,785,943.10 685,283.28
317 Schnell Dr / 409 Trent Jones Dr	8/2/2016 9/7/2016	548,393.52	-	558,413.52	-	
330 Schnell Drive			-		-	1,106,807.04
329 Schnell Dr / 417 Trent Jones Dr	10/4/2016	328,134.82 549,277.00	-	125,072.50 499,811.00	-	453,207.32
321 Schnell Dr / 410 Trent Jones Dr	10/4/2016		-		-	1,049,088.00
813 Riverbend Rd / 449 Trent Jones Dr	10/7/2016	471,534.69 660,997.62	-	514,952.53	-	986,487.22
325 Schnell Drive / 426 Trent Jones Dr	10/14/2016 11/3/2016	403,498.66	-	797,937.65 402,935.97	-	1,458,935.27 806,434.63
844 Riverbend Road	11/11/2016	716,599.40		15,118.84	-	731,718.24
828 Riverbend Rd	11/30/2016	955,928.53	_	-	-	955,928.53
341 Schnell Dr / 343 Trent Jones Dr	12/8/2016	480,921.52	-	673,954.16	-	1,154,875.68
840 Riverbend Rd / 442 Trent Jones Dr	12/21/2016	547,075.19	-	423,662.02	-	970,737.21
816 Riverbend Rd / 441 Trent Jones Dr	12/27/2016	567,413.07	-	338,694.70	-	906,107.77
821 Riverbend Rd / 438 Trent Jones Dr	1/13/2017	580,617.35	-	331,100.87	-	911,718.22
805 Riverbend Rd / 776 River Bend Rd	2/10/2017	508,203.01	-	395,757.84	-	903,960.85
808 Riverbend Road / 254 South Schnell Dr	2/24/2017	713,814.95	_	533,475.96	_	1,247,290.91
338 Schnell Dr / 775 River Bend Rd	2/28/2017	560,402.15	-	407,961.34	-	968,363.49
313 Schnell Drive/ 413 Trent Jones Dr	4/7/2017	389,370.50	-	357,043.95	-	746,414.45
809 Riverbend Rd	5/3/2017	112,304.99	-	-	-	112,304.99
337 Schnell Dr / 353 Trent Jones Dr	5/17/2017	456,146.62	-	524,447.89	-	980,594.51
829 Riverbend Rd / 788 River Bend Rd	7/7/2017	1,056,438.13	-	1,383,489.59	-	2,439,927.72
848 Riverbend Rd / 783 River Bend Rd	7/27/2017	781,361.81	-	1,410,330.68	-	2,191,692.49
817 Riverbend Road / 421 Trent Jones Dr	7/18/2017	445,728.05	-	465,264.50	-	910,992.55
843 Riverbend Rd / 445 Trent Jones Dr	9/21/2017	978,292.23	-	1,207,474.57	-	2,185,766.80

FM Metropolitan Area Flood Risk Management Project Lands Expense - Life To Date As of June 30, 2019

	Purchase	Purchase	Earnest	Relocation	Sale	
Property Address	Date	Price	Deposit	Assistance	Proceeds	Total
477 Oxbow Drive - OIN 9614 - Henry & Suzanne Mertz	10/27/2017	25,020.58	-	-	-	25,020.58
354 &358 Schnell Drive	12/6/2018	199,512.06	-	-	-	199,512.06
872 Riverbend Rd 869 Riverbend Rd	10/17/2018	14,329.43	-	-	-	14,329.43
873 Riverbend Rd	10/17/2018	13,029.43	-	-	-	13,029.43
675 Nivelbella Na	10/17/2018	13,029.43	-	-	-	13,029.43
Home Buyouts - Hickson	-					
17495 52nd St SE	4/28/2015	785,747.66	-	27,604.74	-	813,352.40
4985 and 4989 Klitzke Drive, Pleasant Twp	7/20/2016	245,926.71	-	92,817.44	-	338,744.15
Home Buyouts - Horace	_					
2914 124th Ave S	12/29/2016	50,981.00	_	-	_	50,981.00
17471 49th St SE - Campbell - OIN 9403	2/16/2017	883,581.00	-	154,196.55	-	1,037,777.55
17465 49th St SE - Campbell - OIN 9411	2/21/2017	828,561.00	-	190,389.56	-	1,018,950.56
17474 52nd St SE - Leher - OIN 1889/1990/2182	7/11/2017	909,905.00	-	5,482.81	-	915,387.81
17449 50th Street SE - Scott Young	9/1/2017	398,936.66	-	-	-	398,936.66
4848 CR 81 S, Horace, ND _ OIN 9405	9/15/2017	451,185.00	-	36,153.08	-	487,338.08
17568 Pfiffer Drive - OIN 9387	3/6/2018	505,925.70	-	3,590.00	-	509,515.70
15-0000-02690-010 & 15-0000-02690-020 - Cossette _ OIN 229 & 230	11/29/2017	2,433,020.59	-	-	-	2,433,020.59
5021 171st Ave. Southeast, Horace, ND OIN 1955	12/18/2017	248,677.89	-	-	-	248,677.89
17554 Pfiffer Drive _OIN 9382	1/14/2019	505,498.26	-	101,579.21	-	607,077.47
Home Buyouts - Argusville	-					
2351 173rd Ave SE - Johnson - OIN 1222	2/6/2017	215,030.91	-	6,912.57	-	221,943.48
Easements - Fargo						
Part of Lot 5 El Zagal Park	10/9/2014	76,000.00	_	-	-	76,000.00
72 2nd St N - Bortnem	4/13/2016	37,020.00	_	-	_	37,020.00
Oak Terrace Condos - 2 N Terrace N	3/30/2016	5,588.00	-	-	-	5,588.00
Fercho Family Farms,	3/25/2015	50,000.00	_	-	_	50,000.00
Part of Lot 3 Block 4 R2 Urban Renewal Addition	3/15/2018	336,108.00				336,108.00
Easements - Hickson						
Hickson Village Lot 8 BLK 11	5/11/2016	500.00				500.00
Easements - Oxbow						
Oxbow Parcel 57-0000-10356-070 - Pearson	10/13/2014	55,500.00	-	_	-	55,500.00
Easements - Diversion Inlet Control Structure						
15-0000-02690-020 - Cossette	6/1/2016					
64-0000-02730-000 - Sauvageau	6/1/2016	1,113,101.57	-	-	-	1,113,101.57
64-0000-027400-000 - Duboard	9/15/2016	177,399.29	-	-	-	177,399.29
64-0000-02700-010 - Rheault	1/31/2017	2,243.06	_	-	_	2,243.06
15-141-49 NW1/4 160.00 AC **12-31-98 COMB FRM 44-0000-00580-000 &	1/01/2011	2,240.00				2,240.00
44-0000-00570-000 - Larson Trust (Nygren)	6/20/2017	32,340.00	-	-	-	32,340.00
Southwest corner of County Road 17 S and 112th Avenue S (comdemnation) -						
SAUVAGEAU LIFE EST.		-	-	-	-	-
16835 47 ST SE - Buster Farms LLLP		1,755.00	-	-	-	1,755.00
Easements - Piezometer	-					
67-0000-12719-010 - Adams - OIN-1201	3/13/2017	1,500.00	-	-	-	1,500.00
Easements - Minesota	-					
Askegaard Hope Partnership	10/14/2016	1,542,370.79	-	-	-	1,542,370.79
Farmland Purchases	_					
SE 1/4 11-140-50 (Raymond Twp, ND) - Ueland	1/20/2014	959,840.00	-	-	-	959,840.00
2 Tracts in the E 1/2-2-137-49 - Sorby/Maier	1/24/2014	1,636,230.00	-	-	-	1,636,230.00
3 Tracts NW1/4 1-140-50, NW1/4 11-140-50, & S1/2 25-141-50 - Rust (OINs						
0511,0512,0880,0897)	2/18/2014	3,458,980.70	-	-	-	3,458,980.70
11-140-50 NE1/4 (Raymond Twp) - Diekrager	4/15/2014	991,128.19	-	-	-	991,128.19
NW 1/4 36-141-50 - Monson	5/7/2014	943,560.05	-	-	-	943,560.05
W 1/2 SE 1/4 SW 1/4 & SW 1/4 SW 1/4 2-137-49 - Gorder	5/13/2014	321,386.00	-	-	-	321,386.00
SW 1/4-11-140-50 - Hoglund	7/21/2014	989,706.03	-	-	-	989,706.03
NW 1/4 14-140-50 - Hoglund	10/23/2014	948,782.22	-	-	-	948,782.22
SW 1/4 2-140-50 -Rust	10/29/2014	955,901.00	-	-	-	955,901.00
2-140-50 S 1/2 of NW 1/4 & Lot 4A - Pile	3/4/2015	594,108.00	-	-	-	594,108.00
Fercho Family Farms,	3/25/2015	464,600.00	-	-	-	464,600.00
W 1/2 NW 1/4 2-141-49 - Heiden	4/24/2015	433,409.00	-	-	-	433,409.00
(Raymond Twp) - Subdivision: Part of 23-140-50, 155.82 acres - Henke (Raymond Twp) - Subdivision: Part of Sec. 23., Less Gust Sub and Jason Sub	6/17/2015	857,144.00	-	-	-	857,144.00
T140N R50W - Henke	6/17/2015	339,071.00	-	-	-	339,071.00
15-141-49 NW1/4 160.00 AC **12-31-98 COMB FRM 44-0000-00580-000 & 44-0000-00570-000 - Larson Trust (Nygren)	6/20/2017	291,840.00	_	_	_	291,840.00
64-0000-02720-000 - Ulstad (Condemnation)	11/10/2016	1,221,931.50	-	-	-	1,221,931.50
Peter Biegler, Jr - OIN 9748	7/17/2017	250,185.00	-	3,175.00	-	253,360.00
19-141-49 NE 1/4 A 160.00 - Schoenberg Farms	7/18/2017	3,470,167.12	<u>-</u>	-	-	3,470,167.12

FM Metropolitan Area Flood Risk Management Project Lands Expense - Life To Date As of June 30, 2019

Property Address	Purchase Date	Purchase Price	Earnest Deposit	Relocation Assistance	Sale Proceeds	Total
SHEY RIV - Chose		60.128.07		Assistance		60.128.07
	7/28/2017 8/1/2017		-	-	-	,
W 1/2d 1/2 10-141-49 & NW 1/4 10-141-49 - Larson Family Farm Trust S1/2 W1/2 NW1/4 - Conyers	8/1/2017	1,402,847.99 33,150.00	-	-	-	1,402,847.99 33,150.00
27th St SE, between 169th Ave SE and I-29 - Nelson	8/3/2017		-	-	-	
Meridian, Cass County, ND - Heiden Family, LLLP		1,024,189.50	-	-	-	1,024,189.50
2368 173rd Ave SE & Rural Land Part of SE1/4 35-142-49, Wiser, ND - Kevin &	8/4/2017	1,326,882.11	-	-	-	1,326,882.11
2300 17310 Ave 3E & Rufai Land Part of 3E 174 33-142-49, Wiser, ND - Revin & Pamela Heiden	8/4/2017	614,439.02			_	614,439.02
20-141-49 SW 1/4 A 160.00 - Lloyd & Alice Amundson	8/9/2017	123,563.38		_		123,563.38
5251 174 1/2 Ave SE, Pleasant Township, ND 58047	8/18/2017	254,354.28		_		254,354.28
35-142-49 SW 1/4 A 160.00 - Burley OIN 1218	8/31/2017	167,091.47	-	•	•	167,091.47
S-1/2 of N1/2 of Section 36-142-49, Wayne & Gary Ohnstad OIN 1223	12/13/2017	200,135.00	_	_	_	200,135.00
2-141-49 S 1/2 OF NE 1/4 & N 1/2 OF SE 1/4	12/13/2017	251,668.74	-	•	•	251,668.74
County Rd 32 between 167th Ave SE and 169th Ave SE, 25-141-50 NE 1/4	1/19/2018	831.853.08	-	•	•	831.853.08
County Rd 32 between 167th Ave SE and 169th Ave SE, 30-141-50 NW 1/4	3/23/2018	831,535.25	-	•	•	831,535.25
NE 1/4 Section 14 Township 140 North of Range 50 West of 5th Principle	3/23/2010	031,333.23		•	•	031,333.20
Meridian LESS the East 85 feet of said NE Quarter	2/22/2018	707,530.88	_	_	_	707,530.88
East Half (E1/2), Section 3 Township 141 North, Range 49 West	5/18/2017	733,126.76	_	_	_	733,126.76
NE Quarter of NE Quarter of Section 33 Township 138 North of Range 49	1/7/2019	587,650.00	_	_	_	587,650.00
	11112010	001,000.00				001,000.00
Land Purchases					(=00.440.44)	
Hayden Heights Land, West Fargo ND	10/12/2012	484,016.00	-	-	(730,148.14)	(246,132.14
Lot 4, Block 4, ND R-2 Urban Renewal Addition, Fargo ND - Professional						
Associates	5/14/2015	39,900.00	-	-	-	39,900.00
BNSF Railway Company	10/28/2015	27,000.00	-	-	-	27,000.00
City of Fargo - OIN 2366 & OIN 2367	3/9/2017	1,022,533.30	-	-	-	1,022,533.30
Edwin and Margaret Ployhart OIN 8852	4/5/2017	5,121.18	-	-	-	5,121.18
Arthur Mathison RT OIN 1994	5/19/2017	750.00	-	-	-	750.00
Ideal Ag Corp OIN 9789 / 9790	5/25/2017	30,120.68	-	-	-	30,120.68
OIN 1195 / 1196 - Mark Thorson	9/15/2017	203,678.32	-	-	-	203,678.32
Block 1 W. Shorr Subdivision of Eagle Township (Lots						
1,2,3,4,5,10,11,12,13,14,15,16)	2/28/2019	3,395,663.23	-	-	-	3,395,663.23
NE Quarter of section 28 in Township 138 North of Range 49 West of the 5th						
Principle Meridian less the South 67 feet of the North 100 feet of the NE Quarter of						
section 28 Township 138 North of Range 49 West of 5th Principle Meridian,						
Auditors Lot 1 and East 33 feet	1/10/2019	2,158,545.00	-	-	-	2,158,545.00
Auditor's Lots 2, 3, 5 of the Southeast Quarter of Section 34, Township 138 North						
of Range 49 West	12/8/2018	724,254.52	-	-	-	724,254.52
The West One Half of the Southwest Quarter of the Southwest Quarter of Section						
Nine, Township 137, Range 49 West of the 5th Principle Meridian	1/8/2019	200,120.00	-	-	-	200,120.00
Southwest Quarter of Section 2 Township 141 North Range 49 West of the 5th	0/10/0010					
Principle Meridian	2/13/2019	336,646.65	-	-	-	336,646.65

2/25/2019

5/30/2019

825,430.39

8,072.00

Southeast Quarter of Section 27, Township 140 North Range 50
Railroad Outlot #3 situated in Sections 6 and 7, Township 139 North of Range 48
West of the 5th Principal Meridian

 98,952,406.17
 34,657,858.12
 (1,107,856.01)
 132,502,408.28

 (32,000.00)
 (32,000.00)
 Property Management Expense
 2,098,734.49

Grand Total \$ 134,601,142.77

825,430.39

8,072.00

FM Metropolitan Area Flood Risk Management Project In-Town Levee Work as of June 30, 2019

Vcode #	Vendor Name	Descriptions	С	ontract Amount	Amount Paid
V02801	Industrial Builders	WP42.A2 - 2nd Street North Pump Station	\$	8,696,548.46	\$ 8,696,548.46
V02802	Terracon Consulting	WP-42 (In Town Levees) Materials Testing	\$	909,149.49	\$ 840,105.41
V02803	Consolidated Communications	2nd Street Utility Relocation	\$	1,178,781.73	\$ 1,178,781.73
V02804	702 Communications	2nd Street Utility Relocation WP-42A.1/A.3 - 4th St Pump Station & Gatewell and 2nd St	\$	266,892.07	\$ 266,892.07
V02805	ICS	Floodwall S	\$	17,612,237.19	\$ 17,500,178.16
V02806	HMG	WP42 - Services During Construction	\$	6,130,655.82	\$ 5,501,483.40
V02807	CCJWRD	In-Town Levee Work	\$	5,886,140.36	\$ 5,886,140.36
V02808	City of Fargo	Relocation of fiber optic along 2nd Street North	\$	397,906.52	\$ 397,906.52
V02809	AT & T	2nd Street Utility Relocation	\$	586,269.60	\$ 586,269.60
V02811	Xcel Energy	2nd Street & 4th Street Utility Relocations	\$	769,791.73	\$ 769,791.73
V02812	Industrial Builders	WP-42F.1S - 2nd Street North Floodwall, South of Pump Station	\$	16,720,591.15	\$ 16,720,591.15
V02813	Landwehr Construction	Park East Apartments Demolition	\$	1,169,651.74	\$ 1,169,651.74
V02814	Primoris Aevenia	2nd Street Utility Relocation	\$	16,230.00	\$ 16,230.00
V02815	Centurylink Communications	2nd Street Utility Relocation	\$	2,660,937.92	\$ 2,660,937.92
V02816	Landwehr Construction	WP-42C.1 - In-Town Levees 2nd Street/Downtown Area Demo	\$	907,999.08	\$ 907,999.08
V02817	Reiner Contracting, Inc	WP-42H.2 - El Zagal Area Flood Risk Management	\$	1,599,646.21	\$ 1,599,646.21
V02818	Industrial Builders	WP-42I.1 - Mickelson Levee Extension	\$	738,880.50	\$ 738,880.50
V02819	Industrial Builders	WP42F.1N - 2nd Street North	\$	13,362,906.82	\$ 13,362,906.82
V02820	CH2M Hill	WP42 - Construction Management Services	\$	851,775.30	\$ 851,775.30
V02821	Hough Incorporated	WP42F.2 - 2nd Street South	\$	1,639,524.33	\$ 1,639,524.33
V02822	City of Fargo Hoffman & McNamara Nursery	COF - 2016 O&M on Lifts	\$	76,434.40	\$ 76,434.40
V02823	& Lan	WP-42G General Landscaping and Planting	\$	486,502.29	\$ 464,141.16
V02824	City of Fargo	COF – In-Town Flood Protection Debt Payments	\$	11,236,420.00	\$ 11,236,420.00
V01703	Various	In-Town Property Purchases	\$	39,439,841.73	\$ 38,193,355.71
V02825	Industrial Builders	WP-42E - 2nd Street South and Main Avenue Flood Mitigation	\$	8,493,563.44	\$ 2,017,259.75
V05401	City of Fargo	FM15F2 - Harwood, Hackberry & River Drive - Demo/ Levee	\$	749,375.28	\$ 749,375.28
V05402	City of Fargo	FM15K1 - Rosewood Addition - Demo/Levee/Floodwall	\$	2,622,612.82	\$ 2,622,612.82
V05403	City of Fargo	HD18A1 - Oakcreek, Copperfield & University - Demo	\$	95,083.25	\$ 95,083.25
			\$	145,302,349.23	\$ 136,746,922.86

Fargo-Moorhead Metropolitan Area Flood Risk Management Project State Water Commission Funds Reimbursement Worksheet Fargo Flood Control Project Costs - HB1020 & SB2020

Time Period for This Request: May 1, 2019 - May 31, 2019 - OHB Related Costs

Drawdown Request No: 91	
Requested Amount:	\$ 88,136.44
Total Funds Expended This Period:	176,272.87
SB 2020 Matching Requirements	50%
Total Funds Requested at 50% Match	88,136.44
Total Funds Requested:	88,136.44

TATE AID SUMMARY: Jammary of State Funds Appropriated			
Appropriations from 2009 Legislative Session		\$	45,000,000
Appropriations from 2011 Legislative Session		Ф	30,000,000
Appropriations from 2013 Legislative Session			100,000,000
Appropriations from 2015 Legislative Session			69,000,000
Appropriations from 2015 Legislative Session - Interior Flood Control			60,000,000
Appropriations from 2017 Legislative Session			66,500,000
Anticipated appropriations to be funded in 2019 Legislative Session	66,500,000		00,300,000
Anticipated appropriations to be funded in 2011 Legislative Session Anticipated appropriations to be funded in 2021 Legislative Session	66,500,000		
Anticipated appropriations to be funded in 2021 Legislative Session Anticipated appropriations to be funded in 2023 Legislative Session	66,500,000		
otal State Funds	199,500,000		370,500,000
Less: Payment #1 through #35 - City of Fargo	177,300,000		(55,510,209.00)
Less: Payment #1 - Cass County			(136,039.36)
Less: Payment #1 through #7 - Interior Flood Control			(60,000,000.00)
Less: Payment #1 through #28 - FM Diversion Authority			(38,049,107.00)
Less: Payment #29 through #75 - FM Metro Area Flood Risk Management P	roject		(93,470,290.00)
Less: Payment #76 - FM Metro Area Flood Risk Management Project	roject		(433,312.97)
Less: Payment #77 - FM Metro Area Flood Risk Management Project			(11,892.35)
Less: Payment #78 - FM Metro Area Flood Risk Management Project			(244,521.99)
Less: Payment #79 - FM Metro Area Flood Risk Management Project			(255,691.15)
Less: Payment #80 - FM Metro Area Flood Risk Management Project			(121,908.95)
Less: Payment #81 - FM Metro Area Flood Risk Management Project			(105,433.98)
Less: Payment #82 - FM Metro Area Flood Risk Management Project			(135, 130.77)
Less: Payment #83 - FM Metro Area Flood Risk Management Project			(13,901.70)
Less: Payment #84 - FM Metro Area Flood Risk Management Project			(558,592.20)
Less: Payment #85 - FM Metro Area Flood Risk Management Project			(229,746.00)
Less: Payment #86 - FM Metro Area Flood Risk Management Project			(6,421,825.21)
Less: Payment #87 - FM Metro Area Flood Risk Management Project			(59,863.29)
Less: Payment #88 - FM Metro Area Flood Risk Management Project			(6,650,000.00)
Less: Payment #89 - FM Metro Area Flood Risk Management Project			(973,992.33)
Less: Payment #90 - FM Metro Area Flood Risk Management Project			(1,294,793.15)
Less: Payment #91 - FM Metro Area Flood Risk Management Project			(88,136.44)
otal Funds Reimbursed			(264,764,387.84)
otal State Fund Balances Remaining			105,735,612.17

atching Funds Expended To Date - FM Metro Area Flood Risk Management Project	\$ 83,170,212
Less: Match Used on Payment #1 through #35 - City of Fargo	(41,506,620)
Less: Match used on Payment #1 - Cass County	(136,039)
Less: Match Used on Payment #1-28 - FM Diversion Authority	(11,052,710)
Less: Match Used on Payment #29 - 75 - FM Metro Area Flood Risk Management Project	(22,172,839)
Less: Match Used on Payment #82 - FM Diversion Authority	(135, 131)
Less: Match Used on Payment #83 - FM Diversion Authority	(13,902)
Less: Match Used on Payment #84 - FM Diversion Authority	(558,592)
Less: Match Used on Payment #85 - FM Diversion Authority	(229,746)
Less: Match Used on Payment #86 - FM Diversion Authority	(6,421,825)
Less: Match Used on Payment #87 - FM Diversion Authority	(59,863)
Less: Match Used on Payment #89 - FM Diversion Authority	(527, 365)
Less: Match Used on Payment #90 - FM Diversion Authority	(355,580)



PMC Financial Report

July 24, 2019

Schedule Budget Categories	Program Budget (2018\$)	Actual Cost to Date As of: 06/30/2019	Remaining Program Budget
DIVERSION CHANNEL & ASSOC.	\$978,568,488	\$14,939,584	\$963,628,904
SOUTHERN EMBANKMENT & ASSOC.	\$585,518,200	\$53,421,354	\$532,096,846
OTHER MITIGATION PROJECTS	\$42,826,944	\$24,433,091	\$18,393,853
IN-TOWN FLOOD PROTECTION	\$240,257,128	\$88,356,056	\$151,901,072
ENA BLING WORK / OTHER	\$1,148,308	\$1,139,674	\$8,634
LAND ACQUISITION & MITIGATION	\$465,813,064	\$190,165,136	\$275,647,928
ENGINEERING & DESIGN FEES	\$58,133,684	\$40,017,891	\$18,115,793
PROGRAM MANAGEMENT / LEGAL / FINANCIAL / PROCUREMENT	\$126,946,427	\$56,430,533	\$70,515,894
CONTINGENCY	\$255,649,296	\$0	\$255,649,296
Report Totals	\$2,754,861,538	\$468,903,319	\$2,285,958,219

PROGRAM FINANCING COSTS \$18,004,858

OUTSTANDING ACCOUNTS PAYABLE -\$5,090,615

Actual Expenditure to Date \$481,817,562

Sahadula Dudgat Catagorias	Program Budget	Actual Cost to	Remaining
Schedule Budget Categories	(2018\$)	Date	Program Budget
Diversion Channel & Assoc. Infrastructure	\$978,568,488	\$14,939,584	\$963,628,904
Management, Legal, Financial, Procurement	\$28,027,973	\$14,939,584	\$13,088,389
Channel - Construction	\$950,540,515	\$0	\$950,540,515
Southern Embankment & Assoc. Infrastructure	\$585,518,200	\$53,421,354	\$532,096,846
WP-26 Diversion Inlet	\$53,192,647	\$65,026	\$53,127,621
WP-27 Red River - West Embankment	\$0	\$0	\$0
WP-29 Red River - East Embankment	\$0	\$0	\$0
WP-30 Wild Rice River Control Structure	\$0	\$0	\$0
WP-31 I-29 NS Bridge	\$153,028	\$153,028	\$0
WP-33 CR81 Bridge	\$0	\$0	\$0
WP-35 Red River Control Structure	\$0	\$0	\$0
WP-39 Overflow Embankment	\$0	\$0	\$0
WP-46 Utilities	\$0	\$0	\$0
WP-47 Utilities	\$0	\$0	\$0
WP-50 Phase II Demo	\$0	\$44,300	-\$44,300
WP-51 Recreation	\$0	\$0	\$0
WP-53 BNSF Moorhead Line Raise	\$0	\$0	\$0
WP-54 - Hwy 75 Road Raise	\$0	\$0	\$0
USACE Local Share \ Management Oversight	\$532,172,525	\$53,159,000	\$479,013,525

Schedule Budget Categories	Program Budget	Actual Cost to	Remaining
Serie mare Danger Smogeries	(2018\$)	Date	Program Budget
Other Mitigation Projects	\$42,826,944	\$24,433,091	\$18,393,853
WP-36 Wild Rice Dam Mitigation	\$0	\$0	\$0
WP-40 Drayton Dam Mitigation	\$0	\$0	\$0
WP-41 Buffalo River Mitigation	\$0	\$0	\$0
WP-43 Oxbow-Hickson-Bakke	\$42,826,944	\$24,433,091	\$18,393,853
WP-49 Cultural Remediation	\$0	\$0	\$0
WP-52 Comstock Ring Levee	\$0	\$0	\$0
In-Town Flood Protection	\$240,257,128	\$88,356,056	\$151,901,072
WP-42 In-Town Levees	\$92,695,428	\$84,888,985	\$7,806,443
Complementary In-Town Flood Protection	\$147,561,700	\$3,467,071	\$144,094,629
Enabling Work / Other	\$1,148,308	\$1,139,674	\$8,634
Demolition	\$0	\$0	\$0
WP-28 - Cass County Road 16 and 17 Bridge	\$1,148,308	\$1,139,674	\$8,634
Land Acquisition & Mitigation	\$465,813,064	\$190,165,136	\$275,647,928
Management, Legal, Financial, Procurement	\$50,927,226	\$16,157,414	\$34,769,812
DIVERSION CHANNEL AND ASSOCIATED	\$72,793,127	\$26,933,361	\$45,859,766
INFRASTRUCTURE			
SOUTHERN EMBANKMENT AND	\$36,477,634	\$9,314,300	\$27,163,334
ASSOCIATED INFRASTRUCTURE			
MITIGATION AND ASSOCIATED	\$89,296,712	\$83,509,130	\$5,787,582
INFRASTRUCTURE			
WP-38 Upstream Staging	\$178,315,356	\$16,231,734	\$162,083,622
IN-TOWN FLOOD PROTECTION	\$38,003,010	\$38,019,197	-\$16,187

Schedule Budget Categories	Program Budget (2018\$)	Actual Cost to Date	Remaining Program Budget
Engineering & Design Fees	\$58,133,684	\$40,017,891	\$18,115,793
Management, Legal, Financial, Procurement	\$11,400,023	\$6,200,283	\$5,199,740
WORK-IN-KIND PROGRAMS (WIK) STUDIES	\$19,495,467	\$11,396,320	\$8,099,147
INDICATIVE DESIGN	\$6,943,014	\$7,115,830	-\$172,816
(LERRDs) - LAND, EASEMENTS, ROW,	\$327,177	\$356,332	-\$29,155
PERMITTING	\$5,135,334	\$4,465,354	\$669,980
CERTIFICATION	\$2,050,000	\$0	\$2,050,000
FMDA DETENTION FUNDING	\$3,000,000	\$721,568	\$2,278,432
OTHER MITIGATION PROJECTS	\$9,782,669	\$9,762,204	\$20,465
ENA BLING WORK	\$0	\$0	\$0
Program Management	\$126,946,427	\$56,430,533	\$70,515,894
Management, Legal, Financial, Procurement	\$126,946,427	\$56,430,533	\$70,515,894
Contingency	\$255,649,296	\$0	\$255,649,296
SYSTEM WIDE CONTINGENCY	\$62,752,404	\$0	\$62,752,404
DIVERSION CHANNEL AND ASSOCIATED	\$10,292,354	\$0	\$10,292,354
SOUTHERN EMBANKMENT AND	\$118,075,000	\$0	\$118,075,000
OTHER MITIGATION PROJECTS	\$2,000,000	\$0	\$2,000,000
IN-TOWN FLOOD PROTECTION	\$26,409,867	\$0	\$26,409,867
ENABLING WORK	\$0	\$0	\$0
LAND ACQUISITION	\$36,119,671	\$0	\$36,119,671
Report Totals	\$2,754,861,538	\$468,903,319	\$2,285,958,219

Schedule Budget Categories	FY2019 Cash Budget	FY2019 Paid As of: 06/30/2019	Remaining Budget
DIVERSION CHANNEL & ASSOC. INFRASTRUCTURE	\$14,948,179	\$567,683	\$14,380,496
SOUTHERN EMBANKMENT & ASSOC. INFRASTRUCTURE	\$1,136,375	\$32,941	\$1,103,434
OTHER MITIGATION PROJECTS	\$3,960,180	\$722,104	\$3,238,076
IN-TOWN FLOOD PROTECTION	\$50,509,247	\$5,495,875	\$45,013,372
ENABLING WORK / OTHER	\$656,000	\$179	\$655,821
LAND ACQUISITION & MITIGATION	\$66,519,373	\$10,567,506	\$55,951,867
ENGINEERING & DESIGN FEES	\$3,812,874	\$1,175,721	\$2,637,153
PROGRAM MANAGEMENT / LEGAL / FINANCIAL / PROCUREMENT	\$11,154,000	\$3,096,231	\$8,057,769
CONTINGENCY	\$0	\$0	\$0
DEBT SERVICE	\$9,995,622	\$6,384,807	\$3,610,815
MAINTENANCE	\$32,000	\$41,493	-\$9,493
Report Totals	\$162,723,850	\$28,084,540	\$134,639,310

Schedule Budget Categories	FY2019 Cash Budget	FY2019 Paid	Remaining Budget
DIVERSION CHANNEL & ASSOC. INFRASTRUCTURE	\$14,948,179	\$567,683	\$14,380,496
Management, Legal, Financial, Procurement	\$14,948,179	\$567,683	\$14,380,496
Channel - Construction	\$0	\$0	\$0
SOUTHERN EMBANKMENT & ASSOC. INFRASTRUCTURE	\$1,136,375	\$32,941	\$1,103,434
WP-26 Diversion Inlet	\$27,175	\$175	\$27,000
WP-27 Red River - West Embankment	\$295,000	\$0	\$295,000
WP-29 Red River - East Embankment	\$0	\$0	\$0
WP-30 Wild Rice River Control Structure	\$46,000	\$0	\$46,000
WP-31 I-29 NS Bridge	\$150,000	\$0	\$150,000
WP-33 CR81 Bridge	\$0	\$0	\$0
WP-35 Red River Control Structure	\$139,000	\$0	\$139,000
WP-39 Overflow Embankment	\$0	\$0	\$0
WP-46 Utilities	\$0	\$0	\$0
WP-47 Utilities	\$0	\$0	\$0
WP-50 Phase II Demo	\$479,200	\$32,766	\$446,434
WP-51 Recreation	\$0	\$0	\$0
WP-53 BNSF Moorhead Line Raise	\$0	\$0	\$0
WP-54 - Hwy 75 Road Raise	\$0	\$0	\$0
USACE Local Share \ Management Oversight	\$0	\$0	\$0

Schedule Budget Categories	FY2019 Cash Budget	FY2019 Paid	Remaining Budget
OTHER MITIGATION PROJECTS	\$3,960,180	\$722,104	\$3,238,076
WP-36 Wild Rice Dam Mitigation	\$0	\$0	\$0
WP-40 Drayton Dam Mitigation	\$0	\$0	\$0
WP-41 Buffalo River Mitigation	\$0	\$0	\$0
WP-43 Oxbow-Hickson-Bakke	\$3,960,180	\$722,104	\$3,238,076
WP-49 Cultural Remediation	\$0	\$0	\$0
WP-52 Comstock Ring Levee	\$0	\$0	\$0
IN-TOWN FLOOD PROTECTION	\$50,509,247	\$5,495,875	\$45,013,372
WP-42 In-Town Levees	\$10,509,247	\$2,028,804	\$8,480,443
Complementary In-Town Flood Protection	\$40,000,000	\$3,467,071	\$2,500,000
ENABLING WORK / OTHER	\$656,000	\$179	\$655,821
Demolition	\$0	\$0	\$0
WP-28 - Cass County Road 16 and 17 Bridge	\$656,000	\$179	\$655,821
LAND ACQUISITION & MITIGATION	\$66,519,373	\$10,567,506	\$55,951,867
Management, Legal, Financial, Procurement	\$11,339,203	\$1,218,402	\$10,120,801
DIVERSION CHANNEL AND ASSOCIATED INFRASTRUCTURE	\$29,131,081	\$1,902,991	\$27,228,090
SOUTHERN EMBANKMENT AND ASSOCIATED	\$6,020,000	\$1,953,168	\$4,066,832
MITIGATION AND ASSOCIATED INFRASTRUCTURE	\$222,671	\$109,507	\$113,164
WP-38 Upstream Staging	\$19,802,488	\$5,371,431	\$14,431,057
IN-TOWN FLOOD PROTECTION	\$3,930	\$12,007	-\$8,077

Schedule Budget Categories	FY2019 Cash Budget	FY2019 Paid	Remaining Budget
ENGINEERING & DESIGN FEES	\$3,812,874	\$1,175,721	\$2,637,153
Management, Legal, Financial, Procurement	\$1,073,006	\$300,312	\$772,694
WORK-IN-KIND PROGRAMS (WIK) STUDIES	\$2,517,122	\$551,597	\$1,965,525
INDICA TIVE DESIGN	\$0	\$42,131	-\$42,131
(LERRDs) - LAND, EASEMENTS, ROW, RELOCATION	\$7,927	\$10,591	-\$2,664
PERMITTING	\$160,360	\$199,934	-\$39,574
CERTIFICATION	\$0	\$0	\$0
FMDA DETENTION FUNDING	\$0	\$0	\$0
OTHER MITIGATION PROJECTS	\$54,459	\$71,156	-\$16,697
ENABLING WORK	\$0	\$0	\$0
PROGRAM MANAGEMENT	\$11,154,000	\$3,096,231	\$8,057,769
Management, Legal, Financial, Procurement	\$11,154,000	\$3,096,231	\$8,057,769
CONTINGENCY	\$0	\$0	\$0
SYSTEM WIDE CONTINGENCY	\$0	\$0	\$0
DIVERSION CHANNEL AND ASSOCIATED INFRASTRUCTURE	\$0	\$0	\$0
SOUTHERN EMBANKMENT AND ASSOCIATED	\$0	\$0	\$0
OTHER MITIGATION PROJECTS	\$0	\$0	\$0
IN-TOWN FLOOD PROTECTION	\$0	\$0	\$0
ENABLING WORK	\$0	\$0	\$0
DEBT SERVICE	\$9,995,622	\$6,384,807	\$3,610,815
MAINTENANCE	\$32,000	\$41,493	-\$9,493
Report Totals	\$162,723,850	\$28,084,540	\$134,639,310



Contracting Actions

July 2019

DA Board Approval Contract Actions (Recommendation)

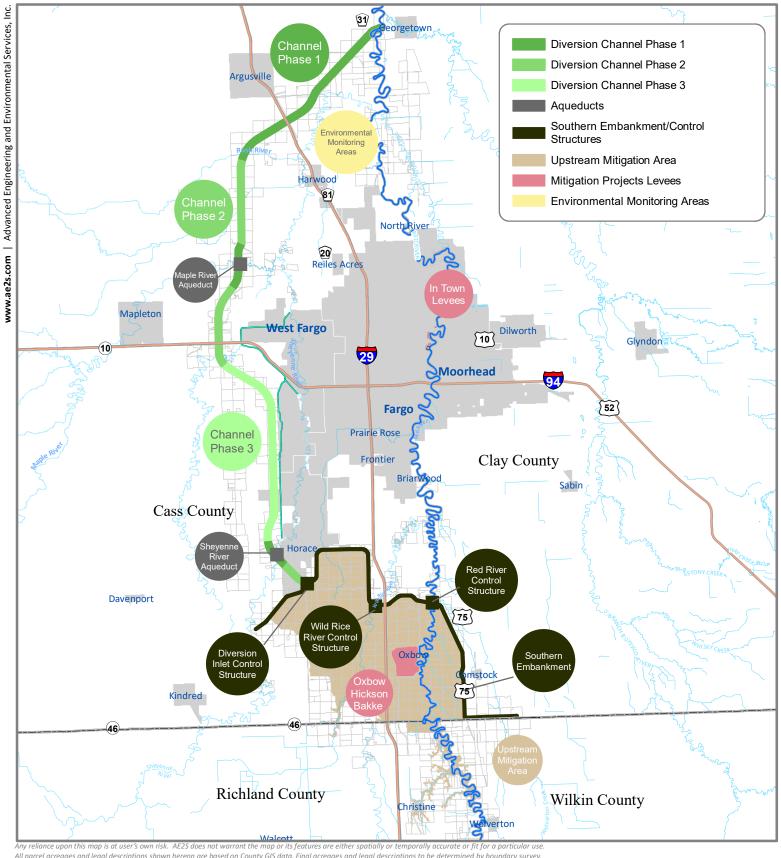
Description	Company	Budget Estimate (\$)
Task Orders – Diversion Authority		
None to report this period		

Co-Executive Director Approved Contract Actions (Information)


Description	Company	Budget Estimate (\$)
Task Orders – Diversion Authority		
Task Order 25 Amendment 3 – Hydrology and Hydraulic Modeling	HMG	\$146,562
Task Order 30, Amendment 1 – Property Structure Mitigation (Design, Bidding and SDC)	HMG	\$0

CCJWRD Approved Contract Actions (Information)

Description	Company	Budget Estimate (\$)
Task Orders – Cass County Joint Water Resource District (CCJWRD)		
O1-A2 Appraisal Package #3	Compass Land Consultants	\$-192.50
O1-A1 Appraisal Package #8	GEB	\$3,500.00
O2-A1 Appraisal package #10	Patchen Messner	\$1000.00



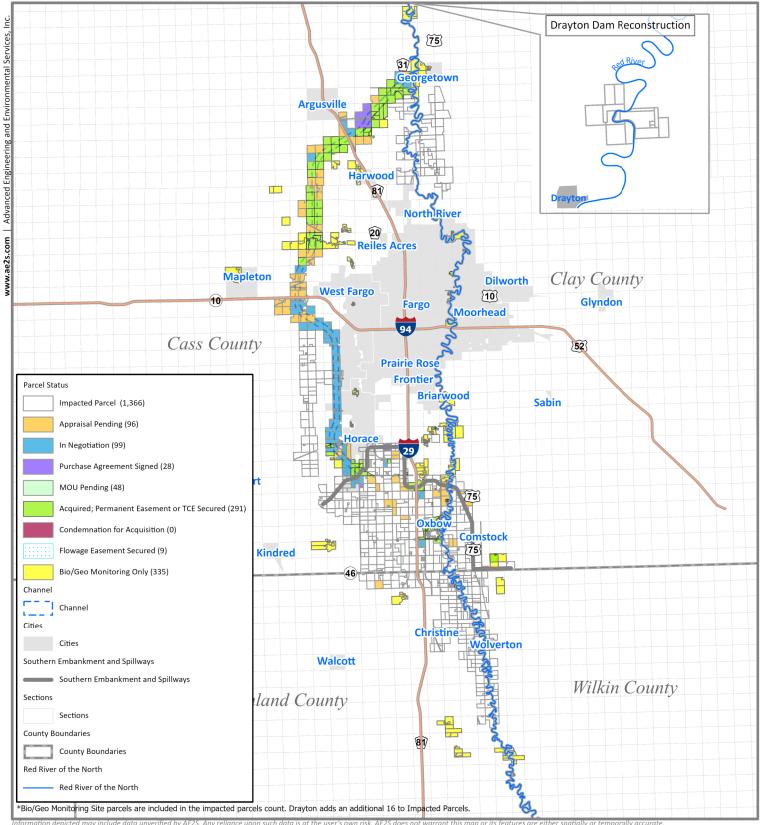
All parcel acreages and legal descriptions shown hereon are based on County GIS data. Final acreages and legal descriptions to be determined by boundary survey. Coordinate System: NAD 1983 UTM Zone 14N | Edited by: cwickenheiser C:\Data\Projects\GIS Projects\GIS Projects\FM Area Diversion\Projects\Land Acquisition\Project Work Package\!Project Wide\Overall LA Maps\PropertyAcquisitionSevenPhaseMap8x11.mxd




FM AREA DIVERSION KEY ACQUISITION AREAS

Map Date: 7/17/2019





Information depicted may include data unverified by AE2S. Any reliance upon such data is at the user's own risk. AE2S does not warrant this map or its features are either spatially or temporally accurated by: cwickenheiser | C:\Data\Projects\GIS Projects\FM Area Diversion\FMDiversionParcelStatus.aprx



PROPERTY ACQUISITION STATUS REPORT

Date: 7/17/2019



Cultural Mitigation Areas



As of July 18, 2019

Sheyenne River Site #1

(32-CS-201) Target Completion: Complete



3 parcels total

(Part of Channel Phase 1) Phase 3 Cultural Mitigation (Excavation) In Work

Sheyenne River Site #2







1 parcel total

(Part of Channel Phase 1) Phase 2 Cultural Investigation ON HOLD pending results of Phase 3 work at Shevenne RIver Site #1



North of Maple River Site

(32-CS-5139) Target Completion: TBD





3 parcels total

(Part of Channel Phase 1) Phase 2 Cultural Investigation complete - ND SHPO Reviewing Report, results of South of Maple River Site may impact next step at this site.

South of Maple River Site

(32-CS-5127) Target Completion: Complete



3 parcels total

(Part of Channel Phase 1) Phase 3 Cultural MItigation (Excavation) In Work

Drain 14 Site

(32-CS-5135) Target Completion: Fall 2019



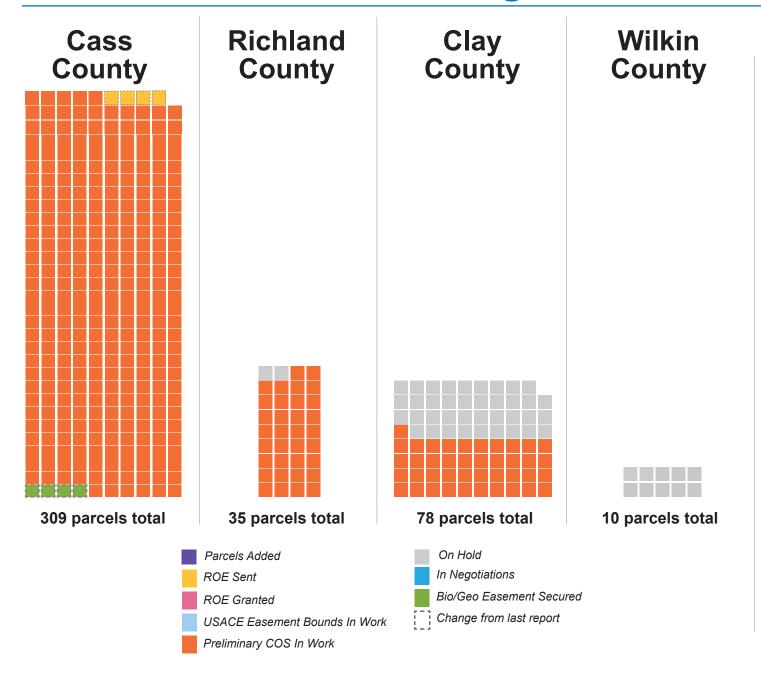
1 parcel total

(Part of Channel Phase 2)


Phase 2 Cultural Investigation (Shovel Test) planned for Fall 2019, after harvest of OIN 936. 41

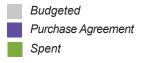
FM AREA DIVERSION PROJECT As of July 18, 2019

Environmental Monitoring Areas (BIOGEO)



Hard Costs paid to Property Owners







Diversion Channel

As of July 18, 2019

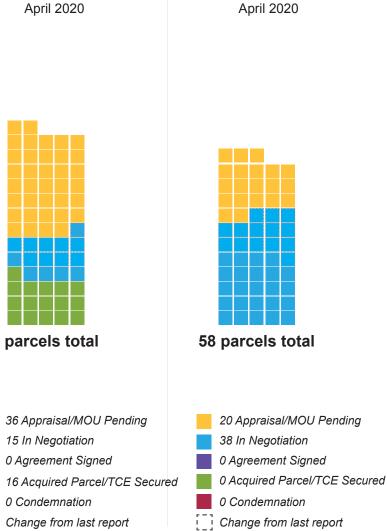


50 Acquired Parcel/ TCE Secured

0 Condemnation

Change from last report

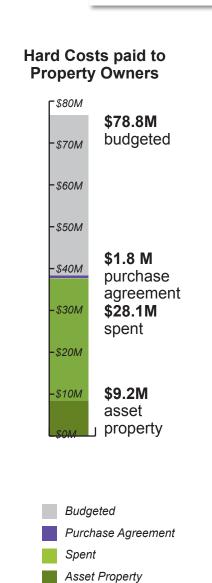




Phase 3

(WP LAP03)

Target Completion:





Southern Embankment Control Structures

Diversion Inlet Control Structure

(WP 26)
Targeted Completion: Complete



9 parcels total

Appraisal Pending
In Negotiation
Agreement Signed

9 Acquired Parcel/ TCE Secured

Condemnation

[]] Change from last report

Wild Rice Control Structure

(WP 30) Target Completion: TBD



4 parcels total

2 Appraisal Pending
0 In Negotiation
0 Agreement Signed
2 Acquired Parcel/ TCE Secured

[] Changed from last report

Red River Control Structure

(WP 35) Target Completion: TBD



24 parcels total

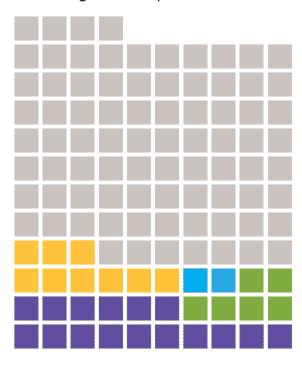
11 Appraisal Pending
1 In Negotiation
0 Agreement Signed
12 Acquired Parcel/ TCE Secured
Changed from last report

FM AREA DIVERSION PROJECT As of July 18, 2019

Southern Embankment

Southern Embankment

(WP Reach SE-1 to SE-5 and I29) Targeted Completion: TBD

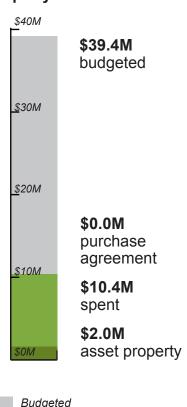


114 parcels total



Southern Embankment & Control Structures

Hard Costs paid to Property Owners

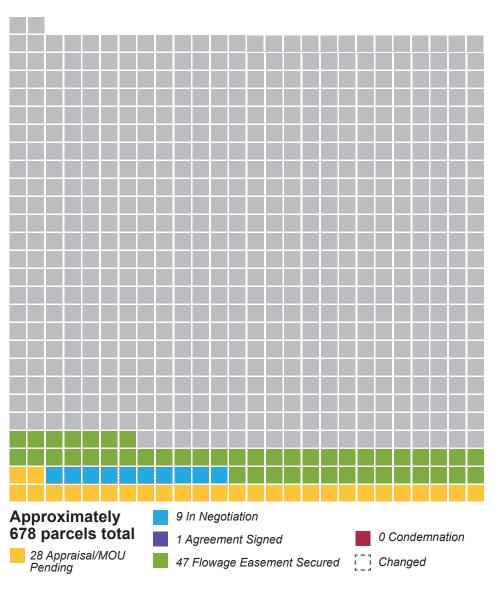




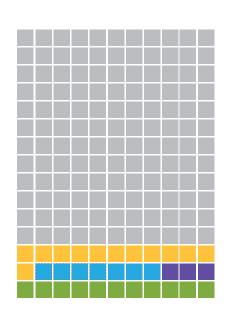


Upstream Mitigation Area (UMA)

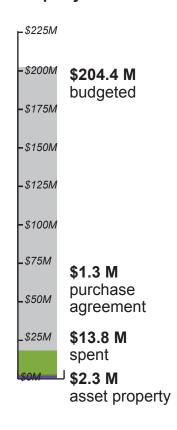
Flowage Easements without structures



Flowage Easement Structure Sites



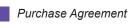
Hard Costs paid to Property Owners

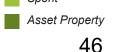


Approximately 165 parcels total









OHB Projects

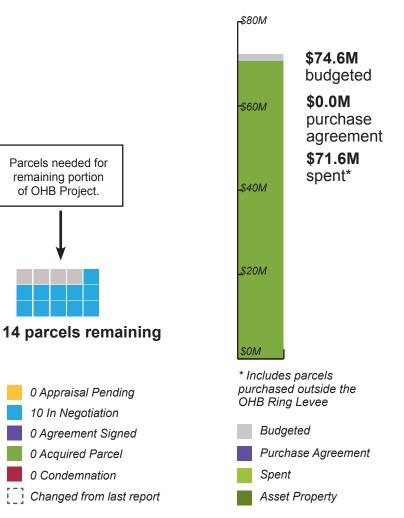


As of July 18, 2019

OHB Ring Levee

WP 43

Hard Costs paid to **Property Owners**



Hickson Main Ave ROW

WP 43D5

Hard Costs paid to **Property Owners**

