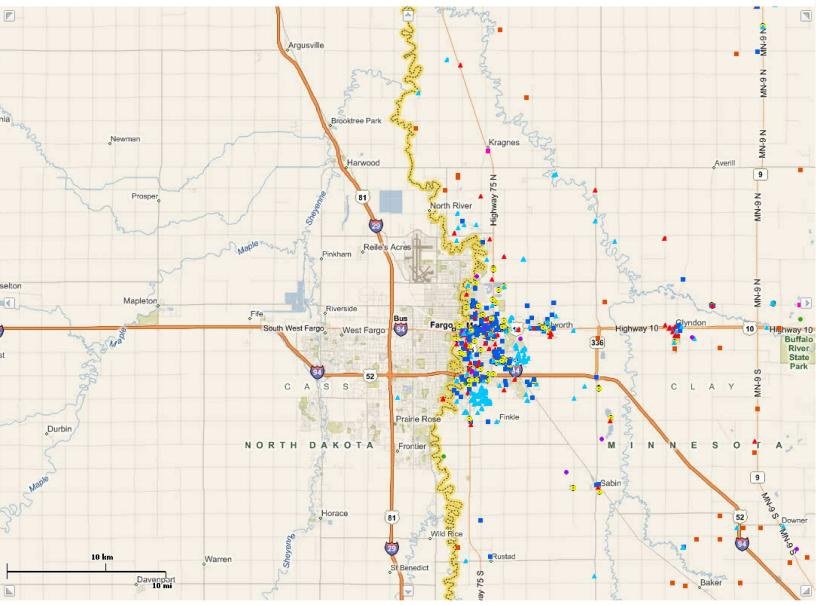
Appendix H

State and Federal Database Information

# **MPCA Sites**

## **Moorhead**



© Copyright 2009 MPCA Printed on Wed Jul 21 2010 09:48:54 AM.

**Site Name:** Sabin Dump II

**Location:** See location description

Glyndon Township MN,

56580 Clay County

Red River of the North **Watershed Name:** 

(Upper)

**Watershed Code:** 09020104 46.80746 Latitude: -96.64702 Longitude:

**Coordinate Collection** 

Method:

Digitized-DRG

**Currently Active?** 

No **Industry Classification:** 

#### Activities at this site

#### 

REM04971 **Unpermitted Dump Site -**

Sabin Dump II

Inactive

Unpermitted dumps are usually old farm or municipal disposal sites that accepted household waste. Many of these predate the existence of the Minnesota Pollution Control Agency.

#### **Compliance & Enforcement Detail**

#### Inspections

There are no records of inspections at this site

#### **Enforcement Activities**

There are no public records of enforcement activities at this site.

#### Want More?

• DNR Watershed Summary - HUC 09020104

#### **Contacts**

#### File Managers

Contact these MPCA staff if you would like to review our files.

Program Area	Contact
Investigation & Cleanup	<u>Dianne Mitzuk</u>

#### **Program Contacts**

Contact these MPCA staff if you have more specific questions about these activities.

ID	Type	Contact	Contact Description
REM04971	Unpermitted Dump Site	David Moore	Information Management

#### **Alternate Names**

ID	Type	Alternate Name or ID	Description
REM04971	Unpermitted Dump Site	1503	MES Link ID

#### Former Owner:

There are no records of former owner names.

Site Name: Minnesota Department Of

Transportation

**Location:** S Side of Highway 10 Dilworth MN, 56529

Clay County

Watershed Name: Red River of the North (Upper)

 Watershed Code:
 09020104

 Latitude:
 46.87576

 Longitude:
 -96.72271

**Coordinate Collection** 

Method:

Interpolation Unknown

Currently Active? No

**Industry Classification:** 

#### Activities at this site

#### **∑**Tanks and Leaks

Leak Site - 1698

Minnesota Department Of Transportation

Inactive

 Action
 Effective Start
 Effective End

 CAD Monitoring
 03/05/1992
 08/03/1995

#### **Compliance & Enforcement Detail**

#### Inspections

There are no records of inspections at this site

#### **Enforcement Activities**

There are no public records of enforcement activities at this site.

#### Want More?

- Leak Data 1698
- DNR Watershed Summary HUC 09020104

#### **Contacts**

#### File Managers

Contact these MPCA staff if you would like to review our files.

Contact these in Cit stay if you would the to review our files.	
Program Area	Contact
Tanks & Leaks	John Dietz_
Tanks & Leaks	Lupe Verduzco

#### Program Contacts

Contact these MPCA staff if you have more specific questions about these activities.

ID 1	Type	Contact	Contact Description
1698	Leak Site	Katherine Funk	Information Management

#### **Alternate Names**

Burlington Northern Santa Fe **Site Name:** 

Dilworth

(9000 Gal Ust Waste Oil Site) **Location:** 

Dilworth MN, 56529

Clay County

Red River of the North (Upper) **Watershed Name:** 

**Watershed Code:** 09020104 46.87275 Latitude: Longitude: -96.69266

**Coordinate Collection** 

Method:

Digitized-DOQ

No **Currently Active?** 

**Industry Classification:** 

#### Activities at this site

#### **STanks and Leaks**

Leak Site - 2084

Burlington Northern Santa Fe Dilworth

Inactive

There are no events recorded for this leak site.

#### **Compliance & Enforcement Detail**

#### Inspections

There are no records of inspections at this site

#### **Enforcement Activities**

There are no public records of enforcement activities at this site.

#### Want More?

- Ground Water Monitoring Sites
- Leak Data 2084
- DNR Watershed Summary HUC 09020104

#### **Contacts**

#### File Managers

Contact these MPCA staff if you would like to review our files.

Condict mese in Cristagy if you would like to review our files.	
Program Area	Contact
Tanks & Leaks	John Dietz
Tanks & Leaks	<u>Lupe Verduzco</u>

Contact these MPCA staff if you have more specific questions about these activities.

ID 1	Type	Contact	Contact Description
2084	Leak Site	Katherine Funk	Information Management

#### **Alternate Names**

Site Name: Minnesota Dept Of Transportation

**Location:** 600 Center Ave W S Side Of

Highway

Dilworth MN, 56529 Clay County

Watershed Name: Red River of the North (Upper)

 Watershed Code:
 09020104

 Latitude:
 46.87979

 Longitude:
 -96.69626

**Coordinate Collection** 

Method:

Zip Code Centroid

**Currently Active?** Yes

**Industry Classification:** 

#### Activities at this site

#### ▼Tanks and Leaks

Tank Site - 5997

Minnesota Dept Of Transportation

Willinesota i	Dept Of Transportation			
		Active		
Tan	ık Number - Action	Action Date	Effective Start	Effective End
100	1 - Install Tank	01/01/1996		
100	2 - Install Piping			
201	- Install Tank	05/24/1979		
201	- Remove Tank	09/18/1989		
202	- Install Tank	05/10/1978		
202	- Remove Tank	09/18/1989		
203	- Install Tank	10/10/1980		
203	- Remove Tank	09/18/1989		

#### **Compliance & Enforcement Detail**

#### Inspections

There are no records of inspections at this site

#### **Enforcement Activities**

There are no public records of enforcement activities at this site.

#### Want More?

- Tank Data 5997
- DNR Watershed Summary HUC 09020104

#### Contacts

#### File Managers

Contact these MPCA staff if you would like to review our files.

Program Area	Contact
Tanks & Leaks	<u>John Dietz</u>
Tanks & Leaks	<u>Lupe Verduzco</u>

#### **Program Contacts**

Contact these MPCA staff if you have more specific questions about these activities. No program contact has been designated for this site.

#### **Alternate Names**

**Site Name:** A & W Motors

**Location:** 401 Center Ave W Dilworth MN, 56529

Clay County

Red River of the North **Watershed Name:** 

(Upper) 09020104

Watershed Code: 46.87666 Latitude: Longitude: -96.70896

**Coordinate Collection** 

Address Matching House

Method:

Number

**Currently Active?** 

No

**Industry Classification:** 

#### Activities at this site

#### **STanks and Leaks**

Leak Site - 6019 A & W Motors

Inactive

There are no events recorded for this leak site.

#### **Compliance & Enforcement Detail**

#### Inspections

There are no records of inspections at this site

#### **Enforcement Activities**

There are no public records of enforcement activities at this site.

#### Want More?

- Leak Data 6019
- DNR Watershed Summary HUC 09020104

#### **Contacts**

#### File Managers

Contact these MPCA staff if you would like to review our files.

Contact these MI CA stay if you would take to review our files.	
Program Area	Contact
Tanks & Leaks	John Dietz_
Tanks & Leaks	<u>Lupe Verduzco</u>

#### **Program Contacts**

Contact these MPCA staff if you have more specific questions about these activities.

ID	Type	Contact	Contact Description
6019	Leak Site	Katherine Funk	Information Management

#### **Alternate Names**

Site Name: Food-n-fuel #1525 Location: 103 Center Ave

Dilworth MN, 56529

Clay County

Watershed Name: Red River of the North

 Watershed Code:
 (Upper)

 Watershed Code:
 09020104

 Latitude:
 46.87979

 Longitude:
 -96.69626

**Coordinate Collection** 

Method:

Zip Code Centroid

Currently Active? No

**Industry Classification:** 

#### Activities at this site

#### **∑**Tanks and Leaks

**Leak Site -** 6040 Food-n-fuel #1525

Inactive

There are no events recorded for this leak site.

**Tank Site -** 5938 Food-n-fuel #1525

	. •
Ina	active

Tank Number - Action	Action Date	Effective Start	Effective End
001 - Install Tank	10/16/1981		
001 - Remove Tank	12/14/1998		
001 - Remove Tank And Pipe			
002 - Install Tank	10/16/1981		
002 - Remove Tank	12/14/1998		
002 - Remove Tank And Pipe			
003 - Install Tank	10/16/1981		
003 - Remove Tank	12/14/1998		
003 - Remove Tank And Pipe			
004 - Remove Tank	12/14/1998		
004 - Remove Tank And Pipe			

#### **Compliance & Enforcement Detail**

#### Inspections

ID	Type	Inspection Type	Inspection Date
5938	Tank Site	File Review	11/10/96

#### **Enforcement Activities**

There are no public records of enforcement activities at this site.

#### Want More?

- Ground Water Monitoring Sites
- Tank Data 5938
- Leak Data 6040
- DNR Watershed Summary HUC 09020104

#### **Contacts**

#### File Managers

Contact these MPCA staff if you would like to review our files.

Program Area	Contact
8	
Tanks & Leaks	John Dietz
Tanks & Leaks	<u>Lupe Verduzco</u>

#### Program Contact

Contact these MPCA staff if you have more specific questions about these activities.

ID	Type	Contact	Contact Description
6040	Leak Site	Katherine Funk	Information Management

#### **Alternate Names**

Site Name: Dilworth Public School

**Location:** 113 1st Ave N

Dilworth MN, 56529 Clay County

Watershed Name: Red River of the North

(Upper)

 Watershed Code:
 09020104

 Latitude:
 46.87750

 Longitude:
 -96.70146

**Coordinate Collection** 

Address Matching House

Method:

Number

No

Currently Active?

**Industry Classification:** 

#### Activities at this site

#### **STanks and Leaks**

Leak Site - 7686 Dilworth Public School

Inactive

There are no events recorded for this leak site.

#### **Compliance & Enforcement Detail**

#### Inspections

There are no records of inspections at this site

#### **Enforcement Activities**

There are no public records of enforcement activities at this site.

#### Want More?

- Leak Data 7686
- DNR Watershed Summary HUC 09020104

#### **Contacts**

#### File Managers

Contact these MPCA staff if you would like to review our files.

Contact these mi Cri stay if you would take to review our files.	
Program Area	Contact
Tanks & Leaks	John Dietz
Tanks & Leaks	<u>Lupe Verduzco</u>

#### **Program Contacts**

Contact these MPCA staff if you have more specific questions about these activities.

ID	Type	Contact	Contact Description
7686	Leak Site	Katherine Funk	Information Management

#### **Alternate Names**

Site Name: Ryder Automotive Carrier

Services

**Location:** Highway 10 E PO Box 158

Dilworth MN, 56529

Clay County

Watershed Name: Red River of the North (Upper)

 Watershed Code:
 09020104

 Latitude:
 46.87979

 Longitude:
 -96.69626

**Coordinate Collection** 

Method:

Zip Code Centroid

**Currently Active?** Yes

**Industry Classification:** 

#### Activities at this site

#### ▼Tanks and Leaks

**Leak Site -** 7727 Commercial Carriers Inc

Inactive

There are no events recorded for this leak site.

Tank Site - 5960

Ryder Automotive Carrier Services

Ac	tive

Tank Number - Action	Action Date	Effective Start	Effective End
001 - Install Tank	09/15/1961		
002 - Install Tank	09/15/1961		
003 - Install Tank	09/15/1961		
1001 - Install Tank	01/01/1961		
1002 - Install Tank	01/01/1961		
1004 - Install Tank	01/01/1984		
1005 - Install Tank	01/01/1994		
1006 - Install Tank	01/01/1994		

#### **Compliance & Enforcement Detail**

#### Inspections

There are no records of inspections at this site

#### **Enforcement Activities**

There are no public records of enforcement activities at this site.

#### Want More?

- Tank Data 5960
- Leak Data 7727
- DNR Watershed Summary HUC 09020104

#### **Contacts**

#### File Managers

Contact these MPCA staff if you would like to review our files.

Contract these 111 off stay if you would the to review our fittes.	
Program Area	Contact
Tanks & Leaks	John Dietz_
Tanks & Leaks	Lupe Verduzco

#### Program Contact

Contact these MPCA staff if you have more specific questions about these activities.

ID .	Type	Contact	Contact Description
7727	Leak Site	Katherine Funk	Information Management

## **Alternate Names**

There are no records of alternate names of 1Ds for this site.	here are no records of alternate names or IDs for thi	s site.
---	---	---------

Burlington Northern Santa Fe **Site Name:** 

Dilworth

**Location:** (ast 1994 Releases)

Dilworth MN, 56529 Clay County

Red River of the North (Upper) **Watershed Name:** 

**Watershed Code:** 09020104 46.87388 Latitude: Longitude: -96.69466

**Coordinate Collection** 

Method:

Digitized-DOQ

No **Currently Active?** 

**Industry Classification:** 

#### Activities at this site

#### **STanks and Leaks**

Leak Site - 9842

Burlington Northern Santa Fe Dilworth

Inactive

There are no events recorded for this leak site.

#### **Compliance & Enforcement Detail**

#### Inspections

There are no records of inspections at this site

#### **Enforcement Activities**

There are no public records of enforcement activities at this site.

#### Want More?

- Leak Data 9842
- DNR Watershed Summary HUC 09020104

#### **Contacts**

#### File Managers

Contact these MPCA staff if you would like to review our files.

Contact these in Cristay if you would like to review our files.	
Program Area	Contact
Tanks & Leaks	John Dietz
Tanks & Leaks	<u>Lupe Verduzco</u>

#### **Program Contacts**

Contact these MPCA staff if you have more specific questions about these activities.

ID	Type	Contact	Contact Description
9842	Leak Site	Katherine Funk	Information Management

#### **Alternate Names**

**Site Name:** Atherton Farm

**Location:** 7462 Oakport St NW

Oakport Township MN, 56560

Clay County

Red River of the North **Watershed Name:** 

(Upper) Watershed Code: 09020104 46.95909 Latitude: Longitude: -96.75722

**Coordinate Collection** 

Address Matching House

Method:

Number

**Currently Active?** 

No

**Industry Classification:** 

#### Activities at this site

#### **STanks and Leaks**

Leak Site - 13043 Atherton Farm

Inactive

Action

**Effective Start Effective End** 09/27/2001 09/27/2001 05/06/2000 05/10/2000

#### **Compliance & Enforcement Detail**

#### Inspections

There are no records of inspections at this site

Drinking Water Well Replace

Soil Hot-Spot Removal

#### **Enforcement Activities**

There are no public records of enforcement activities at this site.

#### Want More?

- Leak Data 13043
- DNR Watershed Summary HUC 09020104

#### **Contacts**

#### File Managers

Contact these MPCA staff if you would like to review our files.

contact mese in contact with the to review our fixes.	
Program Area	Contact
Tanks & Leaks	<u>John Dietz</u>
Tanks & Leaks	<u>Lupe Verduzco</u>

#### **Program Contacts**

Contact these MPCA staff if you have more specific questions about these activities.

ID	Type	Contact	Contact Description
13043	Leak Site	Katherine Funk	Information Management

#### **Alternate Names**

Site Name: Benedict Farms
Location: RR 1 Box 9

Glyndon Township MN,

56580 Clay County

Watershed Name:
Buffalo River
Watershed Code:
09020106
Latitude:
46.81911
Longitude:
-96.63913

**Coordinate Collection** 

**Method:** 

Digitized-DOQ

Currently Active? No

**Industry Classification:** 

#### Activities at this site

#### 

**Leak Site -** 13459 Benedict Farms

Inactive

Action Effective Start
Free Product Recovery 04/08/2000

Effective End 10/01/2000

#### **Compliance & Enforcement Detail**

#### Inspections

There are no records of inspections at this site

#### **Enforcement Activities**

There are no public records of enforcement activities at this site.

#### Want More?

- Leak Data 13459
- DNR Watershed Summary HUC 09020106

#### **Contacts**

#### File Managers

Contact these MPCA staff if you would like to review our files.

Contact these MI CA stay if you would like to review our files.	
Program Area	Contact
Tanks & Leaks	John Dietz_
Tanks & Leaks	Lupe Verduzco

#### **Program Contacts**

Contact these MPCA staff if you have more specific questions about these activities.

ID	Type	Contact	Contact Description
13459	Leak Site	Katherine Funk	Information Management

#### **Alternate Names**

Site Name: Lileks Oil

**Location:** County Road 78 & Marion St

Dilworth MN, 56529

Clay County

Watershed Name: Red River of the North

(Upper) 09020104

 Watershed Code:
 09020104

 Latitude:
 46.87170

 Longitude:
 -96.69370

**Coordinate Collection** 

Address Matching House

Method:

Number

**Currently Active?** 

No

**Industry Classification:** 

#### Activities at this site

#### **STanks and Leaks**

**Leak Site -** 13463 Lileks Oil

Inactive

There are no events recorded for this leak site.

#### **Compliance & Enforcement Detail**

#### Inspections

There are no records of inspections at this site

#### **Enforcement Activities**

There are no public records of enforcement activities at this site.

#### Want More?

- Leak Data 13463
- DNR Watershed Summary HUC 09020104

#### **Contacts**

#### File Managers

Contact these MPCA staff if you would like to review our files.

Program Area	Contact
Tanks & Leaks	John Dietz_
Tanks & Leaks	<u>Lupe Verduzco</u>

#### **Program Contacts**

 ${\it Contact\ these\ MPCA\ staff\ if\ you\ have\ more\ specific\ questions\ about\ these\ activities.}$ 

ID .	Type	Contact	Contact Description
13463	Leak Site	Katherine Funk	Information Management

#### **Alternate Names**

Site Name: Amoco Service Station

Location: 4600 Slater Rd

Eagan MN, 55122 Dakota County

Watershed Name: Minnesota River (Shakopee)

 Watershed Code:
 07020012

 Latitude:
 44.78815

 Longitude:
 -93.22233

Coordinate Collection Address Matching House

Method: Number

Currently Active? No

**Industry Classification:** 

#### Activities at this site

#### STanks and Leaks

Leak Site - 8437 Amoco Service Station

Inactive

There are no events recorded for this leak site.

#### **Compliance & Enforcement Detail**

#### Inspections

There are no records of inspections at this site

#### **Enforcement Activities**

There are no public records of enforcement activities at this site.

#### Want More?

- Leak Data 8437
- DNR Watershed Summary HUC 07020012

#### **Contacts**

#### File Managers

Contact these MPCA staff if you would like to review our files.

00 0 0	
Program Area	Contact
Tanks & Leaks	John Dietz
Tanks & Leaks	<u>Lupe Verduzco</u>

#### **Program Contacts**

Contact these MPCA staff if you have more specific questions about these activities.

ID	Type	Contact	Contact Description
8437	Leak Site	Katherine Funk	Information Management

#### **Alternate Names**

Site Name: Weivoda Salvage
Location: 161 Center Ave W

161 Center Ave W Dilworth MN, 56529

Clay County

Watershed Name: Red River of the North

(Upper) 09020104 46.87659

**Longitude:** -96.70524 **Coordinate Collection** Address M

Coordinate Collection Address Matching House Method: Number

Currently Active? No

**Industry Classification:** 

**Watershed Code:** 

Latitude:

#### Activities at this site

#### 

**Tank Site -** 19202 Weivoda Salvage

Inactive

Tank Number - Action Date Effective Start Effective End

 001 - Install Tank

 001 - Remove Tank
 09/15/1994

#### **Compliance & Enforcement Detail**

#### Inspections

There are no records of inspections at this site

#### **Enforcement Activities**

There are no public records of enforcement activities at this site.

#### Want More?

- Tank Data 19202
- DNR Watershed Summary HUC 09020104

#### **Contacts**

#### File Managers

Contact these MPCA staff if you would like to review our files.

Program Area	Contact
Tanks & Leaks	John Dietz_
Tanks & Leaks	Lupe Verduzco

#### **Program Contacts**

Contact these MPCA staff if you have more specific questions about these activities. No program contact has been designated for this site.

#### **Alternate Names**

Site Name: Cenex Petro Serve

**Location:** 1707 Highway 10 W Dilworth MN, 56529

Clay County

Watershed Name: Red River of the North (Upper)

 Watershed Code:
 09020104

 Latitude:
 46.87979

 Longitude:
 -96.69626

**Coordinate Collection** 

Method:

Zip Code Centroid

**Currently Active?** Yes

**Industry Classification:** 

#### Activities at this site

#### **STanks and Leaks**

**Tank Site -** 20379 Cenex Petro Serve

Lenex Petro Serve			
	Active		
Tank Number - Action	Action Date	Effective Start	Effective End
001 - Install Pipe			
001 - Install Piping	07/16/1990		
001 - Install Tank	07/16/1990		
002 - Install Piping	07/16/1990		
002 - Install Tank	07/16/1990		
002 - Install Tank And Pipe			
003 - Install Pipe			
003 - Install Piping	07/16/1990		
003 - Install Tank	07/16/1990		
004 - Install Piping	07/16/1990		
004 - Install Tank	07/16/1990		

### **Compliance & Enforcement Detail**

#### Inspections

P			
ID	Type	Inspection Type	Inspection Date
20379	Tank Site	Site Visit	09/15/00
20379	Tank Site	Facility	08/04/05
20379	Tank Site	Facility	08/12/08

#### **Enforcement Activities**

There are no public records of enforcement activities at this site.

#### Want More?

- <u>Tank Data 20379</u>
- DNR Watershed Summary HUC 09020104

#### **Contacts**

#### File Managers

Contact these MPCA staff if you would like to review our files.

Contact these MI CA staff if you would like to review our files.	
Program Area	Contact
Tanks & Leaks	John Dietz
Tanks & Leaks	Lupe Verduzco

#### **Program Contacts**

Contact these MPCA staff if you have more specific questions about these activities. No program contact has been designated for this site.

#### **Alternate Names**

Site Name: Casey's General Store #2207

Location: 311 Center Ave

Dilworth MN, 56529 Clay County

Watershed Name: Red River of the North

 Watershed Code:
 (Upper)

 Watershed Code:
 09020104

 Latitude:
 46.87979

 Longitude:
 -96.69626

**Coordinate Collection** 

Method:

Zip Code Centroid

**Effective End** 

**Currently Active?** Yes

**Industry Classification:** 

#### Activities at this site

#### ▼Tanks and Leaks

**Tank Site -** 21276 Casey's General Store #2207

Tank Number - Action Action Date Effective Start

 Tank Number - Action
 Action Date

 001 - Install Tank
 06/30/1999

 002 - Install Piping
 06/30/1999

 002 - Install Tank
 06/30/1999

#### **Compliance & Enforcement Detail**

#### Inspections

. ID	Type	Inspection Type	Inspection Date
21276	Tank Site	Facility	05/10/05
21276	Tank Site	Facility	07/22/08

#### **Enforcement Activities**

There are no public records of enforcement activities at this site.

#### Want More?

- Tank Data 21276
- DNR Watershed Summary HUC 09020104

#### **Contacts**

#### File Managers

Contact these MPCA staff if you would like to review our files.

Program Area	Contact
Tanks & Leaks	John Dietz_
Tanks & Leaks	Lupe Verduzco

#### **Program Contacts**

Contact these MPCA staff if you have more specific questions about these activities. No program contact has been designated for this site.

#### **Alternate Names**

Site Name: Truckers Inn

**Location:** I 94 & County Road 11

Moland Township MN, 56547

Clay County

Yes

Watershed Name: Buffalo River
Watershed Code: 09020106
Latitude: 46.96309
Longitude: -96.65277

Coordinate Collection Address Matching House

Method: Number

**Industry Classification:** 

**Currently Active?** 

#### Activities at this site

#### ■Tanks and Leaks

Tank Site - 55876

Truckers Inn

Active

 Tank Number - Action
 Action Date
 Effective Start
 Effective End

 1001 - Install Tank
 07/01/1999

#### **Compliance & Enforcement Detail**

#### Inspections

There are no records of inspections at this site

#### **Enforcement Activities**

There are no public records of enforcement activities at this site.

#### Want More?

- <u>Tank Data 55876</u>
- DNR Watershed Summary HUC 09020106

#### **Contacts**

#### File Managers

Contact these MPCA staff if you would like to review our files.

Program Area	Contact
Tanks & Leaks	John Dietz_
Tanks & Leaks	<u>Lupe Verduzco</u>

#### **Program Contacts**

Contact these MPCA staff if you have more specific questions about these activities. No program contact has been designated for this site.

#### **Alternate Names**

**Site Name:** Pactiv Corp - SW

**Location:** 3010 42nd St S Moorhead MN, 56560

Clay County

Red River of the North **Watershed Name:** 

(Upper) Watershed Code: 09020104 46.83858 -96.70194

**Coordinate Collection** Address Matching House

Method: Number

**Currently Active?** 

Latitude: Longitude:

**Industry Classification:** Converted paper products,

**Effective Start** 

**Effective End** 

#### Activities at this site

#### ■Tanks and Leaks

**Tank Site -** 124172 Pactiv Moorhead

Inactive

Tank Number - Action **Action Date** 1001 - Install Tank 06/01/1999 1002 - Install Tank 06/01/1993

#### **SWater Quality**

A00014060 **Industrial Stormwater Permit -**

Pactiv Corp - SW

Active

Action	Effective Start	Effective End
Industrial SW Permit Issuance	12/13/2004	

#### **Compliance & Enforcement Detail**

#### Inspections

There are no records of inspections at this site

#### **Enforcement Activities**

There are no public records of enforcement activities at this site.

#### Want More?

- Tank Data 124172
- DNR Watershed Summary HUC 09020104

#### **Contacts**

#### File Managers

Contact these MPCA staff if you would like to review our files.

Program Area	Contact
Tanks & Leaks	<u>John Dietz</u>
Tanks & Leaks	<u>Lupe Verduzco</u>
Water Quality	<u>Leonard Richards</u>
Water Quality	Mary DeZurik

#### **Program Contacts**

Contact these MPCA staff if you have more specific questions about these activities.

ID	Type	Contact	Contact Description
A00014060	Industrial Stormwater Permit	Melissa Wenzel	Compliance
A00014060	Industrial Stormwater Permit	Kristin Kirchoff	Permitting

## **Alternate Names**

There are no records of alternate names of 1Ds for this site.	here are no records of alternate names or IDs for thi	s site.
---	---	---------

Site Name: Farmers Elevator - Kragnes

**Location:** 9749 21st St N

Kragnes Township MN, 56560

Clay County

Watershed Name: Red River of the North

 Watershed Code:
 (Upper)

 Watershed Code:
 09020104

 Latitude:
 46.98718

 Longitude:
 -96.75078

Coordinate Collection Address Matching House

Method: Number Currently Active? Yes

**Industry Classification:** Farm supplies

#### Activities at this site

#### **SAir Quality**

**Air Permit -** 02700007 Farmers Elevator - Kragnes

Active

There are no actions associated with this permit.

#### **Compliance & Enforcement Detail**

#### Inspections

There are no records of inspections at this site

#### **Enforcement Activities**

There are no public records of enforcement activities at this site.

#### Want More?

- Air Quality Data 02700007
- DNR Watershed Summary HUC 09020104

#### **Contacts**

#### File Managers

Contact these MPCA staff if you would like to review our files.

Program Area	Contact
Air Quality	Kelli Stiles

#### **Program Contacts**

Contact these MPCA staff if you have more specific questions about these activities.

ID	Type	Contact	Contact Description
02700007	Air Permit	Jim Kolar	Information Management

#### **Alternate Names**

Site Name: Strata Corp

**Location:** See location description

Dilworth MN, 56529

Clay County

Watershed Name: Red River of the North (Upper)

 Watershed Code:
 09020104

 Latitude:
 46.87979

 Longitude:
 -96.69626

**Coordinate Collection** 

Method:

Zip Code Centroid

**Currently Active?** 

**Industry** Classification:

Yes

 Crushed and Broken Limestone Mining and Quarrying
 Crushed and Broken Granite

 Crushed and Broken Granit Mining and Quarrying

 Other Crushed and Broken Stone Mining and Quarrying
 Constant of Stone Action

Construction Sand and Gravel
 Mining

Mining

• Industrial Sand Mining

#### Activities at this site

#### **SAir Quality**

**Air Permit -** 11900070 Strata Corp - Nonmetallic

	Active
Action	Effective Start
General Permit - State	06/01/2009
General Permit - State	09/17/1996

Effective End

05/31/2009

#### ■Water Quality

Wastewater Discharger - MNG490108

Strata Corp

Active

Action	Effective Start	Effective End
General Permit Reissuance	01/05/2007	
General Permit Modification	07/16/2002	01/04/2007
General Permit Reissuance	02/26/2002	07/15/2002
Permit Issuance	01/07/2000	02/25/2002

#### **Compliance & Enforcement Detail**

#### Inspections

ID	Type	Inspection Type	Inspection Date
11900070	Air Permit	Committed	12/27/04

#### **Enforcement Activities**

There are no public records of enforcement activities at this site.

#### Want More?

- Air Quality Data 11900070
- Surface water quality data MNG490108
- DNR Watershed Summary HUC 09020104

#### **Contacts**

#### File Managers

Contact these MPCA staff if you would like to review our files.

Program Area	Contact
Air Quality	Kelli Stiles
Water Quality	<u>Leonard Richards</u>
Water Quality	Mary DeZurik

**Program Contacts**Contact these MPCA staff if you have more specific questions about these activities.

ID	Type	Contact	Contact Description
11900070	Air Permit	Jim Kolar	Information Management
MNG490108	Wastewater Discharger	<u>Lisa</u> Woog	Enforcement

#### **Alternate Names**

ID	Туре	Alternate Name or ID	Description
MNG490108	Wastewater Discharger	A00002158	Former Permit Number

#### Former Owner:

There are no records of former owner names.

**Site Name:** Dilworth City Clerk 204 2nd Ave SE **Location:** 

Dilworth MN, 56529

Clay County

Red River of the North **Watershed Name:** 

(Upper) 09020104 46.87503

Longitude: -96.70029 **Coordinate Collection** Address Matching House

Method: Number

**Currently Active?** 

**Industry Classification:** Executive offices

#### Activities at this site

#### 

Hazardous Waste, Small to Minimal QG -

148597370

Watershed Code:

Latitude:

Dilworth City Clerk

Inactive

This facility creates some quantity of hazardous waste, but it is smaller than a Large Quantity Generator.

#### **Compliance & Enforcement Detail**

#### Inspections

There are no records of inspections at this site

#### **Enforcement Activities**

There are no public records of enforcement activities at this site.

#### Want More?

- HW Generator License Application Data 83909
   HW Manifest Report Data 148597370
   DNR Watershed Summary HUC 09020104

#### **Contacts**

#### File Managers

Contact these MPCA staff if you would like to review our files.

Program Area	Contact
Hazardous Waste	<u>Dianne Mitzuk</u>

#### **Program Contacts**

Contact these MPCA staff if you have more specific questions about these activities.

ID	Type	Contact	Contact Description
148597370	Hazardous Waste, Small to Minimal QG	Beckie Olson	Information Management

#### **Alternate Names**

**Site Name:** E M Oelke Lawn Builder

**Location:** 

Oakport Township MN, 56560

Clay County

**Watershed Name:** Red River of the North (Upper)

**Watershed Code:** 09020104 46.89274 Latitude: Longitude: -96.69105

**Coordinate Collection** Address Matching House

Method: Number **Currently Active?** 

Motion Picture Distribution & **Industry Classification:** 

Services

#### Activities at this site

#### 

Hazardous Waste, Small to Minimal QG -

148617723

E M Oelke Lawn Builder

Inactive

This facility creates some quantity of hazardous waste, but it is smaller than a Large Quantity Generator.

#### **Compliance & Enforcement Detail**

#### Inspections

There are no records of inspections at this site

#### **Enforcement Activities**

There are no public records of enforcement activities at this site.

#### Want More?

- HW Generator License Application Data 83962
   HW Manifest Report Data 148617723
   DNR Watershed Summary HUC 09020104

#### **Contacts**

#### File Managers

Contact these MPCA staff if you would like to review our files.

Program Area	Contact
Hazardous Waste	<u>Dianne Mitzuk</u>

#### **Program Contacts**

Contact these MPCA staff if you have more specific questions about these activities.

ID	Type	Contact	Contact Description
148617723	Hazardous Waste, Small to Minimal QG	Beckie Olson	Information Management

#### **Alternate Names**

**Site Name:** Boland Landscaping Co

**Location:** 4168 40th Ave S

Moorhead Township MN, 56560

Clay County

**Watershed Name:** Red River of the North (Upper)

**Watershed Code:** 09020104 46.88709 Latitude: Longitude: -96.74378

**Coordinate Collection** Address Matching House

Method: Number **Currently Active?** 

Motion Picture Distribution & **Industry Classification:** 

Services

#### Activities at this site

#### 

Hazardous Waste, Small to Minimal QG -

148619158

Boland Landscaping Co

Inactive

This facility creates some quantity of hazardous waste, but it is smaller than a Large Quantity Generator.

#### **Compliance & Enforcement Detail**

#### Inspections

There are no records of inspections at this site

#### **Enforcement Activities**

There are no public records of enforcement activities at this site.

#### Want More?

- HW Generator License Application Data 81352
   HW Manifest Report Data 148619158
   DNR Watershed Summary HUC 09020104

#### **Contacts**

#### File Managers

Contact these MPCA staff if you would like to review our files.

Program Area	Contact
Hazardous Waste	<u>Dianne Mitzuk</u>

#### **Program Contacts**

Contact these MPCA staff if you have more specific questions about these activities.

ID	Type	Contact	Contact Description
148619158	Hazardous Waste, Small to Minimal QG	Beckie Olson	Information Management

#### **Alternate Names**

**Site Name:** Fm Excavating Co

**Location:** 

Oakport Township MN, 56560

Clay County

Red River of the North **Watershed Name:** 

(Upper) Watershed Code: 09020104 46.89274 Latitude: Longitude: -96.69105

**Coordinate Collection** Address Matching House

Method: Number **Currently Active?** 

**Industry Classification:** Excavation work

#### Activities at this site

#### 

148621253 Hazardous Waste, Small to Minimal QG -

FM Excavating Co

Inactive

This facility creates some quantity of hazardous waste, but it is smaller than a Large Quantity Generator.

#### **Compliance & Enforcement Detail**

#### Inspections

There are no records of inspections at this site

#### **Enforcement Activities**

There are no public records of enforcement activities at this site.

#### Want More?

- HW Generator License Application Data 84079
   HW Manifest Report Data 148621253
   DNR Watershed Summary HUC 09020104

#### **Contacts**

#### File Managers

Contact these MPCA staff if you would like to review our files.

Program Area	Contact
Hazardous Waste	<u>Dianne Mitzuk</u>

#### **Program Contacts**

Contact these MPCA staff if you have more specific questions about these activities.

ID	Type	Contact	Contact Description
148621253	Hazardous Waste, Small to Minimal QG	Beckie Olson	Information Management

#### **Alternate Names**

**Site Name:** Able Painting Decorating

PO Box 8032 **Location:** 

Oakport Township MN, 56560

Clay County

Red River of the North **Watershed Name:** 

(Upper) **Watershed Code:** 09020104 46.89274 Latitude: Longitude: -96.69105

**Coordinate Collection** Address Matching House

Method: Number **Currently Active?** 

**Industry Classification:** Painting and paper hanging

#### Activities at this site

#### 

Hazardous Waste, Small to Minimal QG -

308276104

Able Painting Decorating

Inactive

This facility creates some quantity of hazardous waste, but it is smaller than a Large Quantity Generator.

#### **Compliance & Enforcement Detail**

#### Inspections

There are no records of inspections at this site

#### **Enforcement Activities**

There are no public records of enforcement activities at this site.

#### Want More?

- HW Generator License Application Data 81163
   HW Manifest Report Data 308276104
   DNR Watershed Summary HUC 09020104

#### **Contacts**

#### File Managers

Contact these MPCA staff if you would like to review our files.

Program Area	Contact
Hazardous Waste	<u>Dianne Mitzuk</u>

#### **Program Contacts**

Contact these MPCA staff if you have more specific questions about these activities.

ID	Type	Contact	Contact Description
308276104	Hazardous Waste, Small to Minimal QG	Beckie Olson	Information Management

#### **Alternate Names**

**Site Name:** Kens Lawn Service **Location:** 9216 14th St S

Kurtz Township MN, 56560

Clay County

**Watershed Name:** Red River of the North (Upper)

**Watershed Code:** 09020104 46.82808 Latitude: Longitude: -96.75721

**Coordinate Collection** Address Matching House

Method: Number **Currently Active?** 

Motion Picture Distribution & **Industry Classification:** 

#### Activities at this site

#### 

Hazardous Waste, Small to Minimal QG -315579367

Kens Lawn Service

Inactive

This facility creates some quantity of hazardous waste, but it is smaller than a Large Quantity Generator.

#### **Compliance & Enforcement Detail**

#### Inspections

There are no records of inspections at this site

#### **Enforcement Activities**

There are no public records of enforcement activities at this site.

#### Want More?

- HW Generator License Application Data 84496
   HW Manifest Report Data 315579367
   DNR Watershed Summary HUC 09020104

#### **Contacts**

#### File Managers

Contact these MPCA staff if you would like to review our files.

Program Area	Contact
Hazardous Waste	<u>Dianne Mitzuk</u>

#### **Program Contacts**

Contact these MPCA staff if you have more specific questions about these activities.

ID	Type	Contact	Contact Description
315579367	Hazardous Waste, Small to Minimal QG	Beckie Olson	Information Management

#### **Alternate Names**

**Site Name:** Borgen Dennis

**Location:** 612 Kroshus Dr

Dilworth MN, 56529 Clay County

Red River of the North **Watershed Name:** (Upper)

Watershed Code: 09020104 47.10756 Latitude: Longitude: -96.69908

**Coordinate Collection** Address Matching House

Method: Number **Currently Active?** 

**Industry Classification:** Offices of Dentists

#### Activities at this site

#### 

315825356 Hazardous Waste, Small to Minimal QG -

Borgen Dennis

Inactive

This facility creates some quantity of hazardous waste, but it is smaller than a Large Quantity Generator.

#### **Compliance & Enforcement Detail**

#### Inspections

There are no records of inspections at this site

#### **Enforcement Activities**

There are no public records of enforcement activities at this site.

#### Want More?

- HW Generator License Application Data 81355
   HW Manifest Report Data 315825356
   DNR Watershed Summary HUC 09020104

#### **Contacts**

#### File Managers

Contact these MPCA staff if you would like to review our files.

Program Area	Contact
Hazardous Waste	<u>Dianne Mitzuk</u>

#### **Program Contacts**

Contact these MPCA staff if you have more specific questions about these activities.

ID	Type	Contact	Contact Description
315825356	Hazardous Waste, Small to Minimal QG	Beckie Olson	Information Management

#### **Alternate Names**

ISD 2164 Dilworth-Glyndon-Felton **Site Name:** 

Schools

113 1st St NW Location: Dilworth MN, 56529

Clay County

Red River of the North (Upper) **Watershed Name:** 

Watershed Code: 09020104 46.87768 Latitude: Longitude: -96.70427

**Coordinate Collection** 

Method:

Address Matching House Number

**Currently Active?** 

Industry Elementary and Secondary Schools **Classification:** 

#### Activities at this site

#### SAir Quality

Air Permit - 02700029

Dilw	Dilworth-Glyndon-Felton Schools-School D				
		Active			
	Action	Effective Start	Effective End		
	Registration Permit	05/02/1995			

#### ■Hazardous Waste

Hazardous Waste, Small to Minimal QG -

702654732

ISD 2164 Dilworth-Glyndon-Felton School

Active

This facility creates some quantity of hazardous waste, but it is smaller than a Large Quantity Generator.

#### Tanks and Leaks

**Tank Site -** 12836

Dilworth-glyndon-felton Schools

nworth-gryndon-renon Schools				
	Active			
Tank Number - Action	Action Date	Effective Start	Effective End	
001 - Install Tank				
001 - Remove Tank	06/22/1995			
001 - Remove Tank And Pipe				
002 - Install Piping	08/23/1995			
002 - Install Tank	08/23/1995			
002 - Install Tank And Pipe				
002 - Remove Tank And Pipe				
003 - Install Tank And Pipe				

#### **Compliance & Enforcement Detail**

#### Inspections

ID	Туре	Inspection Type	Inspection Date
12836	Tank Site	Installation	07/26/96
12836	Tank Site	Facility	01/15/08

#### **Enforcement Activities**

There are no public records of enforcement activities at this site.

#### Want More?

- Air Quality Data 02700029
- HW Generator License Application Data 109870
- HW Manifest Report Data 702654732
- Tank Data 12836
- DNR Watershed Summary HUC 09020104

#### **Contacts**

File Managers
Contact these MPCA staff if you would like to review our files.

33 3 3	
Program Area	Contact
Air Quality	<u>Kelli Stiles</u>
Hazardous Waste	Dianne Mitzuk
Tanks & Leaks	John Dietz
Tanks & Leaks	Lupe Verduzco

#### **Program Contacts**

Contact these MPCA staff if you have more specific questions about these activities.

ID	Туре	Contact	Contact Description
02700029	Air Permit	Jim Kolar	Information Management
702654732	Hazardous Waste, Small to Minimal QG	Beckie Olson	Information Management

#### **Alternate Names**

**Site Name:** Jerrys Taxidermy 202 Center Ave **Location:** 

Dilworth MN, 56529

Clay County

Red River of the North **Watershed Name:** 

(Upper) Watershed Code: 09020104 46.87667 Latitude: Longitude: -96.70033

**Coordinate Collection** Address Matching House

Method: Number **Currently Active?** 

**Industry Classification:** Repair services, nec

#### Activities at this site

#### 

704585140 Hazardous Waste, Small to Minimal QG -

Jerrys Taxidermy

Inactive

This facility creates some quantity of hazardous waste, but it is smaller than a Large Quantity Generator.

#### ▼Tanks and Leaks

Leak Site - 6939

Gordon & Norberg Partnership

Inactive

Action	Effective Start	Effective End
CAD Monitoring	07/19/1995	
RI Monitoring	07/19/1995	

#### **Tank Site -** 17402

Jerry's Taxidermy/ted's Service			
	Inactive		
Гаnk Number - Action	Action Date	Effective Start	Effective End
001 - Install Tank			
001 - Remove Tank	11/02/1993		
001 - Remove Tank And Pipe			
002 - Install Tank			
002 - Remove Tank	11/02/1993		
002 - Remove Tank And Pipe			
003 - Install Tank			
003 - Remove Tank	11/02/1993		
003 - Remove Tank And Pipe			
004 - Install Tank			
	11/02/1993		
004 - Remove Tank And Pipe			
	Fank Number - Action  1001 - Install Tank 1001 - Remove Tank 1001 - Remove Tank 1001 - Remove Tank And Pipe 1002 - Install Tank 1002 - Remove Tank 1003 - Remove Tank 1003 - Remove Tank 1003 - Remove Tank 1004 - Install Tank 1005 - Remove Tank 1006 - Remove Tank 1007 - Remove Tank 1008 - Remove Tank 1009 - Remove Tank	Inactive	Inactive

#### **Compliance & Enforcement Detail**

#### Inspections

There are no records of inspections at this site

#### **Enforcement Activities**

There are no public records of enforcement activities at this site.

#### Want More?

- HW Generator License Application Data 84428
  HW Manifest Report Data 704585140
- Tank Data 17402
- Leak Data 6939
- DNR Watershed Summary HUC 09020104

# **Contacts**

File Managers
Contact these MPCA staff if you would like to review our files.

Program Area	Contact
Hazardous Waste	<u>Dianne Mitzuk</u>
Tanks & Leaks	John Dietz
Tanks & Leaks	<u>Lupe Verduzco</u>

**Program Contacts**Contact these MPCA staff if you have more specific questions about these activities.

ID	Туре	Contact	Contact Description
704585140	Hazardous Waste, Small to Minimal QG	Beckie Olson	Information Management
6939	Leak Site	Katherine Funk	Information Management

# **Alternate Names**

**Site Name:** Piano Doctor The **Location:** 105 Center Ave E

Dilworth MN, 56529

Clay County

Red River of the North Watershed Name:

(Upper) 09020104 46.87652

Latitude: Longitude: -96.70169

**Coordinate Collection** Address Matching House

Method: Number

**Currently Active?** 

**Industry Classification:** Repair services, nec

### Activities at this site

### 

706611449 Hazardous Waste, Small to Minimal QG -

Piano Doctor The

Inactive

This facility creates some quantity of hazardous waste, but it is smaller than a Large Quantity Generator.

Watershed Code:

# **Compliance & Enforcement Detail**

#### Inspections

There are no records of inspections at this site

#### **Enforcement Activities**

There are no public records of enforcement activities at this site.

# Want More?

- HW Generator License Application Data 85043
   HW Manifest Report Data 706611449
   DNR Watershed Summary HUC 09020104

# **Contacts**

#### File Managers

Contact these MPCA staff if you would like to review our files.

Program Area	Contact
Hazardous Waste	<u>Dianne Mitzuk</u>

#### **Program Contacts**

Contact these MPCA staff if you have more specific questions about these activities.

ID	Type	Contact	Contact Description
706611449	Hazardous Waste, Small to Minimal QG	Beckie Olson	Information Management

# **Alternate Names**

**Site Name:** Thiels Restorations **Location:** 6608 4th St N

Oakport Township MN, 56560

Clay County

Watershed Name:

Red River of the North (Upper)

Watershed Code: 09020104 46.94977 Latitude: Longitude: -96.71537

**Coordinate Collection** Address Matching House

Method: Number **Currently Active?** 

**Industry Classification:** Used merchandise stores

### Activities at this site

### 

Hazardous Waste, Small to Minimal QG -

713273449

Thiels Restorations

Inactive

This facility creates some quantity of hazardous waste, but it is smaller than a Large Quantity Generator.

# **Compliance & Enforcement Detail**

#### Inspections

There are no records of inspections at this site

#### **Enforcement Activities**

There are no public records of enforcement activities at this site.

# Want More?

- HW Generator License Application Data 85441
   HW Manifest Report Data 713273449
   DNR Watershed Summary HUC 09020104

# **Contacts**

#### File Managers

Contact these MPCA staff if you would like to review our files.

Program Area	Contact
Hazardous Waste	<u>Dianne Mitzuk</u>

#### **Program Contacts**

Contact these MPCA staff if you have more specific questions about these activities.

ID	Type	Contact	Contact Description
713273449	Hazardous Waste, Small to Minimal QG	Beckie Olson	Information Management

# **Alternate Names**

**Site Name:** Wal-Mart Store 1627 **Location:** 1711 Center Ave W

Moorhead MN, 56529

Clay County

**Watershed Name:** Red River of the North (Upper)

**Watershed Code:** 09020104 46.87651 Latitude: Longitude: -96.73452

**Coordinate Collection** Address Matching House

Method: Number **Currently Active?** No

Warehouse Clubs and **Industry Classification:** 

Supercenters

### Activities at this site

### 

Hazardous Waste, Small to Minimal QG -

MN0000089581

Wal-Mart Store 1627

Inactive

This facility creates some quantity of hazardous waste, but it is smaller than a Large Quantity Generator.

# **Compliance & Enforcement Detail**

#### Inspections

There are no records of inspections at this site

#### **Enforcement Activities**

There are no public records of enforcement activities at this site.

# Want More?

- HW Generator License Application Data 56492
   HW Manifest Report Data MN0000089581
   DNR Watershed Summary HUC 09020104

# **Contacts**

#### File Managers

Contact these MPCA staff if you would like to review our files.

Program Area	Contact
Hazardous Waste	<u>Dianne Mitzuk</u>

#### **Program Contacts**

Contact these MPCA staff if you have more specific questions about these activities.

ID	Type	Contact	Contact Description
MN0000089581	Hazardous Waste, Small to Minimal QG	Beckie Olson	Information Management

# **Alternate Names**

**Site Name:** Pactiv Corp

3010 42nd St S **Location:** Moorhead MN, 56560

Clay County

Watershed Name: Red River of the North (Upper)

**Watershed Code:** 09020104 46.84362 Latitude: Longitude: -96.70736

**Coordinate Collection** 

Method:

Address Matching House Number

**Currently Active?** 

**Industry Classification:** All Other Converted Paper Product

Manufacturing

### Activities at this site

### 

Hazardous Waste, Small to Minimal QG -

MN0000293506

Pactiv Corp

Active

This facility creates some quantity of hazardous waste, but it is smaller than a Large Quantity Generator.

# **Compliance & Enforcement Detail**

# Inspections

ID	Type	Inspection Type	Inspection Date
MN0000293506	Hazardous Waste, Small to Minimal QG	Compliance Evaluation Inspection	07/13/00
MN0000293506	Hazardous Waste, Small to Minimal QG	Compliance Evaluation Inspection	02/13/07

#### **Enforcement Activities**

There are no public records of enforcement activities at this site.

# Want More?

- HW Generator License Application Data 109904
   HW Manifest Report Data MN0000293506
- DNR Watershed Summary HUC 09020104

# Contacts

#### File Managers

Contact these MPCA staff if you would like to review our files.

00 0 0	
Program Area	Contact
Hazardous Waste	<u>Dianne Mitzuk</u>

#### **Program Contacts**

Contact these MPCA staff if you have more specific questions about these activities.

ID	Туре	Contact	Contact Description
MN0000293506	Hazardous Waste, Small to Minimal QG	Beckie Olson	Information Management

### **Alternate Names**

**Site Name:** Commercial Truck Stop

**Location:** I94 & County Road 11 Glyndon Township MN,

56547 Clay County

Red River of the North Watershed Name:

(Upper) 09020104 46.84604

-96.65226

**Coordinate Collection** Address Matching House

Method: Number

**Watershed Code:** 

Latitude:

Longitude:

**Currently Active?** No

**Industry Classification:** Automotive Repair Shops

### Activities at this site

### ► Hazardous Waste

MND064771835 Hazardous Waste, Small to Minimal QG -

Commercial Truck Stop

Inactive

This facility creates some quantity of hazardous waste, but it is smaller than a Large Quantity Generator.

# **Compliance & Enforcement Detail**

### Inspections

There are no records of inspections at this site

#### **Enforcement Activities**

There are no public records of enforcement activities at this site.

# Want More?

- HW Generator License Application Data 83783
   HW Manifest Report Data MND064771835
- DNR Watershed Summary HUC 09020104

# **Contacts**

#### File Managers

Contact these MPCA staff if you would like to review our files.

Program Area	Contact
Hazardous Waste	<u>Dianne Mitzuk</u>

### **Program Contacts**

Contact these MPCA staff if you have more specific questions about these activities.

ID	Type	Contact	Contact Description
MND064771835	Hazardous Waste, Small to Minimal QG	Beckie Olson	Information Management

### **Alternate Names**

**Site Name:** Allied Automotive Group

**Location:** Highway 10 E

Dilworth MN, 56529 Clay County

Red River of the North Watershed Name:

(Upper) Watershed Code: 09020104 46.87979 Latitude: Longitude: -96.69626

**Coordinate Collection** 

Method:

Zip Code Centroid

**Currently Active?** 

**Industry Classification:** Top & body repair & paint

### Activities at this site

**Name of the State of the** 

MND071770853 Hazardous Waste, Small to Minimal QG -

Allied Automotive Group

Inactive

This facility creates some quantity of hazardous waste, but it is smaller than a Large Quantity Generator.

### **STanks and Leaks**

Leak Site - 13580 F M Asphalt

Inactive

There are no events recorded for this leak site.

Leak Site - 3555 F-m Asphalt Inc

Inactive

Action **Effective Start Effective End RI** Monitoring 03/13/1991 09/13/1995

Leak Site - 7211 Kost Bros Fm Asphalt

Inactive

There are no events recorded for this leak site.

Tank Site - 5956

Agg

	Active		
Tank Number - Action	Action Date	Effective Start	Effective End
001 - Install Tank			
001 - Remove Tank	01/01/1990		
001 - Remove Tank And Pipe			
002 - Remove Tank And Pipe			
1002 - Install Tank	01/01/1983		
1003 - Install Tank	01/01/1983		
1004 - Install Tank	01/01/1983		
1005 - Install Tank	01/01/1983		
1006 - Install Tank	01/01/1987		
1007 - Install Tank	01/01/1987		
1008 - Install Tank	01/01/1983		
1009 - Install Tank	01/01/1983		
1010 - Install Tank	01/01/1987		
1011 - Install Tank			
1012 - Install Tank	01/01/1983		
1013 - Install Tank	01/01/1983		
1014 - Install Tank	06/01/1980		
1014 - Remove Tank	08/31/2007		
1015 - Install Tank	06/01/1983		
1015 - Remove Tank	03/17/2008		
1016 - Install Tank	06/01/1983		
1016 - Remove Tank	02/07/2006		

1017 - Install Tank	07/10/1983	
1017 - Remove Tank	02/07/2006	
10657 - Install Tank	08/22/2006	
CM-17 - Install Tank		
CM-18 - Install Tank		
CM153 - Install Tank	12/19/2003	

# **Compliance & Enforcement Detail**

### Inspections

ID	Type	Inspection Type	Inspection Date
5956	Tank Site	Site Visit	04/16/98

#### **Enforcement Activities**

There are no public records of enforcement activities at this site.

# Want More?

- HW Generator License Application Data 126289
   HW Manifest Report Data MND071770853
- Tank Data 5956
- Leak Data 13580
- Leak Data 3555
   Leak Data 7211
- DNR Watershed Summary HUC 09020104

### **Contacts**

#### File Managers

Contact these MPCA staff if you would like to review our files.

33 3 3	
Program Area	Contact
Hazardous Waste	<u>Dianne Mitzuk</u>
Tanks & Leaks	John Dietz
Tanks & Leaks	<u>Lupe Verduzco</u>

### **Program Contacts**

Contact these MPCA staff if you have more specific questions about these activities.

1 1			
ID	Type	Contact	Contact Description
MND071770853	Hazardous Waste, Small to Minimal QG	Beckie Olson	Information Management
13580	Leak Site	Katherine Funk	Information Management
3555	Leak Site	Katherine Funk	Information Management
7211	Leak Site	Katherine Funk	Information Management

### **Alternate Names**

ID	Type	Alternate Name or ID	Description
5956	Tank Site	Aggregate Industries	Previous Name

### Former Owner:

There are no records of former owner names.

**Site Name:** Cominco American Inc

**Location:** Highway 10 E

Moorhead Township MN,

56529 Clay County

Red River of the North Watershed Name:

(Upper) **Watershed Code:** 09020104 46.87658 -96.69126

**Coordinate Collection** Address Matching House

Method: Number

**Currently Active?** No

**Industry Classification:** Fertilizers, mixing only

### Activities at this site

### ► Hazardous Waste

MND980614184 Hazardous Waste, Small to Minimal QG -

Cominco American Inc - Dilworth

Inactive

This facility creates some quantity of hazardous waste, but it is smaller than a Large Quantity Generator.

Latitude:

Longitude:

# **Compliance & Enforcement Detail**

### Inspections

There are no records of inspections at this site

#### **Enforcement Activities**

There are no public records of enforcement activities at this site.

# Want More?

- HW Generator License Application Data 56732
   HW Manifest Report Data MND980614184
- DNR Watershed Summary HUC 09020104

# **Contacts**

#### File Managers

Contact these MPCA staff if you would like to review our files.

Program Area	Contact
Hazardous Waste	<u>Dianne Mitzuk</u>

#### **Program Contacts**

Contact these MPCA staff if you have more specific questions about these activities.

contact mese in circular the specific questions decid the	se dell'illes.		
ID	Type	Contact	Contact Description
MND980614184	Hazardous Waste, Small to Minimal OG	Beckie Olson	Information Management

### **Alternate Names**

**Site Name:** BNSF RR - Dilworth

**Location:** 459 SE 5th St

Dilworth MN, 56529 Clay County

Red River of the North Watershed Name:

(Upper) 09020104

Watershed Code: 46.88248 Latitude: Longitude: -96.69640

**Coordinate Collection** Address Matching House

Method: Number **Currently Active?** 

**Industry Classification:** Line-Haul Railroads

### Activities at this site

### 

Hazardous Waste, Small to Minimal QG -

MND981092943

BNSF RR - Dilworth

Active

This facility creates some quantity of hazardous waste, but it is smaller than a Large Quantity Generator.

# **Compliance & Enforcement Detail**

#### Inspections

•			
ID	Туре	Inspection Type	Inspection Date
MND981092943	Hazardous Waste, Small to Minimal QG	Compliance Evaluation Inspection	07/06/89
MND981092943	Hazardous Waste, Small to Minimal QG	Other	07/06/89
MND981092943	Hazardous Waste, Small to Minimal QG	Compliance Evaluation Inspection	11/28/89
MND981092943	Hazardous Waste, Small to Minimal QG	Compliance Schedule Evaluation for CA	07/24/90
MND981092943	Hazardous Waste, Small to Minimal QG	Compliance Evaluation Inspection	06/12/97

#### **Enforcement Activities**

There are no public records of enforcement activities at this site.

### Want More?

- HW Generator License Application Data 119772
- HW Manifest Report Data MND981092943
- DNR Watershed Summary HUC 09020104

# **Contacts**

#### File Managers

Contact these MPCA staff if you would like to review our files.

Program Area	Contact
Hazardous Waste	<u>Dianne Mitzuk</u>

#### **Program Contacts**

Contact these MPCA staff if you have more specific questions about these activities.

ID	Type	Contact	Contact Description
MND981092943	Hazardous Waste, Small to Minimal QG	Beckie Olson	Information Management

# **Alternate Names**

**Site Name:** Ulenhitterdal Public School

**Location:** 27 2nd St NW

Dilworth MN, 56585

Clay County

Watershed Name: Red River of the North (Upper)

**Watershed Code:** 09020104 46.87686 Latitude: Longitude: -96.70580

**Coordinate Collection** Address Matching House

Method: Number

**Currently Active?** Yes

**Industry Classification:** Elementary and Secondary

Schools

### Activities at this site

### 

Hazardous Waste, Small to Minimal QG -

MND981793318

Ulenhitterdal Public School

Active

This facility creates some quantity of hazardous waste, but it is smaller than a Large Quantity Generator.

# **Compliance & Enforcement Detail**

#### Inspections

There are no records of inspections at this site

#### **Enforcement Activities**

There are no public records of enforcement activities at this site.

# Want More?

- HW Generator License Application Data 85494
   HW Manifest Report Data MND981793318
   DNR Watershed Summary HUC 09020104

# **Contacts**

#### File Managers

Contact these MPCA staff if you would like to review our files.

Program Area	Contact
Hazardous Waste	<u>Dianne Mitzuk</u>

#### **Program Contacts**

Contact these MPCA staff if you have more specific questions about these activities.

ID	Type	Contact	Contact Description
MND981793318	Hazardous Waste, Small to Minimal QG	Beckie Olson	Information Management

# **Alternate Names**

Site Name: BNSF RR - Dilworth

**Location:** 511 2nd Ave SE Dilworth MN, 56529

Clay County

Watershed Name: Red River of the North (Upper)

 Watershed Code:
 09020104

 Latitude:
 46.88079

 Longitude:
 -96.69628

**Coordinate Collection** 

**Method:** 

Address Matching House Number

**Currently Active?** Ye

Industry Classification: • Line-Haul Railroads

Short Line Railroads

• Support Activities for Rail

Transportation

# Activities at this site

### 

Hazardous Waste, Small to Minimal QG - MND981953193

Uniroyal Chemical Co Inc

Inactive

This facility creates some quantity of hazardous waste, but it is smaller than a Large Quantity Generator.

### ■Tanks and Leaks

**Tank Site -** 14375

Burlington Nortern Santa Fe Rr

Active	

Tank Number - Action	Action Date	Effective Start	Effective End
001 - Install Tank	11/02/1990		
1001 - Close In Place	11/22/2006		
1001 - Install Tank			
1001 - Remove Tank	10/25/2007		
1002 - Close In Place	11/22/2006		
1002 - Install Tank			
1002 - Remove Tank	10/25/2007		
1003 - Install Tank	01/01/1996		
1003 - Remove Tank			
1005 - Install Tank	01/01/1984		
1005 - Remove Tank	07/30/2004		
1006 - Remove Tank	06/01/2003		
1007 - Install Tank			
1007 - Remove Tank			
1012 - Install Tank	01/01/1966		
1012 - Remove Tank			
1013 - Install Tank	01/01/1969		
1013 - Remove Tank			
1014 - Install Tank	01/01/9750		
1014 - Remove Tank			
A-13 - Install Tank			
A-14 - Close In Place	01/25/2007		
A-14 - Install Tank			
A-14 - Remove Tank	10/25/2007		
A-15 - Close In Place	01/25/2007		
A-15 - Install Tank			
A-15 - Remove Tank	10/25/2007		
A-16 - Install Tank			
A-6 - Install Tank			
`1 - Install Tank	12/08/2006		
`2 - Install Tank	01/01/1975		
`2 - Remove Tank			
`2 - Remove Tank	12/06/1989		
`3 - Install Tank	01/10/1976		
`3 - Remove Tank	05/24/1988		
`4 - Install Tank	01/01/1983		
`4 - Remove Tank	05/24/1988		
eter Quality			

# SWater Quality

A00000866 **Industrial Stormwater Permit -**BNSF RR - Dilworth - SW

	Active	
Action	Effective Start	Effective End
Industrial SW Permit Reissue	10/04/2004	
Industrial SW Permit Reissue	03/25/2003	10/03/2004
Industrial SW Permit Reissue	08/07/2001	03/24/2003
Industrial SW Permit Issuance	04/06/1999	08/06/2001

Wastewater Discharger -

MN0000744

BNSF RR - Dilworth

Active

Action	Effective Start	Effective End
Permit Reissuance	06/01/2009	
Permit Issuance	10/07/1998	05/31/2009

# **Compliance & Enforcement Detail**

#### Inspections

ID	Туре	Inspection Type	Inspection Date
MN0000744	Wastewater Discharger	Reconnaissance, Industrial	04/01/02
MN0000744	Wastewater Discharger	Stormwater	10/01/02
MN0000744	Wastewater Discharger	CEI, Industrial without Sampling	09/17/03
14375	Tank Site	Facility	01/30/04
MN0000744	Wastewater Discharger	Reconnaissance, Industrial	07/25/04
14375	Tank Site	Facility	03/01/05
A00000866	Industrial Stormwater Permit	Reconnaissance, Industrial	06/16/05
A00000866	Industrial Stormwater Permit	Reconnaissance, Industrial	03/31/08
14375	Tank Site	Facility	06/25/09

#### **Enforcement Activities**

ID	Type	Case Type	Net Penalty	Discovery Date	<b>Action Date</b>	Closure Date
A00000866	Industrial Stormwater Permit	Notice of Violation (NOV)	None	03/26/03	05/05/03	09/19/06
A00000866	Industrial Stormwater Permit	Stipulation Agreement (STIP)	\$87175	03/26/03	09/19/06	05/14/07

# Want More?

- HW Generator License Application Data 85497
   HW Manifest Report Data MND981953193
- Surface water quality data MN0000744
- Tank Data 14375
  DNR Watershed Summary HUC 09020104

# **Contacts**

# File Managers

Contact these MPCA staff if you would like to review our files.

Contact these in Cristagy if you would like to review our files.	
Program Area	Contact
Hazardous Waste	<u>Dianne Mitzuk</u>
Tanks & Leaks	John Dietz
Tanks & Leaks	<u>Lupe Verduzco</u>
Water Quality	<u>Leonard Richards</u>
Water Quality	Mary DeZurik

#### **Program Contacts**

Contact these MPCA staff if you have more specific questions about these activities.

ID	Type	Contact	<b>Contact Description</b>
MND981953193	Hazardous Waste, Small to Minimal QG	Beckie Olson	Information Management
A00000866	Industrial Stormwater Permit	Melissa Wenzel	Compliance
A00000866	Industrial Stormwater Permit	Kristin Kirchoff	Permitting
MN0000744	Wastewater Discharger	Justin Barrick	Enforcement

# **Alternate Names**

ID Type	Alternate Name or ID	Description
---------	-------------------------	-------------

A00000866 Industrial Stormwater Burlington Previous Northern Name

# Former Owner:

BNSF Corp
BNSF Railway Co
Burlington Northern
Burlington Northern & Santa Fe
Burlington Northern & Santa Fe Railway
Burlington Northern Railroad Company
Burlington Northern Sante Fe Railway Co
Uniroyal Chemical Co Inc

**Site Name:** Lowell Auto Service

**Location:** Highway 10 County Road 9

Dilworth MN, 56529 Clay County

Red River of the North Watershed Name:

(Upper)

Watershed Code: 09020104 46.88087 Latitude: Longitude: -96.71487

**Coordinate Collection** 

Address Matching House Number

Method:

No

**Currently Active?** 

**Industry Classification:** 

### Activities at this site

### 

Hazardous Waste, Small to Minimal QG -

MND985677236

Lowell Auto Service

Inactive

This facility creates some quantity of hazardous waste, but it is smaller than a Large Quantity Generator.

# **Compliance & Enforcement Detail**

#### Inspections

There are no records of inspections at this site

#### **Enforcement Activities**

There are no public records of enforcement activities at this site.

# Want More?

- HW Generator License Application Data 84639
  HW Manifest Report Data MND985677236
  DNR Watershed Summary HUC 09020104

### **Contacts**

#### File Managers

Contact these MPCA staff if you would like to review our files.

Program Area	Contact
Hazardous Waste	<u>Dianne Mitzuk</u>

#### **Program Contacts**

Contact these MPCA staff if you have more specific questions about these activities.

ID	Type	Contact	Contact Description
MND985677236	Hazardous Waste, Small to Minimal QG	Beckie Olson	Information Management

# **Alternate Names**

**Site Name:** Archies Place **Location:** Highway 10 E

Dilworth MN, 56529

Clay County

**Watershed Name:** Red River of the North (Upper)

**Watershed Code:** 09020104 46.87616 Latitude: Longitude: -96.69346

**Coordinate Collection** 

Method:

Address Matching House Number

**Currently Active?** 

**BUILDING MATERIALS & Industry Classification:** 

GARDEN SUPPLIES

#### Activities at this site

### 

Hazardous Waste, Small to Minimal QG -

MND985699164

Archies Place

Inactive

This facility creates some quantity of hazardous waste, but it is smaller than a Large Quantity Generator.

# **Compliance & Enforcement Detail**

#### Inspections

There are no records of inspections at this site

#### **Enforcement Activities**

There are no public records of enforcement activities at this site.

# Want More?

- HW Generator License Application Data 56676
   HW Manifest Report Data MND985699164
   DNR Watershed Summary HUC 09020104

# **Contacts**

#### File Managers

Contact these MPCA staff if you would like to review our files.

Program Area	Contact
Hazardous Waste	<u>Dianne Mitzuk</u>

#### **Program Contacts**

Contact these MPCA staff if you have more specific questions about these activities.

ID	Type	Contact	Contact Description
MND985699164	Hazardous Waste, Small to Minimal QG	Beckie Olson	Information Management

# **Alternate Names**

**Site Name:** Teds Engine Service Inc

**Location:** 5 2nd St NE

Dilworth MN, 56529

Clay County

Red River of the North Watershed Name:

(Upper)

Watershed Code: 09020104 46.87664 Latitude: Longitude: -96.70019

**Coordinate Collection** Address Matching House

Method: Number **Currently Active?** 

**Industry Classification:** Machine Shops

### Activities at this site

### 

Hazardous Waste, Small to Minimal QG -

MND985709021

Teds Engine Service Inc

Inactive

This facility creates some quantity of hazardous waste, but it is smaller than a Large Quantity Generator.

# **Compliance & Enforcement Detail**

#### Inspections

There are no records of inspections at this site

#### **Enforcement Activities**

There are no public records of enforcement activities at this site.

# Want More?

- HW Generator License Application Data 85421
   HW Manifest Report Data MND985709021
   DNR Watershed Summary HUC 09020104

# **Contacts**

#### File Managers

Contact these MPCA staff if you would like to review our files.

Program Area	Contact
Hazardous Waste	<u>Dianne Mitzuk</u>

#### **Program Contacts**

Contact these MPCA staff if you have more specific questions about these activities.

ID	Type	Contact	Contact Description
MND985709021	Hazardous Waste, Small to Minimal QG	Beckie Olson	Information Management

# **Alternate Names**

**Site Name:** Dr Jeffrey Harvey - Moorhead

**Location:** Professional Center Ste 1

Oakport Township MN, 56560

Clay County

Red River of the North Watershed Name:

(Upper) 09020104 46.89274

Latitude: Longitude: -96.69105

**Coordinate Collection** Address Matching House

Method: Number **Currently Active?** 

**Industry Classification:** Offices of Dentists

### Activities at this site

### 

Hazardous Waste, Small to Minimal QG -

MND985738467

Watershed Code:

Dr Jeffrey Harvey - Moorhead

Inactive

This facility creates some quantity of hazardous waste, but it is smaller than a Large Quantity Generator.

# **Compliance & Enforcement Detail**

#### Inspections

There are no records of inspections at this site

#### **Enforcement Activities**

There are no public records of enforcement activities at this site.

# Want More?

- HW Generator License Application Data 84249
   HW Manifest Report Data MND985738467
   DNR Watershed Summary HUC 09020104

# **Contacts**

#### File Managers

Contact these MPCA staff if you would like to review our files.

Program Area	Contact
Hazardous Waste	<u>Dianne Mitzuk</u>

#### **Program Contacts**

Contact these MPCA staff if you have more specific questions about these activities.

ID	Type	Contact	Contact Description
MND985738467	Hazardous Waste, Small to Minimal QG	Beckie Olson	Information Management

# **Alternate Names**

**Site Name:** Debates Todd E Dr Dds

**Location:** Professional Ctr Ste 6 Holiday

Oakport Township MN, 56560

Clay County

Red River of the North (Upper) Watershed Name:

**Watershed Code:** 09020104 Latitude: 46.89274 -96.69105 Longitude:

**Coordinate Collection** Address Matching House

Method: Number

**Currently Active?** No

**Industry Classification:** HEALTH SERVICES

### Activities at this site

### ► Hazardous Waste

MND985739945 Hazardous Waste, Small to Minimal QG -

Debates Todd E Dr Dds

Inactive

This facility creates some quantity of hazardous waste, but it is smaller than a Large Quantity Generator.

# **Compliance & Enforcement Detail**

### Inspections

There are no records of inspections at this site

#### **Enforcement Activities**

There are no public records of enforcement activities at this site.

# Want More?

- HW Generator License Application Data 83881
   HW Manifest Report Data MND985739945
- DNR Watershed Summary HUC 09020104

# **Contacts**

#### File Managers

Contact these MPCA staff if you would like to review our files.

Program Area	Contact
Hazardous Waste	<u>Dianne Mitzuk</u>

### **Program Contacts**

Contact these MPCA staff if you have more specific questions about these activities.

ID	Type	Contact	Contact Description
MND985739945	Hazardous Waste, Small to Minimal QG	Beckie Olson	Information Management

### **Alternate Names**

**Site Name:** A & R Services **Location:** 400 Center Ave W

Dilworth MN, 56529 Clay County

Red River of the North Watershed Name:

(Upper) Watershed Code: 09020104 46.87652 Latitude: Longitude: -96.70895

**Coordinate Collection** Address Matching House

Method: Number **Currently Active?** 

**Industry Classification:** Welding repair

### Activities at this site

### 

MND985750330 Hazardous Waste, Small to Minimal QG -

A & R Services

Inactive

This facility creates some quantity of hazardous waste, but it is smaller than a Large Quantity Generator.

# **Compliance & Enforcement Detail**

#### Inspections

There are no records of inspections at this site

#### **Enforcement Activities**

There are no public records of enforcement activities at this site.

# Want More?

- HW Generator License Application Data 81153
   HW Manifest Report Data MND985750330
   DNR Watershed Summary HUC 09020104

# **Contacts**

#### File Managers

Contact these MPCA staff if you would like to review our files.

Program Area	Contact
Hazardous Waste	<u>Dianne Mitzuk</u>

#### **Program Contacts**

Contact these MPCA staff if you have more specific questions about these activities.

ID	Type	Contact	Contact Description
MND985750330	Hazardous Waste, Small to Minimal QG	Beckie Olson	Information Management

# **Alternate Names**

MNDOT District 4a Dilworth Truck **Site Name:** 

Station

**Location:** 600 Center Ave Dilworth MN, 56529

Clay County

Red River of the North (Upper) Watershed Name:

**Watershed Code:** 09020104 46.87652 Latitude: Longitude: -96.71163

**Coordinate Collection** 

Method:

Address Matching House Number

**Currently Active?** 

Industry Regulation and Administration of Transportation Programs **Classification:** 

# Activities at this site

#### ► Hazardous Waste

Hazardous Waste, Small to Minimal OG -

MND985753169

MNDOT District 4a Dilworth Truck Station

Inactive

This facility creates some quantity of hazardous waste, but it is smaller than a Large Quantity Generator.

# **Compliance & Enforcement Detail**

#### Inspections

There are no records of inspections at this site

### **Enforcement Activities**

There are no public records of enforcement activities at this site.

### Want More?

- HW Generator License Application Data 84767
- HW Manifest Report Data MND985753169
  DNR Watershed Summary HUC 09020104

### **Contacts**

# File Managers

Contact these MPCA staff if you would like to review our files.

D	Contact
Program Area	Contact
Hazardous Waste	<u>Dianne Mitzuk</u>

#### **Program Contacts**

Contact these MPCA staff if you have more specific questions about these activities.

ID	Туре	Contact	Contact Description
MND985753169	Hazardous Waste, Small to Minimal QG	Beckie Olson	Information Management

### **Alternate Names**

Site Name:

BNSF RR - Dilworth - County

Road 9

**Location:** County Road 9

Dilworth MN, 56529

Clay County

Watershed Name: Red River of the North (Upper)

 Watershed Code:
 09020104

 Latitude:
 46.87481

 Longitude:
 -96.69493

Coordinate Collection Address Matching House

Method: Number Currently Active? Yes

Industry Classification: Line-Haul Railroads

#### Activities at this site

### ► Hazardous Waste

Hazardous Waste, Small to Minimal QG - MND985758341

BNSF RR - Dilworth - County Road 9

Active

This facility creates some quantity of hazardous waste, but it is smaller than a Large Quantity Generator.

Hazardous Waste, Small to Minimal QG -

MND981536014

Burlington Northern Railroad - Dilworth

Inactive

This facility creates some quantity of hazardous waste, but it is smaller than a Large Quantity Generator.

# **Compliance & Enforcement Detail**

### Inspections

ID	Туре	Inspection Type	Inspection Date
MND981536014	Hazardous Waste, Small to Minimal QG	Other	03/25/93
MND985758341	Hazardous Waste, Small to Minimal QG	Compliance Evaluation Inspection	07/31/07

### **Enforcement Activities**

There are no public records of enforcement activities at this site.

### Want More?

- HW Generator License Application Data 126415
- HW Generator License Application Data 119520
- HW Manifest Report Data MND985758341
- HW Manifest Report Data MND981536014
- DNR Watershed Summary HUC 09020104

# **Contacts**

#### File Managers

Contact these MPCA staff if you would like to review our files.

Program Area	Contact
Hazardous Waste	<u>Dianne Mitzuk</u>

#### **Program Contacts**

Contact these MPCA staff if you have more specific questions about these activities.

** * * * *			
ID	Туре	Contact	Contact Description
MND981536014	Hazardous Waste, Small to Minimal QG	Beckie Olson	Information Management
MND985758341	Hazardous Waste, Small to Minimal QG	Beckie Olson	Information Management

### **Alternate Names**

**Site Name:** Holiday Printing & Supply

**Location:** Holiday Mall Shopping Center

Oakport Township MN, 56560

Clay County

Red River of the North Watershed Name:

(Upper) 09020104 46.89274

-96.69105

**Coordinate Collection** Address Matching House

Method: Number

**Currently Active?** 

**Industry Classification:** PRINTING AND PUBLISHING

#### Activities at this site

### 

Hazardous Waste, Small to Minimal QG -

MNNONGEN517

**Watershed Code:** 

Latitude: Longitude:

Holiday Printing & Supply

Inactive

This facility creates some quantity of hazardous waste, but it is smaller than a Large Quantity Generator.

# **Compliance & Enforcement Detail**

#### Inspections

There are no records of inspections at this site

#### **Enforcement Activities**

There are no public records of enforcement activities at this site.

# Want More?

- HW Generator License Application Data 84296
   HW Manifest Report Data MNNONGEN517
   DNR Watershed Summary HUC 09020104

# **Contacts**

#### File Managers

Contact these MPCA staff if you would like to review our files.

Program Area	Contact
Hazardous Waste	<u>Dianne Mitzuk</u>

#### **Program Contacts**

Contact these MPCA staff if you have more specific questions about these activities.

ID	Type	Contact	Contact Description
MNNONGEN517	Hazardous Waste, Small to Minimal QG	Beckie Olson	Information Management

# **Alternate Names**

L Harrington Studio Of **Site Name:** 

Photography

RR 3 Box 261 **Location:** Oakport Township MN, 56560

Clay County

Red River of the North (Upper) Watershed Name:

**Watershed Code:** 09020104 46.89274 Latitude: Longitude: -96.69105

**Coordinate Collection** Address Matching House

Method: Number **Currently Active?** No

**Industry Classification:** 

### Activities at this site

### 

MNNONGEN632 Hazardous Waste, Small to Minimal QG -

L Harrington Studio Of Photography

Inactive

This facility creates some quantity of hazardous waste, but it is smaller than a Large Quantity Generator.

# **Compliance & Enforcement Detail**

#### Inspections

There are no records of inspections at this site

#### **Enforcement Activities**

There are no public records of enforcement activities at this site.

# Want More?

- HW Generator License Application Data 84545
   HW Manifest Report Data MNNONGEN632
   DNR Watershed Summary HUC 09020104

# **Contacts**

#### File Managers

Contact these MPCA staff if you would like to review our files.

Program Area	Contact
Hazardous Waste	<u>Dianne Mitzuk</u>

#### **Program Contacts**

Contact these MPCA staff if you have more specific questions about these activities.

ID	Type	Contact	Contact Description
MNNONGEN632	Hazardous Waste, Small to Minimal QG	Beckie Olson	Information Management

# **Alternate Names**

**Site Name:** Protech Autobody **Location:** 140 County Road 9

Moorhead Township MN, 56529

Clay County

Watershed Name: Red River of the North (Upper)

**Watershed Code:** 09020104 46.89070 Latitude: Longitude: -96.71506

**Coordinate Collection** 

Method:

Address Matching House Number

**Currently Active?** 

**Industry** Automotive Body, Paint, and Interior

Repair and Maintenance Classification:

### Activities at this site

#### Hazardous Waste

Hazardous Waste, Small to Minimal QG -Protech Autobody

MNR000055905

Inactive

This facility creates some quantity of hazardous waste, but it is smaller than a Large Quantity Generator.

# **Compliance & Enforcement Detail**

#### Inspections

ID	Туре	Inspection Type	Inspection Date
MNR000055905	Hazardous Waste, Small to Minimal QG	Compliance Evaluation Inspection	07/12/00

#### **Enforcement Activities**

There are no public records of enforcement activities at this site.

### Want More?

- HW Generator License Application Data 85095
   HW Manifest Report Data MNR000055905
- DNR Watershed Summary HUC 09020104

### **Contacts**

#### File Managers

Contact these MPCA staff if you would like to review our files.

Contact mese in Cristay if you would take to review our fites.	
Program Area	Contact
Hazardous Waste	<u>Dianne Mitzuk</u>

### **Program Contacts**

Contact these MPCA staff if you have more specific questions about these activities.

ID ID	Type	Contact	Contact Description
MNR000055905	Hazardous Waste, Small to Minimal QG	Beckie Olson	Information Management

### **Alternate Names**

**Site Name:** Elliott Transport Systems Inc

4101 32nd Ave S **Location:** 

Moorhead MN, 56560

Clay County

Watershed Name: Red River of the North (Upper)

**Watershed Code:** 09020104 46.84138 Latitude: Longitude: -96.71241

**Coordinate Collection** 

Method:

Address Matching House Number

**Currently Active?** 

**Industry** General Freight Trucking, Long-Distance, Truckload **Classification:** 

### Activities at this site

#### Nazardous Waste

Elliott Transport Systems Inc

Hazardous Waste, Small to Minimal QG -

MNR000117275

Active

This facility creates some quantity of hazardous waste, but it is smaller than a Large Quantity Generator.

# **Compliance & Enforcement Detail**

#### Inspections

ID	Type	Inspection Type	Inspection Date
MNR000117275	Hazardous Waste, Small to Minimal QG	Compliance Evaluation Inspection	03/18/03

#### **Enforcement Activities**

There are no public records of enforcement activities at this site.

### Want More?

- HW Generator License Application Data 260953
   HW Manifest Report Data MNR000117275
- DNR Watershed Summary HUC 09020104

### **Contacts**

#### File Managers

Contact these MPCA staff if you would like to review our files.

Program Area	Contact
Hazardous Waste	<u>Dianne Mitzuk</u>

### **Program Contacts**

Contact these MPCA staff if you have more specific questions about these activities.

ID T	Туре	Contact	Contact Description
MNR000117275	Hazardous Waste, Small to Minimal QG	Beckie Olson	Information Management

### **Alternate Names**

**Site Name:** TR Services Inc **Location:** 816 9th Ave NE

Dilworth MN, 56529 Clay County

Red River of the North Watershed Name: (Upper)

Watershed Code: 09020104 46.88478 Latitude: Longitude: -96.69245

**Coordinate Collection** Address Matching House

Method: Number

Yes **Currently Active?** 

**Industry Classification:** 

### Activities at this site

### 

MNS000102798 Hazardous Waste, Small to Minimal QG -

TR Services Inc

Active

This facility creates some quantity of hazardous waste, but it is smaller than a Large Quantity Generator.

# **Compliance & Enforcement Detail**

#### Inspections

There are no records of inspections at this site

#### **Enforcement Activities**

There are no public records of enforcement activities at this site.

# Want More?

- HW Generator License Application Data 284418
   HW Manifest Report Data MNS000102798
   DNR Watershed Summary HUC 09020104

# **Contacts**

#### File Managers

Contact these MPCA staff if you would like to review our files.

Program Area	Contact
Hazardous Waste	<u>Dianne Mitzuk</u>

#### **Program Contacts**

Contact these MPCA staff if you have more specific questions about these activities.

ID	Type	Contact	Contact Description
MNS000102798	Hazardous Waste, Small to Minimal QG	Beckie Olson	Information Management

# **Alternate Names**

**Site Name:** Pioneer Hi-Bred International Inc

**Location:** 4050 30th Ave S

Moorhead MN, 56560

Clay County

**Watershed Name:** Red River of the North (Upper)

**Watershed Code:** 09020104 46.84311 Latitude: Longitude: -96.71526

**Coordinate Collection** 

Method:

Address Matching House Number

**Currently Active?** 

**Industry Classification:** Nursery, Garden Center, and Farm

Supply Stores

### Activities at this site

### 

Hazardous Waste, Small to Minimal QG -

MNS000137612

Pioneer Hi-Bred International Inc

Active

This facility creates some quantity of hazardous waste, but it is smaller than a Large Quantity Generator.

# **Compliance & Enforcement Detail**

#### Inspections

There are no records of inspections at this site

#### **Enforcement Activities**

There are no public records of enforcement activities at this site.

# Want More?

- HW Generator License Application Data 54606449
   HW Manifest Report Data MNS000137612
   DNR Watershed Summary HUC 09020104

# **Contacts**

#### File Managers

Contact these MPCA staff if you would like to review our files.

Program Area	Contact
Hazardous Waste	<u>Dianne Mitzuk</u>

#### **Program Contacts**

Contact these MPCA staff if you have more specific questions about these activities.

ID	Type	Contact	Contact Description
MNS000137612	Hazardous Waste, Small to Minimal QG	Beckie Olson	Information Management

# **Alternate Names**

Site Name: Donovan Truck & Trailer Repair

]

**Location:** 110 County Road 9

Moorhead Township MN, 56529

Clay County

Watershed Name: Red River of the North (Upper)

 Watershed Code:
 09020104

 Latitude:
 46.89070

 Longitude:
 -96.71506

**Coordinate Collection** 

Method:

Address Matching House Number

Currently Active?

Industry Classification: All Other Automotive Repair and

Maintenance

# Activities at this site

#### 

Hazardous Waste, Small to Minimal QG -

MNS000140699

Donovan Truck & Trailer Repair Inc

Inactive

This facility creates some quantity of hazardous waste, but it is smaller than a Large Quantity Generator.

# **Compliance & Enforcement Detail**

#### Inspections

There are no records of inspections at this site

#### **Enforcement Activities**

There are no public records of enforcement activities at this site.

### Want More?

- HW Generator License Application Data 55124919
- HW Manifest Report Data MNS000140699
- DNR Watershed Summary HUC 09020104

### **Contacts**

#### File Managers

Contact these MPCA staff if you would like to review our files.

Program Area	Contact
Hazardous Waste	<u>Dianne Mitzuk</u>

### **Program Contacts**

Contact these MPCA staff if you have more specific questions about these activities.

ID ID	Туре	Contact	Contact Description
MNS000140699	Hazardous Waste, Small to Minimal QG	Beckie Olson	Information Management

### **Alternate Names**

Site Name: MNDOT D4 Moorhead

**Location:** 2951 41 1/2 St S

Moorhead MN, 56560

Clay County

Watershed Name: Red River of the North (Upper)

 Watershed Code:
 09020104

 Latitude:
 46.84466

 Longitude:
 -96.70925

**Coordinate Collection** 

Method:

Address Matching House Number

Currently Active? Ye

Industry Regulation and Administration of Classification: Regulation Programs

### Activities at this site

#### Nazardous Waste

Hazardous Waste, Small to Minimal QG -

MNS000151522

MNDOT D4 Moorhead

Active

This facility creates some quantity of hazardous waste, but it is smaller than a Large Quantity Generator.

# **Compliance & Enforcement Detail**

#### Inspections

There are no records of inspections at this site

#### **Enforcement Activities**

There are no public records of enforcement activities at this site.

### Want More?

- HW Generator License Application Data 57401104
- HW Manifest Report Data MNS000151522
- DNR Watershed Summary HUC 09020104

### **Contacts**

### File Managers

Contact these MPCA staff if you would like to review our files.

Program Area	Contact
Hazardous Waste	<u>Dianne Mitzuk</u>

### **Program Contacts**

Contact these MPCA staff if you have more specific questions about these activities. No program contact has been designated for this site.

# **Alternate Names**

Commercial East Acres Truck **Site Name:** 

Plaza

See location description Location:

Glyndon Township MN, 56547

Clay County

Red River of the North (Upper) **Watershed Name:** 

**Watershed Code:** 09020104 46.83949 Latitude: Longitude: -96.64970

**Coordinate Collection** 

Method:

Digitized-DRG

Yes **Currently Active?** 

**Industry Classification:** 

#### Activities at this site

### 

State Assessment Site -Commercial East Acres Truck Plaza

Inactive

Site Assessment program staff do the first investigation of sites that could be threats to human health or the environment. If they perceive such a threat, program staff will refer the site to the appropriate cleanup program.

VP7221

Voluntary Investigation & Cleanup (VIC) -

Commercial East Acres #2

Active

Action	Effective Start	Effective End
VIC Program Participation Dates	10/11/2005	12/28/2005

VP7220 Voluntary Investigation & Cleanup (VIC) -

Commercial East Acres Truck Plaza

Inactive

Action	Effective Start	Effective End
VIC Program Participation Dates	08/13/1996	06/27/1996
No Association Determination Issued		10/10/1999

# **Compliance & Enforcement Detail**

### Inspections

There are no records of inspections at this site

# **Enforcement Activities**

There are no public records of enforcement activities at this site.

### Want More?

- Voluntary Investigation & Cleanup (VIC) Data VP7221
   Voluntary Investigation & Cleanup (VIC) Data VP7220
- DNR Watershed Summary HUC 09020104

#### **Contacts**

### File Managers

Contact these MPCA staff if you would like to review our files.

33 3 3	
Program Area	Contact
Investigation & Cleanup	<u>Dianne Mitzuk</u>

#### **Program Contacts**

Contact these MPCA staff if you have more specific questions about these activities.

ID	Type	Contact	Contact Description
REM01356	State Assessment	<u>David</u>	Information
	Site	<u>Moore</u>	Management

# **Alternate Names**

ID	Туре	Alternate Name or ID	Description
REM01356	State Assessment Site	MNSR00001408	EPA ID
REM01356	State Assessment Site	4586	MES Link ID
VP7220	Voluntary Investigation & Cleanup (VIC)	MNSR00001408	EPA ID
VP7220	Voluntary Investigation & Cleanup (VIC)	4586	MES Link ID
VP7221	Voluntary Investigation & Cleanup (VIC)	4586	MES Link ID

Former Owner:

Strata Corp

Site Name: Dilworth Dump

**Location:** See location description

Moorhead Township MN,

56529 Clay County

Watershed Name: Red River of the North

(Upper) 09020104

 Watershed Code:
 09020104

 Latitude:
 46.87024

 Longitude:
 -96.72119

**Coordinate Collection** 

Method:

Digitized-DRG

No

**Currently Active?** 

**Industry Classification:** 

# Activities at this site

# 

Unpermitted Dump Site - REM03911

Dilworth Dump

Inactive

Unpermitted dumps are usually old farm or municipal disposal sites that accepted household waste. Many of these predate the existence of the Minnesota Pollution Control Agency.

# **Compliance & Enforcement Detail**

### Inspections

There are no records of inspections at this site

#### **Enforcement Activities**

There are no public records of enforcement activities at this site.

### Want More?

• DNR Watershed Summary - HUC 09020104

# **Contacts**

#### File Managers

Contact these MPCA staff if you would like to review our files.

Program Area	Contact
Investigation & Cleanup	<u>Dianne Mitzuk</u>

#### **Program Contacts**

Contact these MPCA staff if you have more specific questions about these activities.

ID	Type	Contact	Contact Description
REM03911	Unpermitted Dump Site	David Moore	Information Management

# **Alternate Names**

ID	Type	Alternate Name or ID	Description
REM03911	Unpermitted Dump Site	1492	MES Link ID

#### Former Owner:

There are no records of former owner names.

Site Name: Sabin Dump

**Location:** See location description

Kurtz Township MN, 56580

Clay County

Watershed Name: Red River of the North

 Watershed Code:
 (Upper)

 Watershed Code:
 09020104

 Latitude:
 46.78690

 Longitude:
 -96.67925

**Coordinate Collection** 

Method:

Digitized-DRG

Currently Active? No

**Industry Classification:** 

### Activities at this site

### 

**Unpermitted Dump Site -** REM04970

Sabin Dump

Inactive

Unpermitted dumps are usually old farm or municipal disposal sites that accepted household waste. Many of these predate the existence of the Minnesota Pollution Control Agency.

# **Compliance & Enforcement Detail**

### Inspections

There are no records of inspections at this site

#### **Enforcement Activities**

There are no public records of enforcement activities at this site.

### Want More?

• DNR Watershed Summary - HUC 09020104

# **Contacts**

# File Managers

Contact these MPCA staff if you would like to review our files.

Program Area	Contact
Investigation & Cleanup	<u>Dianne Mitzuk</u>

#### **Program Contacts**

Contact these MPCA staff if you have more specific questions about these activities.

ID	Type	Contact	Contact Description
REM04970	Unpermitted Dump Site	David Moore	Information Management

### **Alternate Names**

ID	Туре	Alternate Name or ID	Description
REM04970	Unpermitted Dump Site	1491	MES Link ID

#### Former Owner:

There are no records of former owner names.

# North Dakota LUST Information

acility	I Site Name	Location A	Address	Location City	Owner Name	Owner	Address	Status	Status Date	Event
ucinty	one Hame	Location	iuui c33	Oity	Owner Name	Owner	Addi C33	Otatus	Date	ID
					BP Amoco Maintenance Department Twin Cities					
10630	Standard Oil Bulk Facilty	Adams St and Railroad Ave North Main Street	Adams ND 58210 Alamo ND 58830	Adams	Termin	2299 W County Road C	Roseville MN 55113	General Correspondence	6/13/2006	882
2197	Alamo Farmers Coop	North Main Street	Alamo ND 56650	Alamo	Samuel and Rockey Hewson	2390 SW Highway 97	Madras OR 97741	Site Cleanup Completed	9/18/1990	275
915	R and L Oil	Highway 85 and Simpson Avenue	Alexander ND 58831	Alexander	R and L Oil	Hiway 85 and Simpson Avenue	Alexander ND 58831	Site Cleanup Completed	9/20/1990	331
2349	Ernest Bakke Farm	Alkabo	Alkabo ND 58832	Alkabo	Ernest Bakke	Alkabo	Alkabo ND 58832	Site Cleanup Completed	12/4/1992	
5156	Ham Oil	Hwy 32 and Main Street	Aneta ND 58212	Aneta	Myron Ham	PO Box 375	Aneta ND 58212	Site Cleanup Completed	10/15/1998	
2590	Tennyson Garage	110 Main Street	Antler ND 58711	Antler	Ronald McKay	Box 191	Westhope ND 58793	Site Cleanup Completed	8/31/1999	
3512	Charlies Standard	Box 711	Arnegard ND 58835	Arnegard	Charles Mosby	Box 711	Arnegard ND 58835	Site Cleanup Completed	11/27/1990	523
			-				- J			
1477	Cenex	510 Main	Arthur ND 58006	Arthur	Arthur Area Development Corporation	PO Box 98	Arthur ND 58006	Site Cleanup Completed	3/25/1998	666
2240	Strata Arvilla Gravel Pit	Arvilla	Arvilla ND 58214	Arvilla	Strata Corporation	PO Box 1676	Grand Forks ND 58206	Site Cleanup Completed	4/30/1991	542
1259	Willies Service	124 E Main	Ashley ND 58413	Ashley	William Jangula	124 E Main	Ashley ND 58413	Site Cleanup Completed	7/30/1994	384
631	Cenex	631 West Main	Ashley ND 58413	Ashley	Cenex Harvest States Cooperatives	PO Box 768	Eureka SD 57437	Site Cleanup Completed	10/28/1998	639
2242	Johnson Oil Company	Main Street	Ayr ND 58007	Ayr	Keith Johnson	1534 North 1st Avenue	Fargo ND 58102	Site Cleanup Completed	7/10/1999	
2468	Marlen Coleman Farm	PO Box 146	Baldwin ND 58521	Baldwin	Marlen Coleman	PO Box 146	Baldwin ND 58521	Site Cleanup Completed	11/27/1990	495
2295	Petes Gas and Service	Hiway 52	Balfour ND 58712	Balfour	Cliff Hoffer	Highway 52	Balfour ND 58712	Site Cleanup Completed	9/20/1994	15
9999	Balta Lust Site	Main Street	Balta ND 58313	Balta	Balta LUST Site	Dave Koble	Hensel ND 58241	Site Investigation Continuing	6/24/1999	482
2831	Flying J Travel Plaza	I- 94 and Highway 16	Beach ND 58621	Beach	C F J Properties Attn Environmental Coordinator	333 West Center Street	North Salt Lake UT 84054	Site Investigation Continuing	9/20/2005	29
1841	Sinclair	115 Main Street	Beach ND 58621	Beach	Marman Plumbing and General construction	PO Box 726	Beach ND 58621	Site Cleanup Completed	5/3/1991	49
125	Mon-Dak oil	I-94 &Hwy 16	Beach ND 58621	Beach	Farmers Union Oil Company	90 N 1st St	Beach ND 58621	Site Cleanup Completed	12/13/1991	599
1479	Farmers Union Oil Company	90 1st Street North	Beach ND 58621	Beach	Farmers Union Oil Company	90 N 1st St	Beach ND 58621	Site Cleanup Completed	6/24/1998	
125	Farmers Union Oil Company	I-94 and ND 16	Beach ND 58621	Beach	Farmers Union Oil Company	90 N 1st St	Beach ND 58621	General Correspondence	3/28/2007	923
10062	Azure Store	Box 154	Belcourt ND 58316	Belcourt	Azure Store	Box 81 Rt 1	Belcourt ND 58316	Site Cleanup Completed	9/18/1998	724
10569	Facility Management BIA	Box 60	Belcourt ND 58316	Belcourt	BIA Turtle Mountain Agency	PO Box 60 Admin Bldg	Belcourt ND 58316	Monitoring	2/4/2003	
10081	Redmens Service	Hwy 5	Belcourt ND 58316	Belcourt	Edward Brien	PO Box 431	Belcourt ND 58316	Confirmed Release	9/24/1998	872
10578	Law Enforcement (BIA) Turtle Mt	PO Box 60	Belcourt ND 58316	Belcourt	BIA Turtle Mountain Agency	PO Box 60 Admin Bldg	Belcourt ND 58316	Monitoring	2/4/2003	873
10579	Bus Garage BIA Turtle Mt	Bldg 156	Belcourt ND 58316	Belcourt	BIA Turtle Mountain Agency	PO Box 60 Admin Bldg	Belcourt ND 58316	Confirmed Release	8/14/1997	874
2462	Pool Company	Old East Highway 10	Belfield ND 58622	Belfield	Pool Well Services	PO Box 4271	Houston TX 77210	Site Cleanup Completed	12/2/1987	60
6216	PrairieTruck Stop	Hwy 85N	Belfield ND 58622	Belfield	Doug Herauf	Dickinson	Bismarck ND 58502	Site Cleanup Completed	8/21/1992	124
6129	Meridian Oil Incorporated	Hwy 85 North	Belfield ND 58622	Belfield	James Roberts	PO Box 787	Dickinson ND 58602	Site Cleanup Completed	4/13/1993	165
5929	Trident Commercial Park	500 NE 6th Street	Belfield ND 58622	Belfield	Trident Commercial Park	PO Box 2120	Dickinson ND 58602	Site Cleanup Completed	6/9/1994	215
1800	City of Belfield		Belfield ND 58622	Belfield	City of Belfield	Box 5	Belfield ND 58622	Site Cleanup Completed	5/18/1990	300
					BP Amoco Maintenance Department Twin Cities					
1321	Amoco Service Station 5878	I-94 and US 85	Belfield ND 58622	Belfield	Termin	2299 W County Road C	Roseville MN 55113	Site Cleanup Completed	4/19/1996	
3767	Dans Interstate Conoco	901 Highway 85 North	Belfield ND 58622	Belfield	Dan Heiser	PO Box 1	Belfield ND 58622	Site Cleanup Completed	5/4/1993	509
1021	Farmers Union Oil Company	201 Highway 10 East	Belfield ND 58622	Belfield	Creative Energy	PO Box 1557	Jamestown ND 58402	Site Cleanup Completed	6/25/1998	648
1604	Minot Air Force Base	M L F C-11	Benedict ND 58716	Benedict	5 BW/CC	320 Peacekeeper Place	Minot AFB ND 58705	Site Cleanup Completed	8/18/1998	672
435	Deaver Oil Company	BOX 187	Berthold ND 58718	Berthold	Deaver Oil Company	Box 187	Berthold ND 58718	Site Cleanup Completed	6/27/1991	119
		a. •	5 1 1 ND 50700			43705 NW 040V		00		
1768	Upper Souris Natl Wildlife Refuge	Shop Area	Foxholm ND 58738	Foxholm	Upper Souris National Wildlife Refuge	17705 NW 212th	Berthold ND 58718	Site Cleanup Completed	9/23/1993	375
1961	A and D Service Repair Center	S Main	Berthold ND 58718	Berthold	A and D Service Repair Center	Box 242	Berthold ND 58718	Site Investigation Continuing	9/5/1997	461
293	Dakota Gasification Company	PO Box 1149	Beulah ND 58523	Beulah	Knife	420 County Road 26	Beulah ND 58523	Site Cleanup Completed	4/23/1998	
3461	Downtown Conoco	22 East Main	Beulah ND 58523	Beulah	Downtown Conoco	202 East Main	Beulah ND 58523	Site Cleanup Completed	8/7/1991	779
3604	Edlund Motor Company	Main Street	Binford ND 58416	Binford	Edlund Motor Co.	Box 68	Binford ND 58416	Site Cleanup Completed	7/1/1999	
69	City of Bismarck Police Dept.	700 south 9th Street	Bismarck ND 58501	Bismarck	City of Bismarck Police Department	700 South 9th Street	Bismarck ND 58501	Site Investigation Completed	4/27/1989	9
545	United Parcel Service	3814 Franklin	Bismarck ND 58501	Bismarck	United Parcel Service	2535 Gomez Avenue	Omaha NE 68107	Site Cleanup Completed	12/9/1991	12
100	North and Imparation of Comme	2220 Contuny Avenue	Piemerak ND EGEO	Diamer	Northern Improvement Company	PO Pov 1254	Diameral, ND 50504	Sito Cloonup Camplated	0/45/4000	
168 315	Northern Improvement Company	3320 Century Avenue 2110 North 12th	Bismarck ND 58501 Bismarck ND 58502	Bismarck	Northern Improvement Company  Landers Interstate Service	PO Box 1254 PO Box 569	Bismarck ND 58501	Site Cleanup Completed Site Cleanup Completed	9/15/1998	44
315	Landers Interstate Service	2110 NOT(II 12(II	DISTILLICK IND 56502	Bismarck	Landers interstate Service	PO B0X 509	Bismarck ND 58502	Site Cleanup Completed	2/1/1991	63
3619	Johnnies Service	234 West Main Avenue	Bismarck ND 58501	Bismarck	ND Department of Transportation	608 E Boulevard Avenue	Bismarck ND 58505	Site Cleanup Completed	8/31/1993	
2234	Mohler Oil Bulk Plant	2116 Front Street	Bismarck ND 58501	Bismarck	James Mohler	PO Box 48	Bismarck ND 58501	Site Cleanup Completed	1/22/1998	98
600	J and D Service	7th and Bowen	Bismarck ND 58501	Bismarck	James Mohler	PO Box 48	Bismarck ND 58501	Site Cleanup Completed	12/12/2006	126
1109	General Store	220 East Main	Bismarck ND 58501	Bismarck	J and L Development Inc	1409 Bayview court	Bismarck ND 58501	Site Cleanup Completed	6/9/1999	209
54	Jims Ready Mix Inc	300 South 26th Street	Bismarck ND 58502	Bismarck	Jims Ready Mix Inc	PO Box 881	Bismarck ND 58502	Site Cleanup Completed	8/11/1994	228
1322	Amoco SS 5876	406 N 6th Street	Bismarck ND 58501	Bismarck	Wonnenberg of Jamestown LLC	PO Box 490	Bismarck ND 58502	Site Cleanup Completed	7/14/1990	
	00	COO Foot Books and Assess	Discount ND F0F00	-	Otata of North Delector	COO Foot Poulous of Asses	Di LAID FORO	0.4- 0.4	107115	
761	State Capitol Maintenance Shop	600 East Boulavard Avenue	Bismarck ND 58502	Bismarck	State of North Dakota	600 East Boulevard Avenue	Bismarck ND 58502	Site Cleanup Completed	10/7/1988	
1349	Amoco S S 8524	1304 Interchange Avenue	Bismarck ND 58501	Bismarck	Tim Wonnenberg	2921 N 11th Street	Bismarck ND 58503	Site Investigation Continuing	3/1/2002	285
117	Northbrook Amoco	1903 North Washington	Bismarck ND 58501	Bismarck	Missouri Valley Petroleum Inc. (MVP)	1722 Mandan Avenue	Mandan ND 58554	Site Cleanup Completed	1/25/1996	287

-:::-	. Che News		A daluara	Location			dduaaa	Otatana	Status	Even
cility		Location A		City	Owner Name	Owner A		Status	Date	ID
2281	Apple Creek Country Club	RR5 Box 158	Bismarck ND 58501	Bismarck	Apple Creek Country Club	PO Box 1611	Bismarck ND 58501	Site Cleanup Completed	5/12/1992	288
302	Ziegler Building Center	2220 Bismarck Expressway	Bismarck ND 58501	Bismarck	Ziegler Building Center	2220 Bismarck Expressway	Bismarck ND 58501	Site Cleanup Completed	9/13/1991	316
1103	Mini Mart 761	1115 Interstate Avenue	Bismarck ND 58501	Bismarck	J and L Development Inc	1409 Bayview court	Bismarck ND 58501	Site Investigation Continuing	3/6/2002	
815	Wilhelm Inc	100 West Broadway	Bismarck ND 58501	Bismarck	Wilhelm Inc	100 West Broadway	Bismarck ND 58501	Site Cleanup Completed	10/24/1991	
741	Permans Inc	2308 East Main	Bismarck ND 58501	Bismarck	Perman's Inc	2308 East Main	Bismarck ND 58501	Site Cleanup Completed	12/7/2001	
60	Stan Puklick	83 & Calgary	Bismarck ND 58501	Bismarck	Stan Puklich Chevrolet	83 and Calgary	Bismarck ND 58501	Site Cleanup Completed	3/2/1998	
32	Arrowhead Plaza	220 E Boulevard Ave	Bismarck ND 58502	Bismarck	Pride Karges	220 E Boulevard Ave	Bismarck ND 58501	Site Cleanup Completed	7/16/1988	
13	Melroe Company	536 26th Street	Bismarck ND 58501	Bismarck	Melroe Company	PO Box 1215	Bismarck ND 58501	Site Cleanup Completed	3/15/1995	
	moneo company			Diomaron			Diomaron ND 00001		0/10/1000	
39	Dakota Sand and Gravel	3305 Rock Island place	Bismarck ND 58502	Bismarck	Dakota Sand and Gravel Company	3305 Rock Island Place	Bismarck ND 58501	Site Cleanup Completed	7/21/1992	409
269	Edling Electric Inc	1300 Basin Avenue	Bismarck ND 58504	Bismarck	Edling Electric Inc	1300 Basin Avenue	Bismarck ND 58504	Site Cleanup Completed	9/5/1991	410
13	Melroe Company	536 26th Street	Bismarck ND 58501	Bismarck	Melroe Company	PO Box 1215	Bismarck ND 58501	Site Cleanup Completed	7/22/1992	411
112	General Store Carwash 752	1500 E Main	Bismarck ND 58501	Bismarck	Timothys Nordby	3107 Arizona Drive	Bismarck ND 58501	Site Cleanup Completed	6/14/2005	413
8	City of Bismarck Public works dept	705 South 9th Street	Bismarck ND 58501	Bismarck	Bismarck Public Schools	806 N Washington St	Bismarck ND 58504	Site Cleanup Completed	7/8/1994	418
'64	Hawks Pit Stop	619 Memorial Hwy	Bismarck ND 58501	Bismarck	Marlan Haakenson	115 S Griffin St	Bismarck ND 58504	Site Cleanup Completed	2/9/1995	430
54	A T & T Communications		Bismarck ND 58501	Bismarck	A T and T Communications	20 Independence Blvd.	Warren NJ 07059	Site Cleanup Completed	3/20/1991	487
615	Old National Guard Building	1500 Industrial Drive	Bismarck ND 58502	Bismarck	Metropolitan Federal Bank	215 N 5th	Fargo ND 58108	Site Cleanup Completed	10/30/1990	496
117	GFG Food Service Inc	3500 Saratoga Avenue	Bismarck ND 58501	Bismarck	GFG Food Service Inc	3500 Saratoga Avenue	Bismarck ND 58501	Site Cleanup Completed	8/27/1992	514
61	Farmers Union Oil Company	2006 E Broadway	Bismarck ND 58501	Bismarck	Farmers Union Oil Company	219 N 20th St	Bismarck ND 58502	Site Cleanup Completed	12/9/1992	
505	Village Mart III	818 Main	Bismarck ND 58501	Bismarck	Marcia and John Goodrich	1925 Ramariz	Marysville CA 95901	Site Cleanup Completed	5/15/1996	
106	General Store 758	2103 East Main Avenue	Bismarck ND 58501	Bismarck	Automatic Gas Distributors	8301 E Prentice 202	Englewood CO 80155	Site Cleanup Completed	6/14/2005	
759	Simonson Station Stores Inc	1011 East Main	Bismarck ND 58501	Bismarck	Simonsons Station Stores Inc	PO Box 13197	Grand Forks ND 58208	Site Cleanup Completed	1/6/1990	
2	Supervalu Inc	707 Airport Road	Bismarck ND 58501	Bismarck	Super Valu Stores Inc	707 Airport Road	Bismarck ND 58506	Site Cleanup Completed	11/28/1997	
_	Superior in Superi			Diomaron			Biomarck 112 cocco		11/20/1007	
52	N.D. State Penitentiary	3303 East Main	Bismarck ND 58502	Bismarck	North Dakota State Penitentiary	PO Box 5521	Bismarck ND 58502	Site Cleanup Completed	8/11/1995	625
918	Werners Conoco Service	102 East Main Avenue	Bismarck ND 58502	Bismarck	Werners Conoco Service	102 East Main Avenue	Bismarck ND 58501	Site Cleanup Completed	6/16/1993	
849	Amoco Service Station # 3751	919 S Washington Street	Bismarck ND 58502	Bismarck	Tim Wonnenberg	2921 N 11th Street	Bismarck ND 58503	Site Cleanup Completed	3/16/1999	
510	Pony Express	1101South 12th Street	Bismarck ND 58502	Bismarck	Pony Express	1030 N Parkview	Bismarck ND 58501	Site Cleanup Completed	10/29/1998	
510	1 only Express	110100001112010000	Biolita on 11B cocc	Districtor	. City Expired	1000111 antion	Bisinarck 14B 30301	cite cicanap completed	10/23/1330	- '-'
82	Bismarck Fire Station #2	835 Bismarck Expressway	Bismarck ND 58502	Bismarck	Bismarck Fire Department	1020 East Centeral Avenue	Bismarck ND 58501	Site Cleanup Completed	9/22/1990	754
291	Trucks of Bismarck Inc	2507 Railroad Avenue	Bismarck ND 58502	Bismarck	Trucks of Bismarck Inc	2507 Railroad Avenue	Bismarck ND 58501	Site Cleanup Completed	6/13/1995	
503	Village Mart II	South 12th Street	Bismarck ND 58502	Bismarck	Village Mart II	1020 South 12th Street	Bismarck ND 58501	Site Cleanup Completed	7/9/1998	
.000	rinago marcii			Diomaron			Biomarck 142 cocci	one crowner completes	77071000	, 00
3952	Rausch Furniture	2223 East Rosser	Bismarck ND 58502	Bismarck	Rausch Furniture	2223 East Rosser Avenue	Bismarck ND 58501	Site Cleanup Completed	10/13/1989	782
8808	Harlows Bus Service	3600 East Century Avenue	Bismarck ND 58501	Bismarck	Donna L Hageness	PO Box 414	Rolette ND 58366	Site Cleanup Completed	8/15/1997	
322	Band J Standard	6th Street and Rosser Avenue	Bismarck ND 58502	Bismarck	Wonnenberg of Jamestown LLC	PO Box 490	Bismarck ND 58502	Confirmed Release	9/10/1997	
599	Schneider Service	24th and main	Bismarck ND 58502	Bismarck	James Mohler	PO Box 48	Bismarck ND 58501	Site Cleanup Completed	12/20/1999	
1799	Mini Mart #685	2835 Washington Street	Bismarck ND 58502	Bismarck	Loaf 'n Jug\Mini Mart Inc	442 Keeler Parkway	Pueblo CO 81001	Site Cleanup Completed	5/14/1997	
1755	Will Walt #000	2000 Tradimigran Cricor	Biolita on 11B cocc	District	Loar II oog IIIIII IIIait IIIo	112 11001011 4111114	1 46510 66 61661	cite cicanap completed	5/14/1557	000
3105	United Tribes Technical College	3315 University Drive	Bismarck ND 58504	Bismarck	United Tribes Technical College	3315 University Drive	Bismarck ND 58504	Site Cleanup Completed	9/4/1998	876
799	Mini Mart 685	2835 North Washington St	Bismarck ND 58501	Bismarck	Loaf 'n Jug\Mini Mart Inc	442 Keeler Parkway	Pueblo CO 81001	General Correspondence	10/10/2003	
332	Arrohead Tesoro	220 E Boulevard Ave	Bismarck ND 58502	Bismarck	Pride Karges	220 E Boulevard Ave	Bismarck ND 58501	Site Investigation Continuing	3/28/2008	
103	Best Stop Inc 1	1115 East Interstate Avenue	Bismarck ND 58501	Bismarck	J and L Development Inc	1409 Bayview court	Bismarck ND 58501	Site Cleanup Completed	3/10/2010	
	Book Grop into 1	TTO East interestate / Worlds	Biolita on 11B cocc 1	Diomaron	o and a Bottoropinone inc	1 100 Bay Horr count	Biomarck 112 cocc.	Removal Following Suspected	0/10/2010	0.0
111	Best Stop Inc 2	1320 E Boulevard Avenue	Bismarck ND 58501	Bismarck	J and L Development Inc	1409 Bayview court	Bismarck ND 58501	Release: Petroleum	7/24/2009	944
962	Macs Service	101 East 5th Street	Bottineau ND 58318	Bottineau	Robert Pedie	PO Box 166	Bottineau ND 58318	Site Cleanup Completed	12/5/1992	
1543	Halls Standard	222 West 11th.	Bottineau ND 58318	Bottineau	Halls Standard Tesoro	222 West 11th Street	Bottineau ND 58318	Site Cleanup Completed	6/16/1994	
5.5	J Claridate			Download			_ 51044 .1.2 00010	zaz zazane odnipiotod	0, 10, 1004	200
729	US West Bottineau Central Office	403 StClair Street	Bottineau ND 58318	Bottineau	Qwest	301 West 65th St Room 100	Richfield MN 55423	Site Cleanup Completed	7/29/1992	361
778	Four Seasons Resort	10700 East Lake Loop	Bottineau ND 58318	Bottineau	Bruce Watson	10700 Lake Loop Road	Bottineau ND 58318	Site Cleanup Completed	5/13/1999	
0534		Hiway 5 West	Bottineau ND 58318	Bottineau	Nelson Furniture	Hiway 5 West	Bottineau ND 58318	Site Cleanup Completed	8/1/1989	
,,		.,				.,			2. 7, 1000	500
580	W O Truck Stop	North intersection Hwy 8 and 52	Bowbells ND 58721	Bowbells	Leotis Olney	PO Box 69	Lignite ND 58752	Site Cleanup Completed	10/26/1994	402
35	Farmers Union Oil Company	110 SW 1st Avenue	Bowman ND 58623	Bowman	Farmers Union Oil Company	110 SW 1st Avenue	Bowman ND 58623	Site Cleanup Completed	3/29/1990	
									0.20,.000	
25	North Dakota Dept of Transportation	District Shop Fawyn 95	Bowman ND 58623	Bowman	ND Department of Transportation	608 E Boulevard Avenue	Bismarck ND 58505	Site Cleanup Completed	11/16/1993	3 441
		. ,								
481	Luff Exploration Company Shop	Bowman	Bowman ND 58623	Bowman	Luff Exploration Company	PO Box 628	Bowman ND 58623	Site Cleanup Completed	5/2/1991	457
200	Fix's Oil Company	109 West Highway 12	Bowman ND 58623	Bowman	L & L Service	111 Hwy 12 W	Bowman ND 58623	Site Cleanup Completed	12/16/1998	
								,	. ,	
0099	H & H Service	506 Hwy 12 West	Bowman ND 58623	Bowman	Ella Himebaugh	4065 East University Dr Space 376	Mesa AZ 85205	Site Cleanup Completed	6/27/2000	830
39	Kasowski Gubrud Repair	Box 127	Buffalo ND 58011	Buffalo	Kasowski Gubrud Repair	3406 SE 139th Avenue	Buffalo ND 58011	Site Cleanup Completed	11/12/1991	
0620	•	80 West Main St	Buffalo ND 58011	Buffalo	Buffalo Farm Supply	80 West Main St	Buffalo ND 58011	Site Cleanup Completed	10/29/2004	
566	Butte Motor Company	Main	Butte ND 58723	Butte	Arthur Bauer	PO Box 168	Butte ND 58723	Site Cleanup Completed	10/29/2004	
470	Butte Public School	Butte	Butte ND 58723	Butte	Butte Public School	Butte		Site Cleanup Completed		
		Wallcot	Cummings ND 58223		Farmers Union Elevator	PO Box 116	Butte ND 58723	Site Cleanup Completed	6/24/1992	
60	Farmers Union Oil Company			Cummings			Buxton ND 58218		12/8/1995	
EO	Border Central School	Hwy 20	Calvin ND 58323	Calvin	Border Central School	Hwy 20 PO Box 603	Calvin ND 58323 Cando ND 58324	Site Cleanup Completed	8/9/1991	
	T								6/30/1990	109
353 3759 135	Towner County Farmers Union Oil	County Shop Main Street	Cando ND 58324 Carpio ND 58725	Cando Carpio	Towner County Farmers Union Oil (Carpio)	28101 Highway 2 West	Berthold ND 58718	Site Cleanup Completed Site Cleanup Completed	9/17/1997	

cility	I Site Name	Lagatio	n Address	Location City	Owner Name	Owner A	ddrooo	Status	Status Date	Eve
		100 So 3rd Avenue	Carrington ND 58421		Carrington School District 10	100 S 3rd Avenue		Site Cleanup Completed		
525 193	Carrington School Bus Barn	1301 Page Drive	-	Carrington	Arrowwood Prairie Co-op	64 N 11th Avenue	Carrington ND 58421		7/17/1991	
	Cenex Convenience Store	•	Carrington ND 58421	Carrington	·		Carrington ND 58421	Site Cleanup Completed	5/2/1989	
350	Hiway Standard	7 North 4th Avenue	Carrington ND 58421	Carrington	D & J Enterprises	301 2nd Ave NW	Jamestown ND 58401	Site Investigation Continuing	3/6/2002	
997	Sooper Stop	620 Sheyene Street	Carrington ND 58421	Carrington	Arrowwood Prairie Co-op	64 N 11th Avenue	Carrington ND 58421	Site Cleanup Completed	6/21/1989	
600	Vining Oil Co	Hwy 281 North	Carrington ND 58421	Carrington	Vining Oil and Gas LLC	PO Box 510	Jamestown ND 58402	Monitoring	7/12/2006	
307	Central City Service	16 Central Avenue North	Carrington ND 58421	Carrington	James and Jeff Hewitt	16 N Centeral Avenue	Carrington ND 58421	Site Cleanup Completed	9/12/1991	15
)42	Farmers Union Oil Company	20 11th Avenue	Carrington ND 58421	Carrington	Arrowwood Prairie Co-op	64 N 11th Avenue	Carrington ND 58421	Site Cleanup Completed	12/12/1994	2
94	Gross TV	788 Main	Carrington ND 58421	Carrington	Walter Aipperspach	77 S 4th Avenue	Carrington ND 58421	Site Cleanup Completed	6/1/1989	3
243	Robertson Lumber	Highway 281 South	Carrington ND 58421	Carrington	Robertson Companies Inc	1901 32 ND Avenue S	Grand Forks ND 58201	Site Cleanup Completed	7/11/1991	49
701	City of Carrington	1013 1st Street North	Carrington ND 58421	Carrington	City of Carrington	1013 North 1st	Carrington ND 58421	Site Cleanup Completed	10/5/1989	
50	Miller Distributing	Main Street	Carson ND 58529	Carson	Miller Distributing	109 Main Street	Carson ND 58529	Site Cleanup Completed	8/1/1998	
	ů .									
50	Miller Distributing	Main Street	Carson ND 58529	Carson	Miller Distributing	109 Main Street	Carson ND 58529	Site Cleanup Completed	4/20/1999	
71	Farmers Union Oil Company	102 Langer Avenue	Casselton ND 58012	Casselton	Cenex Petro Serve	1321 Center Avenue	Moorhead MN 56561	Site Cleanup Completed	11/3/1998	
23	Schlagel Oil	Front Street	Casselton ND 58012	Casselton	Cenex Petro Serve	1321 Center Avenue	Moorhead MN 56561	Site Cleanup Completed	6/14/2005	
5	Farmers Union Oil Company	101 E Main	Cavalier ND 58220	Cavalier	Farmers Union Oil Company	PO Box 689	Cavalier ND 58220	Site Cleanup Completed	10/17/1991	2
23	Cavalier AFS 10 SWS/CC	HCR 3 Box 234	Cavalier ND 58220	Cavalier	Air Force Space Command	150 Vandenberg Street, Suite 1105	Colorado Springs CO 80914	Site Cleanup Completed	4/6/1993	
85	Stevenson Oil and Tire	107 Division Street	Cavalier ND 58220	Cavalier	Ben's Oil and Tire	107 Division Ave N	Cavalier ND 58220	Site Cleanup Completed	6/5/1996	
112	Cavalier Supply	601 Main St W	Cavalier ND 58220	Cavalier	Cavalier Supply	601 Main St W	Cavalier ND 58220	Site Investigation Completed	11/4/1997	
33	Oliver County Shop	PO Box 342	Center ND 58530	Center	Oliver County	PO Box 342	Center ND 58530	Site Cleanup Completed	7/13/1993	
79	Corner Express	Highway 25 and 48	Center ND 58530	Center	Corner Express of Center LLC	PO Box 56	Center ND 58530	Site Cleanup Completed	2/18/1997	
	Minnkota Power Cooperative	Box 127	Center ND 58530	Center	Minnkota Power Cooperative Inc	PO Box 13200	Grand Forks ND 58208	Site Cleanup Completed	12/18/1991	3
77	•				•					
77	Super K Service	504 Main Street	Cleveland ND 58424	Cleveland	Pat Jensen (Prairie Oasis)	504 Main Street	Cleveland ND 58424	Site Cleanup Completed	8/7/1997	
)4	Stutsman County	Main & 5th Avenue	Cleveland ND 58424	Cleveland	Stutsman County	511 SE 2nd Avenue	Jamestown ND 58401	Site Cleanup Completed	5/19/1999	
56	Leroys Repair	PO Box 145	Cogswell ND 58017	Cogswell	Leroy Gisi	RR 1 Box 2	Cogswell ND 58017	Site Cleanup Completed	6/21/1994	
2	Columbus Elementary School	PO Box 45	Columbus ND 58727	Columbus	Columbus School	PO Box 45	Columbus ND 58727	Site Cleanup Completed	9/28/2006	
03	Oas Implement Company	Box 85	Columbus ND 58727	Columbus	Oas Implement Company	Box 85	Columbus ND 58727	Site Cleanup Completed	7/21/1994	
7	Burke Divide Electric Coop Inc	Hwy 5	Columbus ND 58727	Columbus	Burke Divide Electric Coop Inc	PO Box 6	Columbus ND 58727	Site Cleanup Completed	11/24/2005	
Э	Farmers Oil Company	Coop 11 Hwy and Hwy 200	Cooperstown ND 58425	Cooperstown	Farmers Oil Company	PO Box 68	Cooperstown ND 58425	Site Cleanup Completed	9/1/1999	
96	Cooperstown Site	Highway 45 and Lenham	Cooperstown ND 58425	Cooperstown	Cooperstown Site	Highway 45 and Lenham	Cooperstown ND 58425	Site Investigation Continuing	3/6/2002	
51	Griggs County	East Burrel Avenue	Cooperstown ND 58425	Cooperstown	Griggs County	PO Box 511	Cooperstown ND 58425	Site Cleanup Completed	10/29/1994	
86	Divide County High School	605 SE 4th	Crosby ND 58730	Crosby	Divide County School District 1	206 NE 1st Street	Crosby ND 58730	Site Cleanup Completed	11/14/1990	
			•	•	•		•			
52	Crosby Self Serve	Main Street	Crosby ND 58730	Crosby	SRJ Investments Inc	PO Box 242	Crosby ND 58730	Site Cleanup Completed	3/3/1998	
7	Bobs Service Center	110 SE 5th Street	Crosby ND 58730	Crosby	Robert D Hellen	Box 638	Crosby ND 58730	Site Cleanup Completed	7/27/1994	
90	Crosby Municipal Airport	Crosby	Crosby ND 58730	Crosby	Crosby Airport Authority	Crosby	Crosby ND 58730	Site Cleanup Completed	10/21/1992	: :
96	Berts Woodworks	108 1st Avenue nw	Crosby ND 58730	Crosby	Burt Anderson	PO Box 604	Crosby ND 58730	Site Cleanup Completed	9/7/1994	
95	Cenex Soil Service Center	303 2nd Street SW	Crosby ND 58730	Crosby	Cenex Soil Service Center	303 SW 2nd Street	Crosby ND 58730	Site Cleanup Completed	6/30/1992	
30	Farmers Union Oil Company	502 South Main	Crosby ND 58730	Crosby	New Century Ag	100 Main St.	Fortuna ND 58844	Site Cleanup Completed	9/5/1997	
86	Mels Hardware and Repair	Main Street	Deering ND 58731	Deering	Mels Hardware and Repair	Main Street	Deering ND 58731	Site Cleanup Completed	7/24/1990	
		Maiii Street			·					
00	US Bureau of Reclamation		Devils Lake ND 58301	Devils Lake	U S Bureau of Reclamation	PO Box 1017	Bismarck ND 58502	Site Cleanup Completed	8/22/1991	
3	United Parcel Service	Highway 2 West	Devils Lake ND 58301	Devils Lake	United Parcel Service	2535 Gomez Avenue	Omaha NE 68107	Site Cleanup Completed	7/28/1997	
05	North Star Distributors Inc	1323 2nd Avenue North	Devils Lake ND 58301	Devils Lake	North Star Distributors Inc	1323 N 2nd Avenue	Devils Lake ND 58301	Site Cleanup Completed	11/10/1990	
78	City of Devils Lake	South 3rd Avenue	Devils Lake ND 58301	Devils Lake	City of Devils Lake	PO Box 1048	Devils Lake ND 58301	Site Cleanup Completed	6/12/1990	
24	Harolds Automotive	3rd Avenue	Devils Lake ND 58301	Devils Lake	City of Devils Lake	PO Box 1048	Devils Lake ND 58301	Site Cleanup Completed	7/16/1992	
18	Genes Alignment Service	5th Street & 2nd Avenue	Devils Lake ND 58301	Devils Lake	Eugene Lang	5th Street and 2nd Avenue	Devils Lake ND 58301	Site Cleanup Completed	6/28/1992	
			Devile Lette ND 5000 t			DO Day 5511				
45	North Dakota Army National guard		Devils Lake ND 58301	Devils Lake	North Dakota Army National Guard	PO Box 5511	Bismarck ND 58506	Site Cleanup Completed	5/2/1991	
45	North Dakota Army National Guard		Devils Lake ND 58301	Devils Lake	North Dakota Army National Guard	PO Box 5511	Bismarck ND 58506	Site Cleanup Completed	5/3/1991	
59	Cedar Inn Truck Stop	Highway 2 West	Devils Lake ND 58301	Devils Lake	Cedar Inn Truck Stop	West Hwy 2	Devils Lake ND 58301	Site Cleanup Completed	9/12/1990	
		3225 Thayer Avenue East	Devils Lake ND 58301		Coca Cola Bottling Company	South Hwy 20		Site Cleanup Completed		
92	Coca Cola Bottling Company			Devils Lake		-	Devils Lake ND 58301		10/26/1989	
2	Berts Deep Rock Dakota Fuel Company	106 5th Street Hwy 2 East	Devils Lake ND 58301 Devils Lake ND 58301	Devils Lake Devils Lake	Berts Deep Rock Marvin Rud	106 5th Street NE 1319 3rd Street	Devils Lake ND 58301 Devils Lake ND 58301	Site Cleanup Completed Site Cleanup Completed	11/28/1989 6/18/1999	
35	Bjornsons Amoco	Hwy 2 East	Devils Lake ND 58301	Devils Lake	Petroleum Development L.L.C.	PO Box 250	Cavalier ND 58220	Site Investigation Continuing	6/9/1999	
i	Villard General	633 West Villard Street	Dickinson ND 58601	Dickinson	Farmers Union Oil Company	219 N 20th St	Bismarck ND 58502	Site Cleanup Completed	10/27/1992	
3	Jerome Distributing Inc	455 East 23rd Avenue	Dickinson ND 58601	Dickinson	Jerome Distributing Inc	455 East 23rd Avenue	Dickinson ND 58601	Site Cleanup Completed	4/10/1991	
3	T M I Systems Design Corp	421 East Broadway	Dickinson ND 58601	Dickinson	T M I Systems Design Corp	050 W 3rd Avenue	Dickinson ND 58601	Site Cleanup Completed	4/5/1991	
3	Rosies Food And Gas	204 South Main Street	Dickinson ND 58601	Dickinson	West Dakota Oil	525 Main	New England ND 58647	Site Cleanup Completed	11/8/1994	
	City Of Dickinson	615West Broadway	Dickinson ND 58601	Dickinson	City of Dickinson	615 West Broadway	Dickinson ND 58601	Site Cleanup Completed	4/18/1996	
73	Dinsdales Sinclair	206 West Villard	Dickinson ND 58601	Dickinson	John Dinsdale	PO Box 849	Dickinson ND 58601	Site Investigation Continuing	4/9/1999	
								Site Cleanup Completed		
3	Olheiser Rentals Inc	4249 Villard	Dickinson ND 58601	Dickinson	Olheiser Rentals Inc	4249 Villard	Dickinson ND 58601		7/28/1993	
65	M and H Gas	342 West Villard	Dickinson ND 58601	Dickinson	Miller and Holmes Inc.	2311 Oneil Road	Hudson WI 54016	Site Investigation Continuing	7/23/1998	
	B J Services	545 28th Avenue East	Dickinson ND 58601	Dickinson	B J Services	Highway 10 East	Dickinson ND 58601	Site Cleanup Completed	4/15/1994	
12										
92 7	Charbonneau Buick Pontiac Inc	48 4th Avenue West	Dickinson ND 58601	Dickinson	Charbonneau Buick Pontiac Inc	48 W 4th Avenue	Dickinson ND 58601	Site Cleanup Completed	6/23/1995	

				Location					Status	Even
rcility	I Site Name Dickinson Public Schools	Location . West Broadway	Address Dickinson ND 58602	City Dickinson	Owner Name Dickinson Public Schools	Owner 444 W 4th Street	r Address Dickinson ND 58602	Status Site Cleanup Completed	Date 6/5/1991	<b>ID</b> 367
//5	DICKINSON Public Schools	West bloadway	DICKINSON ND 30002	DICKINSON	DICKINSON FUBIIC SCHOOLS	444 W 4til Street	DICKINSON ND 56602	Site Clearup Completed	6/5/1991	307
766	Parkway Ford Sales Inc	2585 I-94 Business Loop East	Dickinson ND 58602	Dickinson	Peterson Construction Company Inc	2585 E I-94 Business Loop	Grand Forks ND 58201	Site Cleanup Completed	2/8/1994	378
1824	Vision Energy	1623 Dyke Avenue	Dickinson ND 58601	Dickinson	Ferrellgas	PO Box 1117	Minot ND 58702	Site Cleanup Completed	5/16/1991	381
795	Mini Mart 677	1067 3rd Avenue West	Dickinson ND 58601	Dickinson	Loaf 'n Jug\Mini Mart Inc	442 Keeler Parkway	Pueblo CO 81001	Site Cleanup Completed	6/8/1989	399
74	Sax Motor Co	312 West Villard	Dickinson ND 58601	Dickinson	Sax Motor Company	312 West Villard	Dickinson ND 58601	Site Cleanup Completed	5/7/1991	403
269	Dales Interstate Inc	252 West 12th St.	Dickinson ND 58601	Dickinson	Farmers Union Oil Company	219 N 20th St	Bismarck ND 58502	Site Cleanup Completed	4/30/1990	419
2414	Mikes Excavating	25th Avenue East	Dickinson ND 58602	Dickinson	Mike R Kuchenski	PO Box 1422	Dickinson ND 58602	Site Cleanup Completed	5/6/1994	439
520	Pump Systems Inc	530 East 25th Avenue	Dickinson ND 58601	Dickinson	Pump Systems Inc	530 East 25th Avenue	Dickinson ND 58601	Site Cleanup Completed	9/13/1994	
1537	Clays Standard	240 West Villard	Dickinson ND 58601	Dickinson	Dykemas Inc	240 West Villard	Dickinson ND 58601	Site Cleanup Completed	7/21/1998	
1341	Amoco SS 8756	I-94 and US 22	Dickinson ND 58601	Dickinson	King Realty Inc.	PO Box 567	Dickinson ND 58601	Site Cleanup Completed	4/7/1994	
1950	Northern Diesel	I-95 East Interchange	Dickinson ND 58601	Dickinson	T & T Leasing	PO Box 1695	Dickinson ND 58601	Site Cleanup Completed	11/21/1997	
1765	Simonson station store	317 East Villard	Dickinson ND 58601	Dickinson	Simonsons Station Stores Inc	PO Box 13197	Grand Forks ND 58208	Site Cleanup Completed	3/16/1998	
2289	Jeffs Towing and Sinclair	1009 W Villard Street	Dickinson ND 58601	Dickinson	Jeffrey Meduna	1009 W Villard	Dickinson ND 58601	Site Cleanup Completed	8/26/1998	
1953	Dons Conoco And Auto Repair	1241 W Villard	Dickinson ND 58601	Dickinson	Mark Henry	1428 W Villard St	Dickinson ND 58601	Site Investigation Continuing	11/27/2000	
797	T Rex Conoco	1107 West 3rd Avenue 285 14th Street West	Dickinson ND 58601 Dickinson ND 58602	Dickinson	Miles Heth Simonsons Station Stores Inc	1107 West 3rd Ave	Dickinson ND 58601	Site Cleanup Completed	3/28/1998	
1832	I-94 Discount	326 15th Street West	Dickinson ND 58601	Dickinson		PO Box 13197 219 N 20th St	Grand Forks ND 58208	Site Cleanup Completed	12/2/1998	
2000	General Store			Dickinson	Farmers Union Oil Company		Bismarck ND 58502	Site Cleanup Completed	6/25/2001	684
2315	South Main Amoco	109 South Main 1090 1st Street SW	Dickinson ND 58602 Mandan ND 58554	Dickinson	Gas Tank Inc	PO Box D 2720 NW 34th Street	Dickinson ND 58602	Site Cleanup Completed	10/29/1998	
767	Twin City Roofing Inc	50 3rd Avenue West	Dickinson ND 58601	Mandan	Twin City Roofing Inc T M I Systems Design Corp	050 W 3rd Avenue	Mandan ND 58554	Removal Continuing Site Cleanup Completed	3/22/2007	749 752
932	T M I Systems Design Corp	I-94 and Exit 14	Dickinson ND 58601	Dickinson Dickinson	Fisher Industries	PO Box 1034	Dickinson ND 58601	Site Cleanup Completed Site Cleanup Completed	4/5/1991	752
2479 667	Tiger Discount Truck Stop Tooz Construction Company	Hwy 22 North	Dickinson ND 58602	Dickinson	T and T Leasing	PO Box 1034 PO Box 1695	Dickinson ND 58601 Dickinson ND 58601	Site Cleanup Completed	10/22/1997 7/1/1999	
2312	G.A.Sadowsky Bulk plant	387 East Broadway	Dickinson ND 58602	Dickinson	Gas Tank Inc	PO Box 1695	Dickinson ND 58601	Site Cleanup Completed	10/20/1999	
2312	G.A.Sadowsky Bulk plant	367 East Bloadway	DICKINSON ND 30002	DICKITISOTI	Gds Idlik IIIC	FO BOX D	DICKINSON ND 56602	Site Cleariup Completed	10/20/1999	014
10684	August Hondl / Armbrust Property	596 S Main	Dickinson ND 58601	Dickinson	August Hondl / Donald Armbrust	3753 Park Drive	Rapid City SD 57702	Site Cleanup Completed	12/21/2007	921
10652	NAPA Quality Parts	501 Villard Street East	Dickinson ND 58601	Dickinson	Bonnie Klein	882 13th St East	Dickinson ND 58601	Site Cleanup Completed	6/15/2007	
2201	Greg's Service	Box 96	Dodge ND 58625	Dodge	Greg Senger	Box 96	Dodge ND 58625	Site Cleanup Completed	7/9/1992	
344	Dodge Sales and Service	PO Box 18	Dodge ND 58625	Dodge	Douglas K Andrus	575 Giederman Road	Piqua OH 45356	Site Cleanup Completed	7/9/1992	
49	Farmers Union Oil Company	Hwy 52	Drake ND 58736	Drake	Farmers Union Oil Company	10 1st Ave East	Velva ND 58790	Site Cleanup Completed	8/26/1996	
3516	Rons Amoco	Highway 52	Drake ND 58736	Drake	McHenry County	Box 147	Towner ND 58788	Site Cleanup Completed	9/28/1993	
		3 -9 -			, , , , , ,				0.20, .000	
1140	Farmers Union Oil Company	122 North Main Street	Drayton ND 58225	Drayton	Agri-Valley	2002 North Washington St	Grand Forks ND 58203	Site Cleanup Completed	9/13/1994	347
2024	Grand Forks Air force base	LCL A O	Dresden ND 58226	Dresden	Grand Forks Air Force Base	319 CES/CEVC	Grand Forks ND 58205	Site Cleanup Completed	10/27/1994	687
3531	Hall Garage	40701 Hy. 10	Driscoll ND 58532	Driscoll	Harold C Hall	PO Box 124	Driscoll ND 58532	Site Cleanup Completed	10/26/1998	587
9997	Dunn Center Site	Highway 200	Dunn Center ND 58626	Dunn Center	Dunn Center Site	Highway 200	Dunn Center ND 58626	Site Investigation Continuing	6/29/2000	257
3582	Al and Sons Garage	Main Street	Dunn Center ND 58626	Dunn Center	Al Garness	Box 146	Dunn Center ND 58626	Site Cleanup Completed	7/24/1992	262
10585	Dunseith Day School BIA Turtle MT	Bldg 301	Belcourt ND 58316	Belcourt	BIA Turtle Mountain Agency	PO Box 60 Admin Bldg	Belcourt ND 58316	Monitoring	5/5/2003	
1441	Anderson Brothers Inc	311 2nd Street	Edgeley ND 58433	Edgeley	Anderson Brothers Inc	PO Box 277	Edgeley ND 58433	Site Cleanup Completed	10/10/1990	135
1489	South Side Service	Main Street	Edgeley ND 58433	Edgeley	Jeral and Irene Baumaan	PO Box 283	Edgeley ND 58433	Site Cleanup Completed	5/30/1992	
515	Farmers Union Oil Company	402 2nd Street	Edgeley ND 58433	Edgeley	Farmers Union Oil Company	109 Industrial Park	Edgeley ND 58433	Site Cleanup Completed	6/25/1991	
2216	Arnies Service and Parts	503 Main	Edgeley ND 58433	Edgeley	K&S Service & Parts	PO Box 426	Edgeley ND 58433	Site Cleanup Completed	6/16/1993	
1774	Ham's Service	203 1st Avenue South	Edgeley ND 58433	Edgeley	Edgar J. Hamm	312 3rd Avenue	Edgeley ND 58433	Site Cleanup Completed	6/20/2001	847
4781	E & M Inc	Hwy 32 South	Edinburg ND 58227	Edinburg	E and M Inc	Hwy 32 S	Edinburg ND 58227	Site Cleanup Completed	7/1/1999	
1014	Farmers Union Oil Company	Highway 32	Edinburg ND 58227	Edinburg	Farmers Union Oil Company	Highway 32	Edinburg ND 58227	Site Cleanup Completed	8/26/1997	816
1004	U S West Communications	C1 Control Avenue Confineton	Edmara ND E0000	Edward.	Qwest	201 West CEth Ct Deem 100	Diablinia MNI EE 400	Cita Classica Completed	7/00/1000	115
1894 10610	David and Linda Knutson	61 Central Avenue Carrington Main Street	Edmore ND 58330 Egeland ND 58331	Edmore Egeland	David and Linda Knutson	301 West 65th St Room 100 Main Street	Richfield MN 55423	Site Cleanup Completed Site Investigation Completed	7/20/1993 8/1/2001	
6149	Reger Grocery Store	Route 3 Box 76	Jamestown ND 58401	Jamestown	Hilda Reger	Route 3 Box 76	Egeland ND 58331 Jamestown ND 58401	Site Cleanup Completed		
510	Wades Standard	102 Main	Elgin ND 58533	Elgin	Wade Dachtler	102 Main	Elgin ND 58533	Site Cleanup Completed	5/12/1993 10/4/1994	
130	49 Stop	Highway 49	Elgin ND 58533		Deanna Tomac	Box 82	-	Site Cleanup Completed	10/4/1994	
130	49 Stop Ellendale Standard	62 1st Avenue North	Ellendale ND 58436	Elgin Ellendale	Willis Blumhardt	61 1st Ave North	Elgin ND 58533 Ellendale ND 58436	Site Cleanup Completed	9/8/1999	
3436	Cenex convenience store	113 1st Avenue N E	Ellendale ND 58436	Ellendale	Farmers Union Oil Company	113 North 1st Street	Ellendale ND 58436	Site Cleanup Completed	7/12/2000	
1582	Haase Oil	203 1st Ave South	Ellendale ND 58436	Ellendale	Robert Haase	RR 1 Box 58	Ellendale ND 58436	Site Cleanup Completed	6/15/2001	
1180	Baseview Petroleum Inc	PO Box 265	Emerado ND 58228	Emerado	Baseview Petroleum Inc	PO Box 477	Northwood ND 58267	Site Cleanup Completed	5/15/1998	
1026	Enderlin Public School	:)	Enderlin ND 58027	Enderlin	Enderlin Public School	Main	Enderlin ND 58027	Site Cleanup Completed	6/24/1992	
1868	Sterns Service	225 3rd Avenue	Enderlin ND 58027	Enderlin	Lyle or Tim Stern	225 3rd Avenue	Enderlin ND 58027	Site Cleanup Completed	6/3/1998	
1867	Riverview Auto	Hwy 46	Enderlin ND 58027	Enderlin	Larry Alber	Bryant Street	Marion ND 58466	Site Cleanup Completed	5/4/1994	
1668	Shop-n-Fuel	315 Center Street	Enderlin ND 58027	Enderlin	Karen Redmond	315 Center Street	Enderlin ND 58027	Site Cleanup Completed	9/17/1997	
1298	Dons Amoco	211 Railway	Enderlin ND 58027	Enderlin	Donald Eskelson	202 Center Street	Enderlin ND 58027	Site Cleanup Completed	6/13/2001	
3486	Farmers Union Oil Company	Main	Epping ND 58843	Epping	Horizon Resoruces	209 Washington Ave	Williston ND 58801	Site Cleanup Completed	12/30/1992	
1892	Western Gas Processors, Ltd	Box 54	Fairfield ND 58627	Fairfield	Western Gas Resources	12200 N Pecos Street	Denver CO 80234	Site Cleanup Completed	7/11/1990	
603	Farmers Union Oil Company	Main Street	Fairmount ND 58030	Fairmount	Farmers Union Oil Company	PO Box 153	Fairmount ND 58030	Site Cleanup Completed	7/11/1990	
1222	Food n Fuel 1501	707 North 10th Street	Fargo ND 58103	Fargo	Molony Enterprises Inc	805 S 10th Street	Fargo ND 58103	Site Cleanup Completed	11/3/1990	
	Red Owl Stores Whsl	3030 West Main	Fargo ND 58103	Fargo	Super Valu Stores Inc.	11840 Valley View Road	Eden Prairie MN 55344	Site Cleanup Completed	7/20/1990	
1448			•			4567 American Blvd W		Site Cleanup Completed		
	Holiday Station Store 40									
1448 1030 1362	Holiday Station Store 40 Dans Oil South	1402 Main Avenue 2110 South University Drive	Fargo ND 58102 Fargo ND 58103	Fargo Fargo	Cass Oil Company Cenex Petro Serve	1321 Center Avenue	Bloomington MN 55437 Moorhead MN 56561	Site Cleanup Completed	1/12/1999 6/25/1993	

cility	I Site Name	Location	Address	Location City	Owner Name	Owner A	ddress	Status	Status Date	Eve
98	K Mart 4057	2301 University Drive South	Fargo ND 58103	Fargo	K-Mart Corporation	3100 W Big Beaver Avenue	Troy MI 48084	Site Cleanup Completed	11/10/1989	4
		,	-	-						
89	Doyles Yellow Checker Cab Inc	2704 5th Avenue South	Fargo ND 58103	Fargo	Doyles Yellow Checker Cab Inc	2704 S 5th Avenue	Fargo ND 58103	Site Cleanup Completed	5/18/1993	
33	J C Penny	West Acres Shopping Center	Fargo ND 58106	Fargo	West Acres Development	PO Box 9978	Fargo ND 58106	Site Cleanup Completed	5/20/1993	
7	Gateway Chevrolet	501 South 38th Street	Fargo ND 58108	Fargo	Gateway Chevrolet	501 S 38th Street	Fargo ND 58108	Site Cleanup Completed	8/18/1990	
8	Nichelson Oil Inc	1902 North 7th Avenue	Fargo ND 58102	Fargo	Nichelson Oil Inc	1902 North 7th Avenue	Fargo ND 58109	Site Cleanup Completed	9/29/1993	- 6
6	Consolidated Freightways	5515 University Drive	Fargo ND 58102	Fargo	Consolidated Freightways	PO Box 871510	Vancouver WA 98686	Site Cleanup Completed	9/15/1999	7
0	Dons Car Wash	I-29 & 13th Ave South	Fargo ND 58102	Fargo	Dons Car Wash Inc	PO Box 1997	Fargo ND 58107	Site Cleanup Completed	3/24/2000	
28	F M Auto Repair	30 North University Drive	Fargo ND 58102	Fargo	Border Cities Service	30 North University Drive	Fargo ND 58102	Site Cleanup Completed	6/18/1999	
2	Cablecom of Fargo	1024 Page Drive	Fargo ND 58108	Fargo	Cablecom of Fargo	1024 Page Drive	Fargo ND 58108	Site Cleanup Completed	5/7/1999	1
	Sahrs Sudden Service	601 N 4th Street	Fargo ND 58102	Fargo	Ronald A Sahr	8496 S 110 Street	Sabin MN 56580	Site Cleanup Completed	1/3/1996	
3	United Parcel Service	Highway 2 West	Fargo ND 58102	Fargo	United Parcel Service	2535 Gomez Avenue	Omaha NE 68107	Site Cleanup Completed	10/13/1992	
3	University Discount	1445 South University	Fargo ND 58103	Fargo	Orton Oil Company	PO Box 820	Walker MN 56484	Site Cleanup Completed	7/1/1989	
ļ	Fargo Glass and Paint Company	1801 7th Avenue North	Fargo ND 58102	Fargo	Fargo Glass and Paint Company	1801 N 7th Avenue	Fargo ND 58102	Site Cleanup Completed	8/30/1991	
)5	Reiles Transfer	1707 7th Avenue North Bowers	Fargo ND 58102	Fargo	Benello Family	1111 South 3rd Avenue	Minneapolis MN 55404	Site Cleanup Completed	10/13/1989	
)3	Menards	3750 32nd Avenue South	Fargo ND 58103	Fargo	Menards Inc	4777 Menard Drive	Eau Claire WI 54703	Site Cleanup Completed	11/3/1993	
io.	Wellalus	3730 3210 Avenue 30001	1 algo ND 30103	raigu	BP Amoco Maintenance Department Twin Cities	4777 Wellaid Dilve	Eau Cialle WI 54703	Site Clearup Completed	11/3/1993	
2	Amoco SS 2113	1302 12th Avenue North	Fargo ND 58102	Force	Termin	2299 W County Road C	Pagavilla MN EE112	Site Cleanup Completed	2/9/1006	
33 36				Fargo		720 N 4th Street	Roseville MN 55113		2/8/1996	
	Dons Broadway Service	829 Broadway	Fargo ND 58102	Fargo	Merit Care Health Systems		Fargo ND 58102	Site Cleanup Completed	12/9/1994	
-1	Stop N Go 427	1401 South University	Fargo ND 58103	Fargo	S N Go Stores Inc	2701 South University	Fargo ND 58103	Site Cleanup Completed	11/9/1994	
1	Amoco SS 7334	2109 S University	Fargo ND 58103	Fargo	Tesoro Refining & Marketing Company	3450 South 344th Way Suite 201	Auburn WA 98001	Site Cleanup Completed	9/6/1995	
3	Northwest Airlines Inc.	;)	Fargo ND 58108	Fargo	Northwest Airlines Inc.	Mpls St Paul Intl Airport	Saint Paul MN 55111	Site Cleanup Completed	4/19/1999	
9	Amoco S S 8666	1301 University Avenue	Fargo ND 58103	Fargo	Tesoro Refining & Marketing Company	3450 South 344th Way Suite 201	Auburn WA 98001	Site Cleanup Completed	12/21/1995	
3	Bjornson Oil	734 University Drive	Fargo ND 58102	Fargo	Bjornson Oil Company Inc	PO Box 250	Cavalier ND 58220	Site Cleanup Completed	10/20/1988	
2	Teds Northport Conoco	2740 North Broadway	Fargo ND 58102	Fargo	Teds Northport Tesoro	Northport Shopping Center	Fargo ND 58102	Site Cleanup Completed	7/7/1993	
		2202 5th Avenue North	•		•	2202 N 5th Avenue		Site Cleanup Completed		
	Berg Grain and Produce		Fargo ND 58102	Fargo	Arnold Berg Jr		Fargo ND 58102		4/18/1991	
	Petro Express	3902 West Main	Fargo ND 58102	Fargo	Cenex Petro Serve	1321 Center Avenue	Moorhead MN 56561	Site Cleanup Completed	3/26/1992	
	Main Avenue Center	1443 Main Avenue	Fargo ND 58102	Fargo	UHaul Company of Fargo	1436 Main Avenue 1801 15th Avenue North, Departmer	Fargo ND 58103	Site Cleanup Completed	6/22/1990	
	North Dakota State University	Service Drive	Fargo ND 58105	Fargo	North Dakota State University Facility Mgt Garage	3300	Fargo ND 58108	Site Cleanup Completed	12/21/1993	
5	Mini Mart 686	1304 South 34th Street	Fargo ND 58103	Fargo	Loaf 'n Jug\Mini Mart Inc	442 Keeler Parkway	Pueblo CO 81001	Site Cleanup Completed	7/13/1994	
ŝ	Gjervold Motor Co	1303 1st Avenue North	Fargo ND 58108	Fargo	Gjervold Family Trust	PO Box 3144	Fargo ND 58108	Site Cleanup Completed	2/18/1997	
6	S/S Electronics	809 4th Avenue North	Fargo ND 58108	Fargo	L and T Investments	1130 S 26th Avenue	Moorhead MN 56560	Site Cleanup Completed	8/28/1991	
7	Thorstad Service	1123 1st Avenue North	Fargo ND 58102	Fargo	Gary Griffeth	324 North University	Fargo ND 58102	Site Cleanup Completed	6/17/1991	
	Pan O Gold Baking Company	501 North University Drive	Fargo ND 58102	Fargo	Pan O Gold Baking Company	PO Box 2563	Fargo ND 58108	Site Cleanup Completed	8/18/1994	
5	Dept of Veterans Affairs	2101 Elm Street North	Fargo ND 58102	Fargo	Department of Veterans Affairs	2101 Elm Street North	Fargo ND 58102	Site Cleanup Completed	11/1/1992	
3	Cass Clay Creamery Inc	701 West Main Street	Fargo ND 58102	Fargo	Cass Clay Creamery Inc	PO Box 2947	Fargo ND 58108	Site Cleanup Completed	1/20/1990	
	City of Fargo	402 North 23rd Street	Fargo ND 58102	Fargo	City of Fargo	402 N 23rd St	Fargo ND 58102	Site Cleanup Completed	7/23/1993	
	Dakota Fence Company	1110 25th Avenue North	Fargo ND 58107	Fargo	Dakota Fence Company	1110 N 25th Avenue	Fargo ND 58107	Site Cleanup Completed	7/30/1992	
	Laffens Food and Gas Center	2501 North 7th Avenue	Fargo ND 58102	Fargo	Laffens Food and Gas Center	2501 N 7th Avenue	Fargo ND 58102	Site Cleanup Completed	6/7/1994	
	North Dakota Air National Guard	119th FG/EMO	Fargo ND 58102	Fargo	North Dakota Army National Guard	PO Box 5511	Bismarck ND 58506	Site Cleanup Completed	1/19/1994	
1	Nash Finch Company	3101 North 12th Avenue	Fargo ND 58102	Fargo	Nash Finch Company	7600 S France Avenue	Minneapolis MN 55440	Site Cleanup Completed	1/10/1990	
3		330 Main Avenue	-	-	Wesley W Bettenhausen	330 Main Avenue	·			
	Gateway Service Center		Fargo ND 58103	Fargo			Fargo ND 58103	Site Cleanup Completed	5/7/1991	
5	Dons Service Center West	3810 Main Avenue	Fargo ND 58103	Fargo	Simonsons Station Stores Inc	PO Box 13197	Grand Forks ND 58208	Site Cleanup Completed	3/15/2000	
1 7	Dons Service Center North	2501 North Broadway	Fargo ND 58102	Fargo	Keith Johnson	1534 North 1st Avenue	Fargo ND 58102	Site Cleanup Completed	5/2/1990	
	Don's Service Center	1701 South Universty	Fargo ND 58103	Fargo	Merit Care	720 4th Street North	Fargo ND 58103	Site Cleanup Completed	4/12/1992	
	Stop n Go 422	3220 North 12th Avenue	Fargo ND 58103	Fargo	S N Go Stores Inc	2701 South University	Fargo ND 58103	Site Cleanup Completed	5/31/1990	
	Cardinal Muench Seminary	100 NE 35th Avenue	Fargo ND 58102	Fargo	Cardinal Muench Seminary	100 NE 35th Avenue	Fargo ND 58102	Site Cleanup Completed	7/7/1990	
7	Fargo Iron and Metal Co. Inc	3240 Main Avenue	Fargo ND 58103	Fargo	Gerdau Ameristeel US, Inc	4221 West Bay Scout Boulevard Av	e Tampa FL 33631	Site Cleanup Completed	11/21/1991	
	Executive Aviation	Hector Field	Fargo ND 58105	Fargo	Executive Aviation Inc	PO Box 1015	Fargo ND 58107	Site Cleanup Completed	1/11/1995	
	Food Services of America	107 West Main Street	Fargo ND 58107	Fargo	Food Services of America	PO Box 3547	Seattle WA 98124	Site Cleanup Completed	9/11/1990	Т
	Dans Oil South	2110 South University Drive	Fargo ND 58103	Fargo	Dans Oil and Service Inc	413 West Main	West Fargo ND 58078	Site Cleanup Completed	1/27/1997	
	Seven Eleven Store 571	1318 South 25th Avenue	Fargo ND 58102	Fargo	Kum & Go LC	6400 Westown Parkway	West Des Moines IA 50266	Site Cleanup Completed	10/6/1994	
	McKee Enterprises	2715 12th Avenue North	Fargo ND 58102	Fargo	McKee Enterprises	2715 N 12th Avenue	Fargo ND 58102	Site Cleanup Completed	6/7/1990	
	Car Rental Shop	Hector Airport	Fargo ND 58107	Fargo	Maurie L Lamb	PO Box 1917	Fargo ND 58107	Site Cleanup Completed	11/27/1990	
)	Amoco SS 8698 Dave's I 29 Standard	3321 Main Avenue	Fargo ND 58103	Fargo	Tesoro Refining & Marketing Company	3450 South 344th Way Suite 201	Auburn WA 98001	Site Cleanup Completed	9/22/1992	
	Swanston Equipment Company	3404 West Main Avenue	Fargo ND 58103	Fargo	Swanston Equipment Company	3404 West Main Avenue	Fargo ND 58103	Site Cleanup Completed	11/30/1988	
9	Hall GMC Inc	4242 West Main Avenue	Fargo ND 58103	Fargo	United Rentals Inc.	2942 Evergreen Parkway	Evergreen CO 80439	Site Cleanup Completed	6/5/1992	
5	Bauer Built Tires	4001 4th Avenue Southwest	Fargo ND 58103	Fargo	Crossroads Investments	PO Box 923	Fargo ND 58107	Site Cleanup Completed	10/10/1994	
	Fargo Tank Company	4401 West Main Avenue	Fargo ND 58103	Fargo	Fargo Tank Company	PO Box 2044	Fargo ND 58103	Site Cleanup Completed	10/21/1993	

	O'lle Name	lN Ad	4	Location	O N	Q	ddoor	01-1	Status	Event
acility	I Site Name	Location Ad	aress	City	Owner Name	Owner A	aaress	Status	Date	ID
1420	Star Oil Company	1421 North 7th Avenue PO Box 3102	Fargo ND 58107	Fargo	Star Oil Company	1421 North 7th Avenue	Fargo ND 58107	Site Cleanup Completed	8/20/1993	561
2755	Fairway Foods Inc	3225 12th Avenue North	Fargo ND 58102	Fargo	Cass Oil Company	4567 American Blvd W	Bloomington MN 55437	Site Cleanup Completed	9/18/1996	565
10013	Raymond Cossette Trucking	1325 41st Street NW	Fargo ND 58102	Fargo	Raymond Cossette Trucking	1325 41st Street NW	Fargo ND 58102	Site Cleanup Completed	10/29/1996	566
89	U-Haul Company	1436 Main Avenue	Fargo ND 58103	Fargo	UHaul Company of Fargo	1436 Main Avenue	Fargo ND 58103	Site Cleanup Completed	5/13/1997	570
375	Super Valu	3501 North 12th Avenue	Fargo ND 58102	Fargo	Super Valu Stores Inc	3501 North 12th Avenue	Fargo ND 58102	Site Cleanup Completed	6/12/1997	571
933	Ryder Truck Rental	4020 Fourth Avenue South	Fargo ND 58103	Fargo	Ryder Truck Rental Inc	16155 Parkrow Drive	Houston TX 77084	Site Cleanup Completed	10/14/1997	572
2244	Northport Service	2501 North Broadway	Fargo ND 58102	Fargo	Keith Johnson	1534 North 1st Avenue	Fargo ND 58102	Site Cleanup Completed	7/13/1997	573
24	O'Day Equipment Company	1301 40th Street NW	Fargo ND 58108	Fargo	ODay Equipment Inc	1301 NW 40th Street	Fargo ND 58108	Site Cleanup Completed	11/1/1994	596
260	Western Fuel Company	1002 N 3rd Ave	Fargo ND 58102	Fargo	Western Fuel Company	1002 North 3rd Avenue	Fargo ND 58102	Site Cleanup Completed	4/30/1999	605
325	Sweeney Cleaners	1135 North 17th Street	Fargo ND 58102	Fargo	Darren Baumgartner	1135 N 17th St	Fargo ND 58102	Site Cleanup Completed	5/3/1996	619
500	City of Fargo Garbage Utility	2301 N 8th Street	Fargo ND 58102	Fargo	City of Fargo Garbage Utility	2301 N 8th Avenue	Fargo ND 58102	Site Cleanup Completed	12/19/1994	630
628	Traffic Safety Services	1543 1st Avenue South	Fargo ND 58103	Fargo	Traffic Safety Services	4202 NW 14th Avenue	Fargo ND 58103	Site Cleanup Completed	5/10/1994	638
810	Northern States Power Company	2302 Great Northern Drive	Fargo ND 58108	Fargo	NSP Minnesota dba Xcel Energy	414 Nicollet Mall	Minneapolis MN 55401	Site Cleanup Completed	7/7/1993	643
1057	Dans Oil North	2921 Broadway	Fargo ND 58102	Fargo	Cenex Petro Serve	1321 Center Avenue	Moorhead MN 56561	Site Cleanup Completed	5/25/1993	
1100	Mini Mart 619	1833 South University Drive	Fargo ND 58103	Fargo	Loaf 'n Jug\Mini Mart Inc	442 Keeler Parkway	Pueblo CO 81001	Site Cleanup Completed	7/23/1996	
1100	Will Walt 010	1000 Codaii Cimololly Elivo		raigo	Loan II oog IIIIII II III		1 46516 66 61661	one cleanap completed	1/20/1000	002
1325	Flying J Truck Plaza	3150 39th Street SW	Fargo ND 58103	Fargo	C F J Properties Attn Environmental Coordinator	333 West Center Street	North Salt Lake UT 84054	Site Cleanup Completed	8/14/1995	657
1460	M & H Gas	1601 Main Avenue	Fargo ND 58103	Fargo	Miller and Holmes Inc.	2311 Oneil Road	Hudson WI 54016	Site Cleanup Completed	9/25/1996	664
1541	Laffen Food and Gas Center	2501 North 7th Avenue	Fargo ND 58102	Fargo	Laffens Food and Gas Center	2501 N 7th Avenue	Fargo ND 58102	Site Cleanup Completed	5/25/1995	670
1547	Cenex on Main	3902 Main Avenue	Fargo ND 58103	Fargo	Cenex Petro Serve	1321 Center Avenue	Moorhead MN 56561	Site Cleanup Completed	9/5/1996	671
1859	Lewis Trucklines Inc	4001 NW 12th Avenue	Fargo ND 58106	Fargo	Lewis Trucklines Inc	4001 NW 12th Avenue	Fargo ND 58106	Site Cleanup Completed	5/15/1992	678
2357	Don's Service Center South	1701 South University Drive	Fargo ND 58103	Fargo	Merit Care	720 4th Street North	Fargo ND 58103	Site Investigation Continuing	3/7/1998	692
2398	Northwest Beverage Inc	1358 N 39th Street	Fargo ND 58106	Fargo	Northwest Beverage Inc	PO Box 9095	Fargo ND 58106	Site Cleanup Completed	8/23/1996	694
2510	E W Wylie Corporation	222 40th Street S W	Fargo ND 58103	Fargo	Corwin Holdings Inc	201 SW 40th Street	Fargo ND 58103	Site Cleanup Completed	11/10/1998	695
2667	Booth Delivery Service	202 15th Street North	Fargo ND 58106	Fargo	Booth Delivery Service Inc	202 N 15th Street	Fargo ND 58107	Site Cleanup Completed	11/21/1990	697
2934	Holiday Station store #125	554 6th Avenue	Fargo ND 58103	Fargo	Cass Oil Company	4567 American Blvd W	Bloomington MN 55437	Site Cleanup Completed	7/3/1999	726
1542	Master Construction	2777 Fiechtner Drive	Fargo ND 58103	Fargo	S&S Landscaping	2777 Fiechtner Drive	Fargo ND 58103	Site Cleanup Completed	12/18/1998	
10069	Butler Machinery	3402 36th Street SW	Fargo ND 58104	Fargo	Butler Machinery Company	3402 36th Street SW	Fargo ND 58104	Site Cleanup Completed	4/16/1999	
1036	Holiday Station Store # 219	3302 13th Avenue SW	Fargo ND 58103	Fargo	Cass Oil Company	4567 American Blvd W	Bloomington MN 55437	Site Cleanup Completed	10/7/1997	
1091	McLaughlin Equipment	320 27th Street South	Fargo ND 58103	Fargo	Mclaughlin Equipment Company Inc	320 South 27th Street	Fargo ND 58103	Site Cleanup Completed	11/18/1994	758
1279	Staiger Tractor Inc	3401 1st avenue North	Fargo ND 58108	Fargo	Case Corporation	3401 N 1st Avenue	Fargo ND 58102	Site Cleanup Completed	7/11/1991	
1487	=	3802 15th Ave. North	Fargo ND 58103	-	Pepsi Cola Bottling Company	3802 N 15th Avenue	-	Site Cleanup Completed	11/9/1990	
1467	Pepsi Cola Bottling Company	3802 ISHI AVE. NOTH	Faigo ND 36103	Fargo	repsi cola Botting Company	3002 N 13til Aveilue	Fargo ND 58102	Site Cleanup Completed	11/9/1990	700
1874	Meinecke Johnson Construction	5 North 14th Street	Fargo ND 58108	Fargo	Meinecke Johnson Company	5 N 14th Street	Fargo ND 58108	Site Cleanup Completed	11/2/1994	770
2304	American Freight truck terminal	2502 7th Avenue North	Fargo ND 58102	Fargo	American Freight Systems Inc	9393 West 110th Street	Shawnee Mission KS 66210	Site Cleanup Completed	7/26/1989	774
5357	Hector International Airport	Fargo Airport	Fargo ND 58108	Fargo	Municipal Airport Authority	PO Box 2845	Fargo ND 58108	Site Cleanup Completed	10/9/1991	786
5657	Concrete Sectional Culvert	1910 1st Avenue North	Fargo ND 58107	Fargo	North Dakota Concrete Products	Box 815	Bismarck ND 58502	Site Cleanup Completed	6/7/1996	788
10056	Hector Airport	Old Maintenance Building	Fargo ND 58108	Fargo	Municipal Airport Authority	PO Box 2845	Fargo ND 58108	Site Cleanup Completed	9/15/1998	
500		2301 8th Avenue North	Fargo ND 58102	_	City of Fargo Garbage Utility	2301 N 8th Avenue	-	Site Cleanup Completed	9/30/1998	
1362	Fargo Garbage Utility Dans Oil South		Fargo ND 58103	Fargo	Cenex Petro Serve	1321 Center Avenue	Fargo ND 58102		4/15/1999	
280		2108 South University Drive 500 South 36th Street	Fargo ND 58107	Fargo	LTP Enterprises Inc	PO Box 9035	Moorhead MN 56561	Site Investigation Continuing		
	LTP Enterprises Inc.			Fargo			Fargo ND 58107	Site Cleanup Completed	10/15/1999	
1221	Holiday Station Store #106	805 10th Street South	Fargo ND 58104	Fargo	Cass Oil Company	4567 American Blvd W	Bloomington MN 55437	Site Cleanup Completed	11/4/1999	
1451 10107	Dons car wash Laney's Inc.	1802 Main Avenue 55 South 27th Street	Fargo ND 58102 Fargo ND 58103	Fargo	Dons Car Wash Inc Scott Nelson ( Laney's Inc.)	PO Box 1997 55 South 27th Street	Fargo ND 58107 Fargo ND 58103	Site Cleanup Completed Site Cleanup Completed	5/16/2000 5/12/2000	
10107	Laney's Inc.	33 30dili 27tii Stieet	1 algo ND 30103	Fargo	Scott Nelson ( Laney's Inc.)	33 30dili 27tii Street	raigo ND 36103	Site Gleanup Completed	5/12/2000	031
1367	Gerdau Ameristeel US, Inc.	3240 Main Avenue	Fargo ND 58103	Fargo	Gerdau Ameristeel US, Inc	4221 West Bay Scout Boulevard Av	Tampa FL 33631	Site Cleanup Completed	9/29/2006	886
2244	Northport Service (aka Dons North)	2501 N Broadway	Fargo ND 58102	Fargo	Keith Johnson	1534 North 1st Avenue	Fargo ND 58102	Site Cleanup Completed	6/7/2002	900
1105	Mini Mart #686	1304 34th Street South	Fargo ND 58102	Fargo	Loaf 'n Jug\Mini Mart Inc	442 Keeler Parkway	Pueblo CO 81001	Site Cleanup Completed	5/18/2004	
1760	Simonson Station Store	2400 Main Avenue	Fargo ND 58103	Fargo	Simonsons Station Stores Inc	PO Box 13197	Grand Forks ND 58208	Site Cleanup Completed	12/4/2004	
2357	Don's Service Center South	1701 South University Drive	Fargo ND 58103	Fargo	Merit Care	720 4th Street North	Fargo ND 58103	Site Cleanup Completed	6/3/2005	
1325	Flying J Travel Plaza	3150 39th Street SW	Fargo ND 58103	Fargo	C F J Properties Attn Environmental Coordinator	333 West Center Street	North Salt Lake UT 84054	Site Cleanup Completed	8/11/2005	905
10634	Fargo South High School	1840 South 15th Avenue	Fargo ND 58102	Fargo	Fargo South High School	415 4th Street North	Fargo ND 58102	Site Cleanup Completed	6/8/2006	
10034	Targo South Flight School	1040 Coddii Tolli / Wellac	Targo ND 00102	raigo	r argo count riigh conton	410 4ai Gacci Notai	1 algo 14D 30102	LUST Cleanup Initiated:	0/0/2000	300
1330	Tesoro	3521 Main Avenue	Fargo ND 58102	Fargo	Tesoro Refining & Marketing Company	3450 South 344th Way Suite 201	Auburn WA 98001	Petroleum	4/18/2007	907
10649	Greyhound Bus Fueling Site	417 5th Street North	Fargo ND 58102	Fargo	Brad Nelson	417 5th Street North	Fargo ND 58102	Site Cleanup Completed	5/18/2002	912
10683	Collin's Construction	2705 5th Avenue South	Fargo ND 58102	Fargo	Collin's Construction	2705 5th Avenue South	Fargo ND 58102	Site Cleanup Completed	9/12/2003	920
1221	Tosoro # 62082	2109 S University Ave	Fargo ND 58103	Farac	Tesoro Refining & Marketing Company	3450 South 344th Way Suite 201	Auburn WA genna	LUST Cleanup Initiated: Petroleum	0/27/2000	000
1331	Tesoro # 62082	-		Fargo	Keith Johnson	1534 North 1st Avenue	Auburn WA 98001	Closure Letter	9/27/2008	
6039	Keiths Oil Company	1534 North 1st Avenue	Fargo ND 58108	Fargo			Fargo ND 58102		2/11/2010	
1041	Farmers Union Oil Company	605 Highway 15	Fessenden ND 58438	Fessenden	Farmers Union Oil Company	Box 158	Fessenden ND 58438	Site Cleanup Completed	5/15/1997	
6527	Maple Valley Public School Town and Country Coop	Main Street 100 Main Street	Fingal ND 58031 Finley ND 58230	Fingal Finley	Maple Valley Public School Town and Country Coop	PO Box 168 203 Lincoln Ave	Tower City ND 58071 Finley ND 58230	Site Investigation Continuing Site Cleanup Completed	6/30/1999 12/2/1999	
	and Godiniy Goop			1 11110 <i>y</i>			cy 14D 00200	2.13 Glowing Sompleton	12/2/1333	32
3424					Steele County Highway Department					

:!!! <b>4</b>	l Cita Nama	Lasakian /	Adduses	Location	Owner Name	0	A dduces	Chahua	Status	Event
acility		Location A		City	Owner Name		r Address	Status	Date	ID
6123	Finley AFS	Finley	Finley ND 58230	Finley	U S Army Corps of Engineers	215 N 17th Street	Omaha NE 68102	Site Cleanup Completed	1/13/1996	
3424	Town and Country Coop	100 Main Street	Finley ND 58230	Finley	Town and Country Coop	203 Lincoln Ave	Finley ND 58230	Site Cleanup Completed	5/20/1997	704
953	Stanla Causty Highway Danastmant	Cardon Street	Finley ND E0000	Cialan	Ctable County Highway Basedment	Day 001	Finley ND 50000	Cita Classica Camplated	9/29/1998	753
	Steele County Highway Department	Gordon Street Flaxton	Finley ND 58230 Flaxton ND 58737	Finley	Steele County Highway Department	Box 291 PO Box 726	Finley ND 58230	Site Cleanup Completed		
1037	Farmers Union Oil Company			Flaxton	Farmers Union Oil Company		Kenmare ND 58746	Site Cleanup Completed	3/1/1992	
2894	Forbes Public School	Clark Street	Forbes ND 58439	Forbes	Forbes Public School	Box 94	Forbes ND 58439	Site Cleanup Completed	9/22/1989	
4438	Forman Alt. Parts and Service	7th Street and Maple Avenue	Forman ND 58032	Forman	Orville J Silseth	RR 2 Box 134	Forman ND 58032	Site Cleanup Completed	7/31/1992	
1299	Jims Oil And Service	Main and Maple	Forman ND 58032	Forman	Jim D Busche	Box 61	Forman ND 58032	Site Cleanup Completed	5/28/1992	368
			5 . T ND 50005		B. F. T	Fort Totten Agency Facility				
537	Fort Totten Facility Mgt Road Shop	;)	Fort Totten ND 58335	Fort Totten	BIA Fort Totten Agency Facility Management	Management	Fort Totten ND 58335	Site Investigation Completed	10/1/1999	
6504	Otto Bakhaus Farm	R R Box 34	Fort Yates ND 58528	Fort Yates	Otto Backhaus	RR Box 36	Fort Yates ND 58528	Site Cleanup Completed	12/12/1998	
1139	Tim's Service	Main Street	Fort Yates ND 58538	Fort Yates	Tim N Hertel	Box 378	Fort Yates ND 58538	Site Cleanup Completed	6/8/1992	852
5346	Eva's Self Service	Main Street	Fort Yates ND 58538	Fort Yates	Clayton and Maria Hagel	PO Box 613	Fort Yates ND 58538	Petroleum	6/9/1999	853
6484	Prairie Knights Quick Mart	7932 Hwy 24	Fort Yates ND 58538	Fort Yates	Prairie Knights Cassino and Resort	7932 Highway 24	Fort Yates ND 58538	Site Cleanup Completed	5/25/1998	870
10586	Standing Rock Gaming Authority	3rd Ave and Yates Street	Fort Yates ND 58538	Fort Yates	Lloyd Martinson	PO Box 35	Cannon Ball ND 58528	Monitoring	12/6/2002	878
1558	Fortuna Air Force Base	;)	Fortuna ND 58844	Fortuna	General Services Administration	Office of Realestate Sales	Fort Worth TX 76102	Site Cleanup Completed	10/8/1994	58
1028	Lee's Service center	Box 126	Fortuna ND 58844	Fortuna	Ernest Bakke	HC2 Box 106	Alkabo ND 58845	Site Cleanup Completed	4/29/1991	649
1090	Amerada Hess Corporation	;)	Belfield ND 58622	Belfield	Amerada Hess Corporation	PO Box 1486	Williston ND 58802	Site Cleanup Completed	5/15/1992	340
2362	Billings County	County Shop #3	Belfield ND 58622	Belfield	Billings County District No 1	Box 168	Medora ND 58645	Site Cleanup Completed	6/2/1989	
847	Gackle Coop Oil Co	Hwy 46 & 56	Gackle ND 58442	Gackle	Gackle Coop Oil Company	PO Box 333	Gackle ND 58442	Site Cleanup Completed	1/17/1995	
1494	Willies Place	115 Main	Gackle ND 58442	Gackle	Dean Entzminger	Box 257	Gackle ND 58442	Site Cleanup Completed	6/29/1996	
3464	Galesburg Coop Elevator	Main Street	Galesburg ND 58035	Galesburg	Galesburg Coop Elevator	PO Box 115	Galesburg ND 58035	Site Cleanup Completed	8/31/1993	
598	• '	66 South Main	Garrison ND 58540	_	Ervin R Eslinger	66 South Main	•	Site Cleanup Completed		
	Eslinger Conoco			Garrison	<u> </u>		Garrison ND 58540		1/16/1997	
1232	Farmers Union Oil Company	2nd Street SW	Garrison ND 58540	Garrison	Farmers Union Oil Company	PO Box 429	Garrison ND 58540	Site Cleanup Completed	6/15/1993	
1480	Farmers Union Oil Company	103 S Main	Garrison ND 58540	Garrison	Farmers Union Oil Company	PO Box 429	Garrison ND 58540	Site Cleanup Completed	1/17/1997	
1480	Farmers Union Oil Company	103 South Main	Garrison ND 58540	Garrison	Farmers Union Oil Company	PO Box 429	Garrison ND 58540	Site Cleanup Completed	4/14/1999	
3678	Farmers Union Oil	209 SW 4th Ave	Garrison ND 58540	Garrison	Farmers Union Oil Company	PO Box 429	Garrison ND 58540	Site Investigation Initiated	11/1/2005	883
3842	Burlington Northern Railroad	Depot	Glen Ullin ND 58631	Glen Ullin	Burlington Northern and Santa Fe Railroad Company		Dilworth MN 56529	Site Cleanup Completed	11/2/1989	
623	Crossroads Express	101 Pine Avenue	Glen Ullin ND 58631	Glen Ullin	Lorraine Schirado	PO Box 40	Glen Ullin ND 58631	Site Cleanup Completed	6/5/1990	230
2593	Farmers Union Oil Company	210 W South Avenue	Glen Ullin ND 58631	Glen Ullin	Farmers Union Oil Company	6490 Highway 49	Glen Ullin ND 58631	Site Cleanup Completed	6/17/1993	265
2664	Braun Oil	201 South Avenue	Glen Ullin ND 58631	Glen Ullin	Braun Oil	201 South Avenue	Glen Ullin ND 58631	Site Investigation Continuing	3/6/2002	539
2593	Farmers Union Oil Company	210 South Avenue West	Glen Ullin ND 58631	Glen Ullin	Farmers Union Oil Company	6490 Highway 49	Glen Ullin ND 58631	Site Cleanup Completed	6/23/2010	710
2922	Farmers Union Oil Company	;)	Glenburn ND 58740	Glenburn	Farmers Union Oil Company	Drawer F	Minot ND 58701	Site Cleanup Completed	10/25/1993	450
3673	City of Golden Valley	Fire Hall	Golden Valley ND 58541	Golden Valley	City of Golden Valley	PO Box 98	Golden Valley ND 58541	Site Cleanup Completed	6/25/1993	
3611	Grace City Repair	Main Street	Grace City ND 58445	Grace City	Todd Lyman	PO Box 34	Grace City ND 58445	Site Cleanup Completed	5/8/1992	
3985	Jet Oil	1144 Hill	Grafton ND 58237	Grafton	2-29 Management Co. LLC	PO Box 13197	Grand Forks ND 58208	Site Cleanup Completed	7/22/1999	
3303	Jet Oil	114411111	Granton ND 30207	Granton	2 23 Management 00. E20	1 0 80% 10107	GIANG FORS ND 30200	one oleanap completed	1/22/1999	100
223	Kerr Mcgee	640 West 12th	Grafton ND 58237	Grafton	Kerr McGee Refining Corporation	PO Box 2561 MT 1903	Oklahoma City OK 73125	Site Cleanup Completed	8/26/1992	235
2480	Howard F Hill Bldg	Thompson Road East	Grafton ND 58237	Grafton	City of Grafton	East Thompson Road	Grafton ND 58237	Site Cleanup Completed	8/1/1991	
	-	71 E 5th	Grafton ND 58237		-	1901 32 ND Avenue S				
5187	Robertson Companies Inc.			Grafton	Robertson Companies Inc		Grand Forks ND 58201	Site Cleanup Completed	8/9/1991	356
2583	Hanson Kopperud Inc	Hwy 17 West	Grafton ND 58237	Grafton	Hanson Kopperud Inc	RR 1 Box 9	Grafton ND 58237	Site Cleanup Completed	6/23/1993	
2325	Grafton Airport	Hwy 17	Grafton ND 58237	Grafton	City of Grafton Airport Authority	5 East 4th Street	Grafton ND 58237	Site Cleanup Completed	5/8/1992	536
		11	Orand Fad. ND 5000		0./	DO D 100		014-01	E 10.5	
195	Swingen Construction Company	Hwy 2 West	Grand Forks ND 58201	Grand Forks	Swingen Construction Company	PO Box 126	Grand Forks ND 58201	Site Cleanup Completed	5/20/1992	
4272	Eide Motors	1300 South Washington	Grand Forks ND 58201	Grand Forks	Eide	1300 S Washington	Grand Forks ND 58201	Site Cleanup Completed	10/26/1992	
3875	Gateway Car Wash	301 Gateway Drive	Grand Forks ND 58201	Grand Forks	James Kvasager	97 Grassy Hills Lane	Grand Forks ND 58201	Site Cleanup Completed	7/25/1989	
1529	Dietrich Bus Service	1115 North 55th Street	Grand Forks ND 58206	Grand Forks	Dietrich Bus Service	PO Box 12577	Grand Forks ND 58206	Site Cleanup Completed	11/26/1992	68
609	Cummins Diesel Sales Inc.	4728 Gateway Drive	Grand Forks ND 58201	Grand Forks	S J R Realty	PO Box 64578	Saint Paul MN 55164	Site Cleanup Completed	8/19/1989	113
2513	University Of North Dakota	PO Box 8154	Grand Forks ND 58202	Grand Forks	University of North Dakota	PO Box 9031	Grand Forks ND 58202	Site Cleanup Completed	9/24/1991	163
159	Residual Materials Inc	222 Red Dot Place	Grand Forks ND 58201	Grand Forks	Mitchell Gibbs	222 Red Dot Place	Grand Forks ND 58201	Site Cleanup Completed	6/2/1994	
2003	Grand Forks International Airport	2787 Airport Drive	Grand Forks ND 58203	Grand Forks	Grand Forks Airport Authority	2787 Airport Drive	Grand Forks ND 58203	Site Cleanup Completed	11/16/1995	191
3557	Simonsons Station Store	1402 South Washington	Grand Forks ND 58208	Grand Forks	Simonsons Station Stores Inc	PO Box 13197	Grand Forks ND 58208	Site Cleanup Completed	6/2/1993	
000.	Cimonocino Station Store			Grand Forno			Grand Forto HB 00200	оно оношнор остирия	0,2,1000	102
2003	Grand Forks International Airport	2787 Airport Drive	Grand Forks ND 58203	Grand Forks	Grand Forks Airport Authority	2787 Airport Drive	Grand Forks ND 58203	Site Cleanup Completed	11/1/1991	197
	M And H Gas	423 N 5th Street	Grand Forks ND 58201		Miller and Holmes Inc.	2311 Oneil Road	Hudson WI 54016	Site Cleanup Completed	5/10/1995	
1402	W/Mai/ Cas	.20.1. 301 00000	3.410 T 0113 TVD 0020 T	Gianu i diks	miles and rollines inc.	2011 Shoil Hodd	11000011 111 04010	Cito Siculary Completed	3/10/1393	200
E00	Agri City Cooperative Songer	820 South Washington	Grand Forks ND 58201	Grand Forks	Agri-Valley	2002 North Washington St	Grand Forks ND E9999	Site Cleanup Completed	10/2/1001	202
508	Agri-City Cooperative Services	=					Grand Forks ND 58203		10/3/1991	
2589	Transport Inc	Hwy 2 West	Grand Forks ND 58201	Grand Forks	Transport Inc	2225 SE Main Avenue	Moorhead MN 56560	Site Cleanup Completed	2/15/1990	
4284	Big Sioux Truck Stop	4720 Gateway Drive	Grand Forks ND 58206	Grand Forks	2-29 Management Co. LLC	PO Box 13197	Grand Forks ND 58208	Site Cleanup Completed	9/29/1993	
384	Indianhead Truck Line	4200 Gateway Drive	Grand Forks ND 58201	Grand Forks	Indianhead Truck Line Inc	1947 West County Road C	Saint Paul MN 55113	Site Cleanup Completed	6/12/1990	359
1249	University of North Dakota	PO Box 8154	Grand Forks ND 58202	Grand Forks	University of North Dakota	PO Box 9031	Grand Forks ND 58202	Site Cleanup Completed	9/20/1989	366
3999	B and H Service	1101 N 5th Avenue	Grand Forks ND 58201	Grand Forks	B&H Inc	1101 N 5th	Grand Forks ND 58201	Site Cleanup Completed	5/27/1994	388
96	Grand Forks City Fire Department	2000 17th Avenue South	Grand Forks ND 58201	Grand Forks	Grand Forks city fire department	1015 North Columbia Road	Grand Forks ND 58201	Site Cleanup Completed	8/30/1989	391
1125	Reiten and Young International	1601 Northwest Street	Grand Forks ND 58203	Grand Forks	Reiten and Young International	1601 NW Street	Grand Forks ND 58203	Site Cleanup Completed	9/30/1990	404
					7					

				Location					Status	Event
acility	I Site Name	Location A	ddress	City	Owner Name	Owner	Address	Status	Date	ID
596	Sinclair Retail	2800 South Columbia Road	Grand Forks ND 58201	Grand Forks	Sinclair Marketing Inc	550 East South Temple	Salt Lake City UT 84102	Site Cleanup Completed	9/8/1993	406
1031	Holiday Station Store 78	205 N Washington Street	Grand Forks ND 58201	Grand Forks	Cass Oil Company	4567 American Blvd W	Bloomington MN 55437	Site Cleanup Completed	6/2/1993	415
1763	Simonson Station Store	310 Gateway Drive	Grand Forks ND 58201	Grand Forks	Simonsons Station Stores Inc	PO Box 13197	Grand Forks ND 58208	Site Cleanup Completed	2/18/1998	468
2214	City of Grand Forks	12th Avenue North	Grand Forks ND 58206	Grand Forks	City of Grand Forks	724 47th St N	Grand Forks ND 58206	Site Cleanup Completed	11/15/1991	489
287	Dave's Apco Inc	1120 South Washinton Street	Grand Forks ND 58201	Grand Forks	Mark Wavra Marks Amoco	1120 South Washington Street	Grand Forks ND 58201	Site Cleanup Completed	5/20/1998	608
			0 15 1 10 50001					00		
305	Agri-City Cooperative Services	803 So Washington	Grand Forks ND 58201	Grand Forks	Agri-Valley	2002 North Washington St	Grand Forks ND 58203	Site Cleanup Completed	3/10/1999	
626	Daytons Columbia Mall	2800 columbia road	Grand Forks ND 58201	Grand Forks	Dayton Hudson Dept Stores	700 Nicoller Mall	Minneapolis MN 55402	Site Cleanup Completed	10/19/1994	
1326	Amoco S S 535	4315 DeMers Avenue	Grand Forks ND 58201	Grand Forks	Dusterhoft Oil Inc	4315 Demers Avenue	Grand Forks ND 58201	Site Cleanup Completed	11/2/1998	
1328	Amoco S S 8694	3635 Gateway Drive	Grand Forks ND 58203	Grand Forks	B-One Inc	3635 Gateway Drive	Grand Forks ND 58203	Site Cleanup Completed	2/18/1998	
1338	Amoco SS 5053	1301 South University Avenue	Grand Forks ND 58201	Grand Forks	University Landing Strip	1301 University Ave	Grand Forks ND 58203	Site Cleanup Completed	11/2/1989	661
1877	Torreson Oil	524 Gateway Drive	Grand Forks ND 58203	Grand Forks	Bob's Oil Company Inc	524 Gateway Drive	Grand Forks ND 58203	Site Cleanup Completed	5/12/1998	735
377	Firestone Store	1439 S Washington Street	Grand Forks ND 58201	Grand Forks	Firestone Tire and Rubber Company	1200 Firestone Parkway	Akron OH 44317	Site Cleanup Completed	5/20/1994	740
	ana	and a set week and a set of the set	One of Forder ND 50004		A and Mallion	OOOO Needle Weekington Ot	0 15 1 10 50000	0.4- 0.1	0.0000	7.0
508	Farmers Union Oil Company	820 South Washington Street	Grand Forks ND 58201	Grand Forks	Agri-Valley	2002 North Washington St	Grand Forks ND 58203	Site Cleanup Completed	9/22/1997	742
1107	General Store 757	2208 Gateway Drive	Grand Forks ND 58201	Grand Forks	Grand Forks County Highway Department	PO Box 482	Grand Forks ND 58206	Site Cleanup Completed	10/4/1990	759
1107		•			Duane E Williams					
1491	Highway Host Restaurant	3615 Gateway Drive	Grand Forks ND 58201	Grand Forks	Duarie E Williams	615 Omega	Grand Forks ND 58201	Site Cleanup Completed	5/7/1992	767
2022	Grand Forks Air Force Base	319 CES /CEVC 525 6th Avenue	Grand Forks ND 58205	Grand Forks	Grand Forks Air Force Base	319 CES/CEVC	Grand Forks ND 58205	Site Cleanup Completed	10/13/1994	817
2022	Grand Forks All Follow Dase	5.0 OLO /OL VO 320 Oli Avenue	Sidilo Folks ND 30203	CIAIIU FUINS	C.C. C TORG ALL TORGE DAGE	310 020/02 10	GIANU I OINS ND 30203	One Oleanap Completed	10/13/1994	017
2022	Grand Forks Airforce Base	319 CES /CEVC 525 6th Avenue	Grand Forks ND 58205	Grand Forks	Grand Forks Air Force Base	319 CES/CEVC	Grand Forks ND 58205	Site Cleanup Completed	11/15/1994	818
				G.G.G. Ond			3.4.6. 5 140 00200		,,1004	5.5
2022	Grand Forks Airforce Base	319 CES /CEVC 525 6th Avenue	Grand Forks ND 58205	Grand Forks	Grand Forks Air Force Base	319 CES/CEVC	Grand Forks ND 58205	Site Cleanup Completed	5/20/1994	819
-										
2022	Grand Forks Air Force Base	319 CES /CEVC 525 6th Avenue	Grand Forks ND 58205	Grand Forks	Grand Forks Air Force Base	319 CES/CEVC	Grand Forks ND 58205	Site Cleanup Completed	5/19/1995	820
2022	Grand Forks Airforce Base	319 CES /CEVC 525 6th Avenue	Grand Forks ND 58205	Grand Forks	Grand Forks Air Force Base	319 CES/CEVC	Grand Forks ND 58205	Site Cleanup Completed	5/24/1994	821
2022	Grand Forks Air Force Base	319 CES /CEVC 525 6th Avenue	Grand Forks ND 58205	Grand Forks	Grand Forks Air Force Base	319 CES/CEVC	Grand Forks ND 58205	Site Cleanup Completed	12/2/1994	822
2022	Grand Forks Airforce Base	319 CES /CEVC 525 6th Avenue	Grand Forks ND 58205	Grand Forks	Grand Forks Air Force Base	319 CES/CEVC	Grand Forks ND 58205	Site Cleanup Completed	7/24/1998	823
2022	Grand Forks Air Force Base	319 ces/cevc 525 6th Avenue	Grand Forks ND 58205	Grand Forks	Grand Forks Air Force Base	319 CES/CEVC	Grand Forks ND 58205	Site Cleanup Completed	8/12/1994	824
2022	Grand Forks Air Force Base	319 ces/cevc 525 6th Avenue	Grand Forks ND 58205	Grand Forks	Grand Forks Air Force Base	319 CES/CEVC	Grand Forks ND 58205	Site Cleanup Completed	6/9/1994	825
2022	Grand Forks Air Force Base	319 ces/cevc 525 6th avenue	Grand Forks ND 58205	Grand Forks	Grand Forks Air Force Base	319 CES/CEVC	Grand Forks ND 58205	Site Cleanup Completed	6/15/1994	826
2022	Grand Forks Air Force Base	319 ces/cevc 525 6th Avenue	Grand Forks ND 58205	Grand Forks	Grand Forks Air Force Base	319 CES/CEVC	Grand Forks ND 58205	Site Cleanup Completed	10/18/1994	827
1327	Amoco Service Station No 5120	921 South Washington Ave	Grand Forks ND 58201	Grand Forks	Mark Wavra Marks Amoco	1120 South Washington Street	Grand Forks ND 58201	Closure Letter	1/6/2009	849
1338	Amoco Service Station No 5053	1301 University Ave	Grand Forks ND 58201	Grand Forks	University Landing Strip	1301 University Ave	Grand Forks ND 58203	Closure Letter	1/6/2009	
1101	Mini Mart 664	4326 Gateway Drive	Grand Forks ND 58203	Grand Forks	Loaf 'n Jug\Mini Mart Inc	442 Keeler Parkway	Pueblo CO 81001	Site Cleanup Completed	11/16/2006	925
1785	Mini Mart 641	2401 South Columbia Road	Grand Forks ND 58201	Grand Forks	Loaf 'n Jug\Mini Mart Inc	442 Keeler Parkway	Pueblo CO 81001	Petroleum	5/20/2009	945
94	Grandin Cooperative Oil Co	Off I 94 Box 199	Grandin ND 58038	Grandin	Grandin Cooperative Oil Company	Box 199	Grandin ND 58038	Site Cleanup Completed	7/27/1993	
2512	B and B Service	Main Street	Granville ND 58741	Granville	D K Service	6012 8th Ave N	Granville ND 58741	Site Investigation Continuing	6/1/1998	
2285	Lees Store and Café	Grassy Butte	Grassy Butte ND 58634	Grassy Butte	First International Bank	100 N Main	Watford City ND 58854	Site Cleanup Completed	10/6/1993	
2463	Melroe Company	536 26th Street	Gwinner ND 58040	Gwinner	Melroe Company	PO Box 128	Gwinner ND 58040	Site Cleanup Completed	11/18/1994	42
275	Gwinner Service Inc	Hwy 13 Box 38	Gwinner ND 58040	Gwinner	Gwinner One Stop Inc	8 North Main Street	Gwinner ND 58040	Site Cleanup Completed	6/11/1991	241
3478	West End Service	Halliday	Halliday ND 58636	Halliday	West End Service	Halliday	Halliday ND 58636	Site Cleanup Completed	10/4/1997	
399	J and N Service	PO Box 456	Halliday ND 58636	Halliday	J and N Service	PO Box 456	Halliday ND 58636	Site Cleanup Completed	4/6/1991	
3581	Halliday Standard	Main Street	Halliday ND 58636	Halliday	Joel P Bergstedt	PO Box 84	Coleharbor ND 58531	Site Cleanup Completed	7/16/1998	
985	Hamilton Motors	Main Street	Hamilton ND 58238	Hamilton	Hamilton Motors	PO Box 198	Hamilton ND 58238	Site Cleanup Completed	10/3/1990	
625	Hampden Oil Company	PO Box 123	Hampden ND 58338	Hampden	Hampden Oil Company	Hwy 3 West Main Street	Hampden ND 58338	Site Cleanup Completed	10/23/1992	152
l						BB B 446				
3062	Cenex Soil Service Center	303 2nd Street Southwest	Hampden ND 58338	Hampden	Cenex Land O Lakes Engineering Minot	PO Box 116	Minneapolis MN 55440	Site Cleanup Completed	11/2/1992	
4292	Hiway Texaco Service	204 6th Street Southwest	Hankinson ND 58041	Hankinson	Highway Texaco Service	204 SW 6th Street	Hankinson ND 58041	Site Cleanup Completed	7/14/1994	
806	Cenex Service Center	410 6th Street S W	Hankinson ND 58041	Hankinson	Dale Held	802 1st Ave SW	Hankinson ND 58041	Site Cleanup Completed	9/23/1994	369
416	MGS Oil	Main and 6th Street	Hankinson ND 58041	Hankinson	Marne J Schildberger	I-29 Hwy 11	Hankinson ND 58041	Site Cleanup Completed	6/27/1998	
3495	Helmers Coop	Hannaford	Hannaford ND 58448	Hannaford	Scott Helmer	PO Box 40	Hannaford ND 58448	Site Cleanup Completed	7/1/1992	
232	Harvey Municipal Airport	Highway 3 North	Harvey ND 58341	Harvey	Harvey Airport Authority	120 W 8th St	Harvey ND 58341	Site Cleanup Completed	9/2/1992	
3526	Lens Standard Service	701 Lincoln Avenue	Harvey ND 58341	Harvey	Gerald and Wanda Waitschick	701 Lincoln Ave	Harvey ND 58341	Site Investigation Continuing	2/8/1995	251
						2574 NE 25th St				
481	Farmers Union Oil Company	Hwy 52 West	Harvey ND 58341	Harvey	Farmers Union Oil Company	PO Box 67	Harvey ND 58341	Site Cleanup Completed	6/19/2003	
10022	Havana Elevator	PO Box 117	Havana ND 58043	Havana	Gwinner Farmers Elevator Co.	108 NW 1st Street	Gwinner ND 58040	Site Cleanup Completed	7/18/1997	
114	B & H Service	145 West Main	Hazen ND 58545	Hazen	J & L Automotive LLC	145 W Main	Hazen ND 58545	Site Cleanup Completed	10/26/1990	
114	B & H Service	145 West Main	Hazen ND 58545	Hazen	J & L Automotive LLC	145 W Main	Hazen ND 58545	Site Cleanup Completed	9/8/1998	
413	Farmers Union Oil Company	34 E Main	Hazen ND 58545	Hazen	Farmers Union Oil Company	700 4th Ave NE	Hazen ND 58545	Tank Release Under Control	11/4/1993	274
115	Star Mart	334 Antelope Drive	Hazen ND 58545	Hazen	Independent Oil Inc	145 W Main	Hazen ND 58545	Site Cleanup Completed	11/8/2006	343
1408	Highway Express	709 third avenue nw	Hazen ND 58545	Hazen	Melvin C Roth	709 NW 3rd Avenue	Hazen ND 58545	Site Cleanup Completed	11/9/1999	837
31	Hebron Brick Company	East Washington	Hebron ND 58638	Hebron	Hebron Brick Company 8	East Washington	Hebron ND 58638	Site Cleanup Completed	6/29/1991	35
										•

Selection   Selection   Control of Association   Control of Associati		Site Name	Location A	ddraee	Location City	Owner Name	Owne	r Address	Status	Status Date	Even
	Johr									10/19/1993	99
Section   Sect									the state of the s	7/29/1993	380
200   Company of Company   Company of Comp						•					475
March   Marc				-			-	-		5/15/1990	
17		•		•				-		12/31/1995	515
										8/26/2005	856
Progress   1966   1967   1968   1969   196	Supe	perpumper 1	1-29 & Calodonia Ave	Hillsboro ND 58045	Hillsboro	S N Go Stores Inc	2701 South University	Fargo ND 58103	Site Cleanup Completed	11/19/1993	655
State   Parce   Parc	Hillst	sboro Cenex	6 Second Avenue SW	Hillsboro ND 58045	Hillsboro	Agri-Valley	2002 North Washington St	Grand Forks ND 58203	Site Cleanup Completed	6/10/1999	734
Marie Unervoll Company   Main Steel   Hope   Pamies Unervoll Company   108 filtsea Am   Hope   10 2000   Six Chamag Compland	Korne	ner Grocery	Box 193	Hoople ND 58243	Hoople	Dale Brubakken	PO Box 193	Hoople ND 58243	Site Cleanup Completed	8/29/1995	531
March   Provided   March   Provided   March	Valle	ey Auto	Box 175	Hoople ND 58243	Hoople	Valley Auto	Main Street	Hoople ND 58243	Site Cleanup Completed	5/27/1999	840
	Farm	mers Union Oil Company	Main Street	Hope ND 58046	Hope	Farmers Union Oil Company	108 Steele Ave	Hope ND 58046	Site Cleanup Completed	5/8/1990	208
March   Marc	IS W	West Communications	61 Central Avenue Carrington	Hope ND 58046	Hone	Owest	301 West 65th St Room 100	Richfield MN 55423	Site Cleanup Completed	10/13/1989	447
Part   Marce   Part   Marce   Part   Marce   Part			•		•					9/13/1995	159
175						***				8/28/1993	389
Billion   Bird		•								3/31/2001	323
			-			•					186
American Public Sproof Disk of   American Dispect   American N. 2 Series   American N. 2										9/8/1993 9/17/1991	23
Sebastien   Post   American No.   Jamestown No.   Jamestown No.   Jamestown No.   Sebastien   Post   Marcel (Sec.   Sebastien   Sebast											
1495   March   Gas										6/28/1995	30
					Jamestown			Jamestown ND 58401		7/12/2001	34
March   Case   295   Lanescopen No Select   Jamestoom No Select	M an	nd H Gas	325 1st Avenue South	Jamestown ND 58401	Jamestown	Miller and Holmes Inc.		Hudson WI 54016	Site Cleanup Completed	1/19/1996	38
Agent Name   800 First Avenue South   Jamestoom N. 59401   Jamestoom   Loaf 1 July (Min Nat In to   442 Refere Parknoy   Public Q o 10101   Size Cleanup Completed   Size	Jnite	ted Parcel Service	Highway 2 West	Jamestown ND 58401	Jamestown	United Parcel Service	2535 Gomez Avenue	Omaha NE 68107	Site Cleanup Completed	11/16/1998	57
1788   20th Mart   680 First Avenue South   Jamestoom ND 58401   James	M an	nd H Gas	325 1st Avenue South	Jamestown ND 58401	Jamestown	Miller and Holmes Inc.	2311 Oneil Road	Hudson WI 54016	Site Cleanup Completed	1/19/1996	69
Jamestown ND 58401   Jamesto	South	ith Mart	806 First Avenue South	Jamestown ND 58401	Jamestown	Loaf 'n Jug\Mini Mart Inc	442 Keeler Parkway	Pueblo CO 81001	Site Cleanup Completed	2/28/1992	73
Styleam Cert Wash   1006 Pin Avenue S E.   Jamestown N D 58401							-			2/15/1996	132
See Play   See										2/7/1996	140
										4/18/2005	156
							•			9/9/1992	162
	_									3/27/1993	217
Description   Section						•					217
										1/14/1993	
Dodgson Inc.   2012 Of Street NW   Jamestown ND 58401   Jamestown ND 58401   Jamestown ND 58401   Jamestown ND 58401   Jamestown ND 58402   Jamestown ND 58402   Jamestown ND 58402   Jamestown ND 58402   Jamestown ND 58403   Jamestown ND 58403   Jamestown ND 58404   Jamestown ND 5			•							8/25/1992	
BP   Annox S 2099   801 1st Avenue   Jamestown ND 58401   Jamestown ND 58402   Jamestown ND 58403   Jamestown ND 58403   Jamestown ND 58404   Jamestown ND 58404   Jamestown ND 58405   Samestown ND 58405   Samestown ND 58406   Jamestown ND										10/12/1990	277
Mayor Truck line   1207 South Revenue   Jamestown ND 58401   Jamestown ND 58402   Jamestown ND 58402   Jamestown ND 58402   Jamestown ND 58403   Jamestown ND 58403   Jamestown ND 58404   Jamestown ND 58404   Jamestown ND 58401   Jamestown	Dodg	lgson Inc.	201 2nd Street NW	Jamestown ND 58401	Jamestown	•	616 NW 9th Street	Jamestown ND 58401	Site Cleanup Completed	4/30/1993	320
	_								00.		
20							-			9/15/1994	412
1398 Amonco SS 5115   194 and U S 281   Jamestown ND 58401   Jamestown	•				Jamestown	-				5/13/1993	425
2386 Art Henke Excavating   1514 4th Avenue Southwest   Jamestown ND 58401   Jamestown ND 5	Farm	mers Union Oil Company			Jamestown			Jamestown ND 58402		6/7/1990	442
Jamestown Truck Plaza   1609 Business loop East   Jamestown ND 58401	Amo	oco SS 5115	I-94 and U S 281	Jamestown ND 58401	Jamestown	Wonnenberg LLC	808 20th Street SW	Jamestown ND 58401	Site Cleanup Completed	12/17/1993	477
3 and L Service   215 Mt Street   Jamestown ND 58401   Jamestown ND 58404   Jamestown ND 58	Art H	Henke Excavating	1514 4th Avenue Southwest	Jamestown ND 58401	Jamestown		1514 SW 4th Avenue	Jamestown ND 58401	Site Cleanup Completed	7/26/1991	522
Sudinicks Excavating   450 3rd Street SW   Jamestown ND 58401   Jamest	Jame	nestown Truck Plaza	1609 Business loop East	Jamestown ND 58401	Jamestown	S & R Truck Plaza, LLC	1609 East Business Loop	Jamestown ND 58401	Site Cleanup Completed	6/14/1999	527
Main Street 66 Main Street 67 Main Street 68 Main Street 88 Manco Service Station # 5115  194 and 281  Jamestown ND 58401 Jamest	Jano	nd L Service	215 5th Street	Jamestown ND 58401	Jamestown	J and L Service	215 NW 5th Street	Jamestown ND 58401	Site Cleanup Completed	4/17/1990	534
Amoco Service Station # 5115    -94 and 281    Jamestown ND 58401    Jamestown ND 58454    Jamestown ND 58545    Jamestown ND 58545	Rudn	Inicks Excavating	450 3rd Street SW	Jamestown ND 58401	Jamestown	Gerald Rudnick	Box 632	Jamestown ND 58401	Site Cleanup Completed	8/22/1990	548
Amoco Service Station # 5115    -94 and 281    Jamestown ND 58401    Jamestown ND 58454    Jamestown ND 58545    Jamestown ND 58545		•		Jamestown ND 58401		Phillips 66 Company				9/21/1993	748
Amoco Service Station 7333 922 10th Street SE Jamestown ND 58401 Jamestown Termin 2299 W County Road C Roseville NM 55113 Site Cleanup Completed Jud ND 58454 Site Cleanup Completed Polary Main Street Main Street Karfsruhe ND 58744 Karfsruhe Leonard Wald Box 354 Kartsruhe ND 58744 Site Cleanup Completed Polary Main Street Karfsruhe ND 58744 Karfsruhe Leonard Wald Box 354 Kartsruhe ND 58744 Site Cleanup Completed Polary Service At 14 West Main Keene ND 58874 Kartsruhe ND 58746 Kartsruhe ND 58746 Kennare Starley B Freeman Oil and Body Shop 101 South Central Kennare ND 58746 Killdeer ND 58640 Killdeer ND 58640 Killdeer S Curves Auto and Repair Box 246 Killdeer ND 58640 Site Cleanup Completed Killdeer ND 58640 Killdeer ND 58640 Killdeer S Curves Auto and Repair Box 252 Killdeer ND 58640 Site Cleanup Completed Schmidt No 58640 Site Cleanup Completed ND 58640 Killdeer ND 58651 Kindred ND 58651 K						Wonnenberg LLC				7/10/2001	799
Rode's Service Main Street Jud ND 58454 Jud Rodes Service PO Box 547 Jud ND 58454 Site Cleanup Completed Wald Oil Company Main Street Kaftsruhe ND 58744 Kaftsruhe Leonard Wald Box 354 Kaftsruhe ND 58744 Site Cleanup Completed Box 354 Kaftsruhe ND 58746 Site Cleanup Completed Street	۸	and Coming Station 7000	022 10th Street SE	Inmestour ND E9401	la manatau m		2200 W County Bood C	Descrille MN EE110	Sita Classus Completed	1/0/0001	040
Main Street Karlsruhe ND 58744 Karlsruhe Leonard Wald Box 354 Karlsruhe ND 58744 Site Cleanup Completed 1999 Clauson Springs Recreation Area Kathryn Kathryn ND 58049 Kathryn Barnes County Park Board Box 117 Valley City ND 58072 Site Cleanup Completed 4887 Harrys Service 414 West Main Keene ND 58847 Keene Harry Brown Main Keene ND 58847 Site Cleanup Completed 4887 Harrys Service 110 South Central Kenmare ND 58746 Kenmare ND 5874										1/2/2001	842
1999 Clauson Springs Recreation Area Kathryn Kathryn ND 58049 Kathryn Barnes County Park Board Box 117 Valley City ND 58072 Site Cleanup Completed 4887 Harrys Service 414 West Main Keene ND 58847 Keene Harry Brown Main Keene ND 58847 Site Cleanup Completed 2527 Freeman Oil and Body Shop 101 South Central Kenmare ND 58746 Kenmare Stanley B Freeman 101 S Central Kenmare ND 58746 Site Cleanup Completed 410 Farmers Union Oil Company 105 West Division Kenmare ND 58746 Kenmare Stanley B Freeman 101 S Central Kenmare ND 58746 Site Cleanup Completed 779 S Curves Auto and Repair Highway 22 South Killdeer ND 58640 Killdeer S Curves Auto and Repair Box 246 Killdeer ND 58640 Site Cleanup Completed 779 S Curves Auto and Repair Box 246 Killdeer ND 58640 Site Cleanup Completed 780 S Curves Auto and Repair Box 246 Killdeer ND 58640 Site Cleanup Completed 780 S Curves Auto and Repair Box 246 Killdeer ND 58640 Site Cleanup Completed 780 S Curves Auto and Repair Box 246 Killdeer ND 58640 Site Cleanup Completed 780 S Curves Auto and Repair Box 246 Killdeer ND 58640 Site Cleanup Completed 780 S Curves Auto and November 180 S Curves Auto and November										9/11/1990 6/24/1992	698 7
Harrys Service 414 West Main Keene ND 58847 Keene Harry Brown Main Keene ND 58847 Site Cleanup Completed E2527 Freeman Oil and Body Shop 101 South Central Kenmare ND 58746 Kenmare Stanley B Freeman 101 S Central Kenmare ND 58746 Site Cleanup Completed Kenmare Union Oil Company 105 West Division Kenmare ND 58746 Kenmare Farmers Union Oil Company PO Box 726 Kenmare ND 58746 Site Cleanup Completed Killdeer ND 58640 Killdeer N	vaid	ы он оотрану	man olioti	Nanorano ND 00744	Nanaturie	Eddinard France	507 007	Nansiune ND 30744	Site Gleanap Completed	0/24/1332	,
Freeman Oil and Body Shop  101 South Central  Kenmare ND 58746  Killdeer ND 58640  K				•	•	•				7/21/1993	279
Farmers Union Oil Company 105 West Division Kenmare ND 58746 Site Cleanup Completed Killdeer ND 58640 Killdeer ND 58640 Killdeer S Curves Auto and Repair Box 246 Killdeer ND 58640 Site Cleanup Completed Signature No. Site Cleanup Completed Signature No. Site Cleanup Completed Signature ND 58640 Killdeer ND 58640 Site Cleanup Completed ND 58640 Site Cleanup Completed ND 58640 Site Cleanup Completed ND 58640 Killdeer ND 58640 Killdeer ND 58640 Killdeer ND 58640 Site Cleanup Completed ND 58640 Site Cleanup Completed ND 58640 Site Cleanup Completed ND 58640 Killdeer ND 58640 Killdeer ND 58640 Killdeer ND 58640 Site Cleanup Completed Site ND 58640 Site Cleanup Completed ND 58645 Site Cleanup Completed ND 58645 Site Cleanup Completed ND 58645 Sit		,			Keene			Keene ND 58847		1/16/1998	143
Killdeer ND 58640 Killdeer ND 58640 Killdeer S Curves Auto and Repair Box 246 Killdeer ND 58640 Site Cleanup Completed  Killdeer ND 58640 Killdeer ND 58640 Killdeer S Curves Auto and Repair Box 246 Killdeer ND 58640 Site Cleanup Completed  Killdeer ND 58640 Site Cleanup Completed  Killdeer ND 58640 Killdeer Dunn County PO Box 105 Manning ND 58642 Site Cleanup Completed  Killdeer ND 58640 Killdeer ND 58640 Killdeer Dunn County PO Box 105 Manning ND 58642 Site Cleanup Completed  Killdeer ND 58640 Site Cleanup Completed  Killdeer ND 58640 Site Cleanup Completed  Killdeer ND 58640 Killdeer ND 58640 Killdeer ND 58640 Killdeer ND 58640 Site Cleanup Completed  Killdeer ND 58640 Site Cleanup Completed ND 58051 Kindred ND 58051 Kindred ND 58051 Kindred MD 58051 Kindred Sulk Plant Kindred ND 58051 Site Cleanup Completed  Kindred ND 58051 Site Cleanup Completed Sulk Plant Kindred ND 58051 Site Cleanup Completed  Kindred ND 58051 Site Cleanup Completed Sulk Plant Kindred ND 58051 Site Cleanup Completed  Kindred ND 58051 Site Cleanup Completed Sulk Plant Sul	Freer	eman Oil and Body Shop	101 South Central	Kenmare ND 58746	Kenmare	Stanley B Freeman	101 S Central	Kenmare ND 58746	Site Cleanup Completed	10/28/1996	438
Grab n Go Convenience Store Hwy 22 and 200 Killdeer ND 58640 Killdeer Grab n Go Convenience Store PO Box 180 Killdeer ND 58640 Site Cleanup Completed Manning ND 58642 Site Cleanup Completed Some Schmidtys Auto Service 401 Central Avenue Southwest Killdeer ND 58640 Killdeer Dunn County PO Box 572 Killdeer ND 58640 Site Cleanup Completed Manning ND 58642 Site Cleanup Completed Some Schmidtys Auto Service 401 Central Avenue Southwest Killdeer ND 58640 Killdeer Andrew and Anita Mjolhus PO Box 572 Killdeer ND 58640 Site Cleanup Completed Some Some Some Some Some Some Some Some	Farm	mers Union Oil Company	105 West Division	Kenmare ND 58746	Kenmare	Farmers Union Oil Company	PO Box 726	Kenmare ND 58746	Site Cleanup Completed	3/5/1998	622
1277 Dunn County ;) Killdeer ND 58640 Killdeer Dunn County P0 Box 105 Manning ND 58642 Site Cleanup Completed 3910 Schmidtys Auto Service 401 Central Avenue Southwest Killdeer ND 58640 Killdeer Dean Bender Chevrolet Inc 500 SE Central Killdeer ND 58640 Killdeer Dean Bender Chevrolet Inc 500 Central SE Killdeer ND 58640 Site Cleanup Completed 500 Se Central SE Killdeer ND 58640 Site Cleanup Completed Sulk Plant Kindred ND 58051 Site Cleanup Completed Sulk Plant Kindred ND 58051 Site Cleanup Completed Sulk Plant Kindred ND 58051 Site Cleanup Completed Sulk Plant Service Services Lane 220 South 1st Avenue Kindred ND 58051 Kindred Express Land LLC 220 1st Ave S Kindred ND 58051 Site Cleanup Completed United Oil Co 41 5th Avenue South Kindred ND 58051 Kindred Cenex Harvest States Box 367 West Farg ND 58078 Site Cleanup Completed Cenex Harvest States Site Cleanup Completed Services Site Cleanup Completed Site Cl	S Cu	urves Auto and Repair	Highway 22 South	Killdeer ND 58640	Killdeer	S Curves Auto and Repair	Box 246	Killdeer ND 58640	Site Cleanup Completed	5/11/1994	27
1277 Dunn County ;) Killdeer ND 58640 Killdeer ND 50040 Killdeer Dunn County P0 Box 105 Manning ND 58642 Site Cleanup Completed 3910 Schmidtys Auto Service 401 Central Avenue Southwest Killdeer ND 58640 Killdeer Andrew and Anita Mjolhus PC Box 572 Killdeer ND 58640 Site Cleanup Completed 401 Central Avenue Southwest Killdeer ND 58640 Killdeer Dean Bender Chevrolet Inc 500 Central SE Killdeer ND 58640 Site Cleanup Completed Sulk Plant Address Unknown Kindred ND 58051 Kindred Bulk Plant Kindred MD 58051 Site Cleanup Completed 475 Express Lane 220 South 1st Avenue Kindred ND 58051 Kindred Express Land LLC 220 1st Ave S Kindred ND 58051 Site Cleanup Completed United Oil Co 41 5th Avenue South Kindred ND 58051 Kindred Cenex Harvest States Box 367 West Fargy ND 58078 Site Cleanup Completed 4830 Pustad's 421 Elm Street Kindred ND 58051 Kindred Express Land LLC 220 1st Ave S Kindred ND 58051 Site Cleanup Completed 4830 Pustad's 421 Elm Street Kindred ND 58051 Kindred Rustads Box 67 Kindred ND 58051 Site Cleanup Completed 4830 Pustad's 421 Elm Street Kindred ND 58051 Kindred Rustads Box 67 Kindred ND 58051 Site Cleanup Completed 3637 Kullm Standard 14 Main Avenue North Kullm ND 58456 Kullm Steve Kinzler 14 N Main Avenue Kullm ND 58456 Site Cleanup Completed 44000 Farmers Union Oil Company Main Street Kullm ND 58456 Kullm Allied Energy 109 Industrial Park Edgeley ND 58433 Site Cleanup Completed	Grah	b n Go Convenience Store	Hwy 22 and 200	Killdeer ND 58640	Killdeer	Grab n Go Convenience Store	PO Box 180	Killdeer ND 58640	Site Cleanup Completed	8/21/1993	182
Schmidtys Auto Service 401 Central Avenue Southwest Killdeer ND 58640 Killdeer ND 58640 Killdeer ND 58640 Killdeer ND 58640 Site Cleanup Completed South Service Dean Bender Chevrolet Inc 500 S E Central Killdeer ND 58640 Killdeer Dean Bender Chevrolet Inc 500 Central SE Killdeer ND 58640 Site Cleanup Completed Sulk Plant Kindred ND 58051 Kindre			)	100 1 10 500 10		B 0 .	D0 D 405		01 01 0 11 1	8/16/1991	299
Dean Bender Chevrolet Inc 500 S E Central Killdeer ND 58640 Killdeer ND 58640 Killdeer Dean Bender Chevrolet Inc 500 Central SE Killdeer ND 58640 Site Cleanup Completed Bulk Plant Kindred ND 58051 Site Cleanup Completed Express Lane 220 South 1st Avenue Kindred ND 58051 Kindred Express Land LLC 220 1st Ave S Kindred ND 58051 Site Cleanup Completed Site Cleanup Comp		•	401 Central Avenue Southwest							10/12/1989	470
Bulk Plant Address Unknown Kindred ND 58051 Kindred Bulk Plant Kindred MD 58051 Site Cleanup Completed Express Lane 220 South 1st Avenue Kindred ND 58051 Kindred Express Land LLC 220 1st Ave S Kindred ND 58051 Site Cleanup Completed United Oil Co 41 5th Avenue South Kindred ND 58051 Kindred Cenex Harvest States Box 367 West Fargo ND 58078 Site Cleanup Completed Completed Vinited Oil Company 220 First Avenue South Kindred ND 58051 Kindred Express Land LLC 220 1st Ave S Kindred ND 58051 Site Cleanup Completed Express Land LLC 220 1st Ave S Kindred ND 58051 Site Cleanup Completed Vinited Oil Company 421 Elm Street Kindred ND 58051 Kindred Rustads Box 67 Kindred ND 58051 Site Cleanup Completed Vinited ND 58051 Site Cleanup Completed Vinited ND 58051 Kindred ND 58051 Site Cleanup Completed Vinited ND 58051 Vinited ND 58051 Site Cleanup Completed Vinited ND 58051 Vinited ND 58051 Site Cleanup Completed Vinited ND 58051 Vinited ND 580										1/1/2000	646
Express Lane 220 South 1st Avenue Kindred ND 58051 Kindred Cenex Harvest States Box 367 West Fargo ND 58078 Site Cleanup Completed Cenex Harvest States Box 367 West Fargo ND 58078 Site Cleanup Completed United Oil Company 220 First Avenue South Kindred ND 58051 Kindred Express Land LLC 220 1st Ave S Kindred ND 58051 Site Cleanup Completed Express Land LLC 220 1st Ave S Kindred ND 58051 Site Cleanup Completed Express Land LLC 220 1st Ave S Kindred ND 58051 Site Cleanup Completed Express Land LLC 220 1st Ave S Kindred ND 58051 Site Cleanup Completed Rustad's Box 67 Kindred ND 58051 Site Cleanup Completed Rustad's Rustad's Box 67 Kindred ND 58051 Site Cleanup Completed Site Cleanup C											
United Oil Co 41 5th Avenue South Kindred ND 58051 Kindred Cenex Harvest States Box 367 West Fargo ND 58078 Site Cleanup Completed Express Land LLC 220 1st Ave S Kindred ND 58051 Site Cleanup Completed Express Land LLC 220 1st Ave S Kindred ND 58051 Site Cleanup Completed Express Land LLC 220 1st Ave S Kindred ND 58051 Site Cleanup Completed Express Land LLC 220 1st Ave S Kindred ND 58051 Site Cleanup Completed Express Land LLC 220 1st Ave S Kindred ND 58051 Site Cleanup Completed Express Land LLC 220 1st Ave S Kindred ND 58051 Site Cleanup Completed Express Land LLC 220 1st Ave S Kindred ND 58051 Site Cleanup Completed Express Land LLC 220 1st Ave S Kindred ND 58051 Site Cleanup Completed Express Land LLC 220 1st Ave S Kindred ND 58051 Site Cleanup Completed Express Land LLC 220 1st Ave S Kindred ND 58051 Site Cleanup Completed Express Land LLC 220 1st Ave S Kindred ND 58051 Site Cleanup Completed Express Land LLC 220 1st Ave S Kindred ND 58051 Site Cleanup Completed Express Land LLC 220 1st Ave S Kindred ND 58051 Site Cleanup Completed Express Land LLC 220 1st Ave S Kindred ND 58051 Site Cleanup Completed Express Land LLC 220 1st Ave S Kindred ND 58051 Site Cleanup Completed Express Land LLC 220 1st Ave S Kindred ND 58051 Site Cleanup Completed Express Land LLC 220 1st Ave S Kindred ND 58051 Site Cleanup Completed Express Land LLC 220 1st Ave S Kindred ND 58051 Site Cleanup Completed Express Land LLC 220 1st Ave S Kindred ND 58051 Site Cleanup Completed Express Land LLC 220 1st Ave S Kindred ND 58051 Site Cleanup Completed Express Land LLC 220 1st Ave S Kindred ND 58051 Site Cleanup Completed Express Land LLC 220 1st Ave S Kindred ND 58051 Site Cleanup Completed Express Land LLC 220 1st Ave S Kindred ND 58051 Site Cleanup Completed Express Land LLC 220 1st Ave S Kindred ND 58051 Site Cleanup Completed Site Cleanup Completed Express Land LLC 220 1st Ave S Kindred ND 58051 Site Cleanup Completed Si										6/23/2000	194
475 United Oil Company 220 First Avenue South Kindred ND 58051 Kindred Express Land LLC 220 1st Ave S Kindred ND 58051 Site Cleanup Completed 4830 Rustad's 421 Elm Street Kindred ND 58051 Kindred Rustad's Box 67 Kindred ND 58051 Site Cleanup Completed 3537 Kulm Standard 14 Main Avenue North Kulm ND 58456 Kulm Steve Kinzler 14 N Main Avenue Kulm ND 58456 Site Cleanup Completed 3007 Farmers Union Oil Company Main Street Kulm ND 58456 Kulm Allied Energy 109 Industrial Park Edgeley ND 58433 Site Cleanup Completed	-					·				9/5/1990	
4830 Rustad's 421 Elm Street Kindred ND 58051 Kindred Rustad's Box 67 Kindred ND 58051 Site Cleanup Completed 3537 Kulm Standard 14 Main Avenue North Kulm ND 58456 Kulm Steve Kinzler 14 N Main Avenue Kulm ND 58456 Site Cleanup Completed 3007 Farmers Union Oil Company Main Street Kulm ND 58456 Kulm Allied Energy 109 Industrial Park Edgeley ND 58433 Site Cleanup Completed								-		10/8/1998	597
Stee Cleanup Completed  Kulm Standard 14 Main Avenue North Kulm ND 58456 Kulm Steve Kinzler 14 N Main Avenue Kulm ND 58456 Site Cleanup Completed  Kulm ND 58456 Kulm Allied Energy 109 Industrial Park Edgeley ND 58433 Site Cleanup Completed						•				6/10/1998	628
3007 Farmers Union Oil Company Main Street Kulm ND 58456 Kulm Allied Energy 109 Industrial Park Edgeley ND 58433 Site Cleanup Completed										6/11/1999	715
										8/25/1989	31
1913 U S West Communication 2nd Street West Avenue B Lakota ND 58344 Lakota Qwest 301 West 65th St Room 100 Richfield MN 55423 Site Cleanup Completed	Farm	mers Union Oil Company	Main Street	Kulm ND 58456	Kulm	Allied Energy	109 Industrial Park	Edgeley ND 58433	Site Cleanup Completed	7/1/1998	445
	USI	West Communication	2nd Street West Avenue B	Lakota ND 58344	Lakota	Qwest	301 West 65th St Room 100	Richfield MN 55423	Site Cleanup Completed	2/28/1994	681
1070 Hird Implement Co 316 3rd Avenue South East LaMoure ND 58458 LaMoure David Meyer 9 PO Box 393 Lisbon ND 58054 Site Cleanup Completed										4/11/1994	245

				Location					Status	Even
acility			n Address	City	Owner Name		Address	Status	Date	ID
2921	Farmers Union Oil Company	Main Street	LaMoure ND 58458	LaMoure	Farmers Union Oil Company	PO Box 177	LaMoure ND 58458	Site Cleanup Completed	11/22/1989	
3671	Fisk Service and Wash	307 7th Avenue	Langdon ND 58249	Langdon	Wales Farmers Elevator Inc	PO Box 147	Wales ND 58281	Site Cleanup Completed	6/24/1993	
3629	Dicks Service	301 9th Avenue	Langdon ND 58249	Langdon	Bill Perius	301 9th Avenue	Langdon ND 58249	Site Cleanup Completed	6/29/1993	
1312	Superpumper 9	108 9th Avenue North	Langdon ND 58249	Langdon	Superpumper Inc	100 27th Street NE	Minot ND 58701	Site Cleanup Completed	9/26/1996	
3470	Johnston Chevrolet Inc.	PO Box 159	Lansford ND 58750	Lansford	Johnston Motor Company Inc	622 East Main	Lansford ND 58750	Site Cleanup Completed	5/12/1999	811
1865	Lou-Ells Bar	Main	Lawton ND 58345	Lawton	Lee Settingsgard	RR 1 Box 72	Edmore ND 58330	Site Cleanup Completed	5/12/1992	
1869	Morris Service	RR Box 19	Leonard ND 58052	Leonard	Roger Morris	RR Box 19	Leonard ND 58052	Site Cleanup Completed	4/18/1996	54
765	Lidgerwood Public School	28 3rd Avenue S E	Lidgerwood ND 58053	Lidgerwood	Lidgerwood Public School District	28 SE 3rd Avenue	Lidgerwood ND 58053	Site Cleanup Completed	12/18/1990	127
601		154 Wiley Avenue	Lidgerwood ND 58053	-	Farmers Union Oil Company	154 Wiley Avenue N	-	Site Cleanup Completed	2/8/1993	
	Farmers Union Oil Company	117 Wiley Avenue	Lidgerwood ND 58053	Lidgerwood	Gary Scheffler	PO Box 327	Lidgerwood ND 58053	Site Cleanup Completed		
3596	Amoco Food Shop	-		Lidgerwood	-		Lidgerwood ND 58053		7/14/1993	
3596	Amoco Food Shop	117 Wiley Avenue South	Lidgerwood ND 58053	Lidgerwood	Gary Scheffler	PO Box 327	Lidgerwood ND 58053	Site Cleanup Completed	5/2/1995	
9994	Lignite Site	Main Street	Lignite ND 58752	Lignite	Lignite Site	Main Street	Lignite ND 58752	Site Investigation Continuing	7/10/1998	
74	Kem Electric Cooperative Inc	107 South Broadway	Linton ND 58552	Linton	Kem Electric Cooperative Inc	107 S Broadway	Linton ND 58552	Site Cleanup Completed	6/22/1989	
1024	Linton School Bus Garage	101 NE 3rd Street	Linton ND 58552	Linton	Linton Public School	101 NE 3rd Street	Linton ND 58552	Site Cleanup Completed	6/20/1991	
677	Martin Oil Company	214 South Broadway	Linton ND 58552	Linton	Martin Oil Company	214 South Broadway	Linton ND 58552	Site Cleanup Completed	9/29/1998	641
								Removal Following Suspected		
1776	Bosch Standard	124 S Broadway	Linton ND 58552	Linton	Bosch Oil Company	PO Box 685	Linton ND 58552	Release: Petroleum	9/26/1999	
584	Farmers Union Oil Company	715 Main	Lisbon ND 58054	Lisbon	Farmers Union Oil Company	715 Main	Lisbon ND 58054	Site Cleanup Completed	11/2/1990	78
1255	Lisbon Oil Co	601 Main	Lisbon ND 58054	Lisbon	Lisbon Oil Company	601 Main	Lisbon ND 58054	Site Cleanup Completed	4/18/1995	240
1182	Lisbon Standard	304 Main Street	Lisbon ND 58054	Lisbon	Lyle Milbrandt	PO Box 1026	Lisbon ND 58054	Site Cleanup Completed	12/18/1998	654
4310	Farmers Union Oil Company	Main Street South	Litchville ND 58461	Litchville	Dakota Plains Cooperative	151 NW 9th Avenue	Valley City ND 58072	Site Cleanup Completed	6/20/1990	
496	Bumper to Bumper	302 5th Street	Litchville ND 58461	Litchville	Garys Standard Service	302 5th St	Litchville ND 58461	Site Cleanup Completed	8/4/1998	
461	Dels Maddock Mini Mart	401 Western Ave	Maddock ND 58348	Maddock	Jerry Rameden	Box 37	Maddock ND 58348	Site Cleanup Completed	8/19/1998	
2258	Makoti Service Center	Box 41	Makoti ND 58756	Makoti	Blowers Oil Company	Box 41	Makoti ND 58756	Site Cleanup Completed	12/7/1995	
2563	Rench Garage	South Main	Makoti ND 58756	Makoti	Rensch Garage Inc	PO Box 7	Makoti ND 58756	Site Cleanup Completed	7/15/1998	
1633	MAFB MLF-F10	S14 T152N R88W	Makoti ND 58756	Makoti	5 BW/CC	320 Peacekeeper Place	Minot AFB ND 58705	Site Cleanup Completed	11/20/2001	
2465	Mandan City Shop	411 6th Avenue S W	Mandan ND 58554	Mandan	City of Mandan	205 NW 2nd Avenue	Mandan ND 58554	Site Cleanup Completed	10/2/1991	
			Mandan ND 58554		-					
1504	Village Mart	609 6th Avenue Southeast		Mandan	J and L Development Inc	1409 Bayview court	Bismarck ND 58501	Site Cleanup Completed	6/15/1993	
245	Ressler Chevrolet Inc	1500 2nd Street NE	Mandan ND 58554	Mandan	Ressler Chevrolet Inc Inc	1500 NE 2nd Street	Mandan ND 58554	Site Cleanup Completed	7/29/1991	
466	Tri B Oil Inc	Hwy 10 West	Mandan ND 58554	Mandan	Tri B Oil Inc	RR 2 Box 148	Minot ND 58701	Site Cleanup Completed	6/22/1999	
236	Dixon Brothers shop	1802 Mandan Avenue	Mandan ND 58554	Mandan	Dixon Brothers Inc	PO Drawer 8	Newcastle WY 82701	Site Cleanup Completed	6/7/1993	
236	Dixon Brothers Inc shop	1802 Mandan Avenue	Mandan ND 58554	Mandan	Dixon Brothers Inc	PO Drawer 8	Newcastle WY 82701	Site Cleanup Completed	6/7/1993	96
1921	US West Communications	Mandan Garage	Mandan ND 58554	Mandan	Qwest	301 West 65th St Room 100	Richfield MN 55423	Site Cleanup Completed	4/30/1993	142
1346	Amoco SS 5079	700 West Main	Mandan ND 58554	Mandan	Missouri Valley Petroleum Inc. (MVP)	1722 Mandan Avenue	Mandan ND 58554	Site Cleanup Completed	12/28/1998	153
363	Monarch Products Company	300 Mandan Avenue	Mandan ND 58554	Mandan	Monarch Products Company	1300 NW 15th	Minot ND 58701	Site Cleanup Completed	4/3/1996	
1318	Amoco SS 9520	1210 East Main	Mandan ND 58554	Mandan	Missouri Valley Petroleum Inc. (MVP)	1722 Mandan Avenue	Mandan ND 58554	Site Investigation Continuing	3/15/1996	231
2227	Chief Construction	305 10th Avenue Sw	Mandan ND 58554	Mandan	Chief Construction	305 SW 10th Avenue	Mandan ND 58554	Site Cleanup Completed	10/21/1991	243
5106	City of Mandan	;)	Mandan ND 58554	Mandan	City of Mandan	205 NW 2nd Avenue	Mandan ND 58554	Site Cleanup Completed	5/2/1991	289
334	Kyles Conoco	305 West Main	Mandan ND 58554	Mandan	Missouri Valley Petroleum Inc. (MVP)	1722 Mandan Avenue	Mandan ND 58554	Site Cleanup Completed	9/18/1992	295
1461	M and H Gas	322 Main Street East	Mandan ND 58554	Mandan	Miller and Holmes Inc.	2311 Oneil Road	Hudson WI 54016	Site Investigation Continuing	3/6/2002	
307	Stamart	1300 East Main Street	Mandan ND 58554	Mandan	Service Oil Inc	1718 E Main Ave	West Fargo ND 58078	Site Cleanup Completed	8/17/2001	
307	Staman	1300 Last Main Street	Mandan ND 30334	Ivianuan	Gervice Oil Inc	17 TO L WAIT AVE	West Faigu ND 56076	Site Cleanup Completed	6/17/2001	317
1770	Northern Border Pipeline Company	Mandan District Office	Mandan ND 58554	Mandan	Northern Border Pipeline Company	2223 Dodge Street	Omaha NE 68131	Site Cleanup Completed	7/10/1993	328
2390	Kist Livestock Auction Company	Memorial Highway	Mandan ND 58554	Mandan	Kist Livestock Auction Company	Drawer K	Mandan ND 58554	Site Cleanup Completed	10/14/1997	360
5215	City of Mandan	Old Landfill	Mandan ND 58554	Mandan	City of Mandan	205 NW 2nd Avenue	Mandan ND 58554	Routine Removal : Petroleum	5/6/1991	
4924	Cheese Hauling Inc	305 Bis-Man Avenue	Mandan ND 58554	Mandan	Virgil Johnson	2909 Twin City Dr	Mandan ND 58554	Site Cleanup Completed	8/2/1991	
		303 Bis-ivian Avenue								
1739	Burlington Northern Railroad	Jighway 6	Mandan ND 58554	Mandan	BNSF Railway Co.	300 1st St SW	Mandan ND 58554	Petroleum Sita Classus Completed	8/27/1992	
2640 1110	Northern Great Plains General Store	Highway 6 605 East Main	Mandan ND 58554 Mandan ND 58554	Mandan Mandan	USDA ARS Automatic Gas Distributors	Hwy 6 South 8301 E Prentice 202	Mandan ND 58554 Englewood CO 80155	Site Cleanup Completed Site Cleanup Completed	6/29/1990 9/7/1995	
							-			
1345	Red Trail Conoco	2511 Old Red Trail	Mandan ND 58554	Mandan	M.B.M.B. Inc DBA Red Trail Petro	2511 Old Red Trail	Mandan ND 58554	Site Cleanup Completed	12/22/1988	456
	Red Trail Conoco	2511 Red Trail	Mandan ND 58554	Mandan	M.B.M.B. Inc DBA Red Trail Petro	2511 Old Red Trail	Mandan ND 58554	Site Cleanup Completed	6/29/2001	
432	Farmers UnionOil Company	PO Box 366	Mandan ND 58554	Mandan	Farmers Union Oil Company	219 N 20th St	Bismarck ND 58502	Site Cleanup Completed	2/27/2001	
432	Farmers Union Oil Company	810 East Main	Mandan ND 58554	Mandan	Farmers Union Oil Company	219 N 20th St	Bismarck ND 58502	Site Cleanup Completed	7/1/2000	503
335	Sunset Amoco	808 Boundry Road	Mandan ND 58554	Mandan	Missouri Valley Petroleum Inc. (MVP)	1722 Mandan Avenue	Mandan ND 58554	Site Cleanup Completed	4/29/1991	620
1500	J D Auto	814 West Main	Mandan ND 58554	Mandan	Otto Renchler	809 NW 5th Avneue	Mandan ND 58554	Site Cleanup Completed	5/7/1998	
	T : 00 F : .	0004 Tuly 015 2 1	Manday ND 50554		Total Olympia LTD 2	FOOT OLI OLI II II II II		014-01		
2936	Twin City Estates	3001 Twin City Drive	Mandan ND 58554	Mandan	Twin City Dakota LTD Partnership	5005 Old Cedar Lake Road	Minneapolis MN 55416	Site Cleanup Completed	9/16/1998	778
	Keenan Supply Building	2917 NW 37th Street	Mandan ND 58554	Mandan	Keenan Investment Company	601 Glen Oaks Blvd Suite 211	Burbank CA 91502	Site Cleanup Completed	10/10/1990	783
4519										
4519 181	Amoco West Truck Stop	I-94 and Exit 30	Mandan ND 58554	Mandan	Freeway Services Inc	3825 Hightway 25	Mandan ND 58554	Site Cleanup Completed	11/4/1999	796

cility	Site Name	Location A	Address	Location City	Owner Name	Owner	Address	Status	Status Date	Eve
0551	Mandaree School Bus Garage (BIA)	;)	New Town ND 58763	New Town	BIA Fort Berthold Agency	PO Box 370	Mandaree ND 58757	Monitoring	5/16/2003	86
0580	Law Enforcement BIA Fort Berthold	" Bldg 221	Mandaree ND 58757	Mandaree	BIA Fort Berthold Agency	PO Box 370	Mandaree ND 58757	Monitoring	5/16/2003	
18	Mapleton Coop Oil Company	County Road 11	Mapleton ND 58059	Mapleton	Gordys Inc	15556 SE 37th Street	Casselton ND 58012	Site Cleanup Completed	7/7/1990	
960	Randys Repair	1st Avenue and McKinley	Marion ND 58466	Marion	Brad Rodin	Box 104	Marion ND 58466	Site Cleanup Completed	11/14/2007	
163	Larrys Service	26 Main	Marion ND 58466	Marion	Larry Alber	Bryant Street	Marion ND 58466	Site Cleanup Completed	11/14/2007	
51	Burlington Northern Railroad	Marmarth	Marmarth ND 58643	Marmarth	Burlington Northern and Santa Fe Railroad Company	511 2nd Avenue SE	Dilworth MN 56529	Site Cleanup Completed	1/5/1993	52
115	Ron's Conoco	Highway 83	Max ND 58759	Max	Max Farm Services	PO Box 8	Max ND 58759	Site Cleanup Completed	11/3/1992	9:
7	Max Public School	Highway 83 North	Max ND 58759	Max	Max Public School	North Highway 83	Max ND 58759	Site Cleanup Completed	7/22/1997	60
61	Mayport Oil Co	Hwy 200	Mayville ND 58257	Mayville	Goose River Bank	PO Box 806	Mayville ND 58257	Site Cleanup Completed	9/9/1992	
0	Mayport Gas	217 S E 3rd Street	Mayville ND 58257	Mayville	Mayport Farmers Co-Op	PO Box 338	Portland ND 58274	Site Cleanup Completed	10/2/1990	
00	Mayville Standard	44 NW 1st Street	Mayville ND 58257	Mayville	Lorraine Von Ruden	44 NW 1st	Mayville ND 58257	Site Cleanup Completed	6/7/1994	
99	Mayville State University	330 3rd Street NE	Mayville ND 58257	Mayville	Mayville State University City of Mayville	330 NE 3rd Street	Mayville ND 58257	Site Cleanup Completed Site Cleanup Completed	3/3/1998	
81 39	City Of Mayville Schaeffer Service	134 1st Street SW 101 Avenue B East	Mayville ND 58257 McClusky ND 58463	Mayville McClusky	Reule Oil Company	134 SW 1st Street Box 7	Mayville ND 58257 McClusky ND 58463	Site Cleanup Completed	6/10/1999 5/25/1990	
39 64	Farmers Union Oil Company	202 East Avenue A	McClusky ND 58463	McClusky	Farmers Union Oil Company	PO Box 70	Wing ND 58494	Site Cleanup Completed	8/9/1990	
73	Dave's Amoco	Highway 200	McClusky ND 58463	McClusky	Bruce Place	121 Ave A East	McClusky ND 58463	Site Cleanup Completed	6/14/2005	
73	Dave's Amoco		•	•			Wicoldsky ND 30403	One oleanap completed		
43	Medora Convenience	1001 Pacific Avenue	Medora ND 58645	Medora	Donovan Obriaen / Robin Griffin	PO Box 495	Medora ND 58645	Site Investigation Continuing	6/29/2000	
93	Eds Service	Box 79	Mercer ND 58559	Mercer	Edward Schumann	Box 179	Mercer ND 58559	Site Investigation Continuing	10/17/2002	
35	Grand Forks Air Force Base	MLF H-24	Michigan ND 58259	Michigan	Grand Forks Air Force Base	319 CES/CEVC	Grand Forks ND 58205	Site Cleanup Completed	9/26/1994	
7	Jeffs Standard	Hwy 2 Frontage road	Michigan ND 58259	Michigan	Anderson Oil Company	Box 206	Michigan ND 58259	Site Cleanup Completed	6/1/1989	
2	Farmers Union Oil Company	504 Main Street	Milnor ND 58060	Milnor	Farmers Union Oil Company	715 Main	Lisbon ND 58054	Site Cleanup Completed	3/17/1999	
)4	Milton Service	Oakland Avenue and 3rd street	Milton ND 58260	Milton	Milton Service Inc	PO Box 2011	Milton ND 58260	Site Cleanup Completed	10/30/1996	7
73	Gradys Auto Service	Hwy 281 North	Minnewaukan ND 58351	Minnewaukan	George Ackre & Mason Helberg	Box 685	Cando ND 58324	Site Cleanup Completed	11/4/1993	3
16	Dale Halvorson	Main Street	Minnewaukan ND 58351	Minnewaukan	Dale Halvorson	PO Box 86	Minnewaukan ND 58351	Site Cleanup Completed	10/28/1998	7
15	Burlington Northern Railroad	;)	Minot ND 58701	Minot	BNSF Railway Co.	300 1st St SW	Mandan ND 58554	Site Cleanup Completed	11/1/1990	
13	Bills Conoco	1738 South Broadway	Minot ND 58701	Minot	Murphy Motors - Pat Murphy	1801 W 2nd Avenue	Williston ND 58801	Site Cleanup Completed	7/15/1989	
57	V A Hospital	1500 9thAve N W	Minot ND 58701	Minot	Veterans Administration	810 Northwest Vermont Avenue	Washington DC 20420	Site Cleanup Completed	9/15/1994	
2	Parkway Properties	400 10th Street SE	Minot ND 58701	Minot	Parkway Properties	400 SE 10th Street	Minot ND 58701	Site Cleanup Completed	8/18/1993	
	· aay · · oponioo				BP Amoco Maintenance Department Twin Cities			The second secon		
48	Amoco SS 8643	300 SE 5th Street	Minot ND 58701	Minot	Termin	2299 W County Road C	Roseville MN 55113	Site Cleanup Completed	5/6/1993	
19	Peterson Excavating	1045 30th Street NW	Minot ND 58701	Minot	Peterson Excavating	PO Box 897	Minot ND 58701	Site Cleanup Completed	6/26/1992	
5	Verendrye Electric Cooperative	RR 5 Box 4	Minot ND 58701	Minot	Verendrye Electric Cooperative	615 Highway 52 West	Velva ND 58790	Site Cleanup Completed	10/5/1990	
50	Schatz Crossroads Truck Stop	1305 20th Avenue S E	Minot ND 58701	Minot	Westlie Motor Corporation	500 South Broadway	Minot ND 58702	Site Cleanup Completed	1/19/1990	
85	Campus Texaco	815 North Broadway	Minot ND 58701	Minot	Paul Damberger	21 SE 2nd Avenue	Minot ND 58701	Site Cleanup Completed	5/7/1993	
67	M and H Gas	25 East Burdick Expressway	Minot ND 58701	Minot	Miller and Holmes Inc.	2311 Oneil Road	Hudson WI 54016	Site Cleanup Completed	9/17/1993	
24	Amoco SS 8523	1514 sw 2nd Avenue	Minot ND 58701	Minot	HMMLLC	1514 SW 2nd Ave	Minot ND 58702	Site Investigation Continuing	8/19/1994	
95	Gateway Savings and Loan	10115 South Broadway	Minot ND 58701	Minot	Omega Development Corporation	Bridgeport Office Park	Tulsa OK 74136	Site Cleanup Completed	8/14/1991	
1	Food Services of America	107 West Main Street	Minot ND 58701	Minot	Food Services of America	PO Box 3547	Seattle WA 98124	Site Cleanup Completed	6/24/1989	
76	A J Automotive	1100 North Broadway	Minot ND 58701	Minot	A J Enterprises	1100 North Broadway	Minot ND 58701	Site Cleanup Completed	12/10/1988	- 2
36	Krebsbachs Inc	1610 South Broadway	Minot ND 58702	Minot	Krebsbachs Inc	1610 South Broadway	Minot ND 58702	Site Cleanup Completed	5/9/1990	
66	Krebsbachs Inc	1610 South Broadway	Minot ND 58702	Minot	Krebsbachs Inc	1610 South Broadway	Minot ND 58702	Site Cleanup Completed	11/27/1991	
18	Jundts Full Service	1303 South Broadway	Minot ND 58701	Minot	Leo C Jundt	1101 SW 18 1/2 Avenue	Minot ND 58701	Site Cleanup Completed	10/10/1990	2
28	North Dakota Concrete Products	5th Avenue & 14th Street	Minot ND 58701	Minot	North Dakota Concrete Products	Box 815	Bismarck ND 58502	Site Cleanup Completed	9/22/1989	3
17	Minot Vocational Adjustment Worksho	1303 Valley Street	Minot ND 58701	Minot	Minot Vocational Adjustment Workshop	1303 Valley Street	Minot ND 58701	Site Cleanup Completed	5/7/1994	3
22	Minot Laundry and Cleaners Inc.	200 1st St Southwest	Minot ND 58701	Minot	Minot Laundry and Cleaners Inc	200 SW 1st Street	Minot ND 58701	Site Cleanup Completed	7/17/1993	(
75	B and F Warehouse	;)	Minot ND 58701	Minot	Thomas Boe	PO Box 285	Velva ND 58790	Site Cleanup Completed	7/21/1994	
23	Amoco SS 8642	1340 South Broadway	Minot ND 58701	Minot	L & B Zavalney Inc.	PO Box 309	Minot ND 58702	Site Cleanup Completed	5/11/1989	
24	Cenex General Store South	205 SE 20th Avenue	Minot ND 58701	Minot	Farmers Union Oil Company	Drawer F	Minot ND 58701	Site Cleanup Completed	6/7/1993	
3	Minot International Airport	2400 North Broadway	Minot ND 58701	Minot	Continental Airlines	2400 North Broadway	Minot ND 58701	Site Cleanup Completed	1/27/1993	
2	O K Tire Store	1500 20th Avenue SE	Minot ND 58702	Minot	OK Tire Store of Williston ND	PO Box 1361	Williston ND 58801	Site Cleanup Completed	7/13/1990	
	Degelman Industries Inc	County Road 10 A	Minot ND 58702	Minot	Degelman Industries Inc	County Road 10A Box 490	Minot ND 58702	Site Cleanup Completed	9/17/1992	
7	Kwik Stop North	1205North Broadway	Minot ND 58701	Minot	Madsen Walsh Stores Inc	1105 SW 16th Street	Minot ND 58701	Site Cleanup Completed	4/25/1995	
46	Superpumper 21	2005 North Broadway	Minot ND 58701	Minot	Superpumper Inc	100 27th Street NE	Minot ND 58701	Site Cleanup Completed	9/18/1992	
)	Mini Mart 673	810 North Broadway	Minot ND 58701	Minot	Loaf 'n Jug\Mini Mart Inc	442 Keeler Parkway	Pueblo CO 81001	Site Investigation Continuing	1/6/2006	
34	Flying J Convenience Store	1515 Southwest 2nd Avenue SW	Minot ND 58701	Minot	C F J Properties Attn Environmental Coordinator	333 West Center Street	North Salt Lake UT 84054	Site Investigation Continuing	5/12/1998	
	Minot Farmers Elevator	PO Box 1748	Minot ND 58702	Minot	Minot Farmers Elevator	115 NE 1st Avenue	Minot ND 58702	Site Cleanup Completed	11/3/2004	
	WILLIOT I GITTICIS EICVALOI									
22	Cenex General Store South	205 SE 20th Avenue	Minot ND 58702	Minot	Farmers Union Oil Company Farmers Union Oil Company	Drawer F	Minot ND 58701	Site Cleanup Completed	5/31/1991	5

acility	I Site Name	Location A	ddress	Location City	Owner Name	Owner	Address	Status	Status Date	Event ID
acility		Location A	uuiess	City	Owner Name	Owner	Audiess	Status	Date	ID.
1395	Alan Kurth Olds-Nisson	1310 E Burdick	Minot ND 58701	Minot	Alan Kurth Olds Nissan	1310 East Burdick Expressway	Minot ND 58702	Site Cleanup Completed	11/13/1998	
173	Minot City Shop	1025 SE 31st ST	Minot ND 58701	Minot	City of Minot	515 2nd Ave SW	Minot ND 58701	Site Cleanup Completed	6/30/1997	602
180	Farstad Oil Inc	100 NE 27th	Minot ND 58701	Minot	Superpumper Inc	100 27th Street NE	Minot ND 58701	Site Cleanup Completed	10/28/1998	603
1171	Morellis Distributing Inc	6000 SE 8th Street	Minot ND 58701 Minot ND 58701	Minot	Morelli Distributing Inc	PO Box 1517	Minot ND 58701	Site Cleanup Completed	10/15/1993	653
1790	Mini Mart 670	1512 4th Avenue NW 409 S E 4th Avenue	Minot ND 58701 Minot ND 58701	Minot	Loaf 'n Jug\Mini Mart Inc	442 Keeler Parkway	Pueblo CO 81001	Site Cleanup Completed	6/30/1999	
1791	Mini Mart 671 Bills Conoco	1738 South Broadway	Minot ND 58701	Minot Minot	Loaf 'n Jug\Mini Mart Inc Murphy Motors - Pat Murphy	442 Keeler Parkway 1801 W 2nd Avenue	Pueblo CO 81001	Site Cleanup Completed Site Cleanup Completed	9/26/1996	675
1813 629	Rent a Wreck	529 Burdick Expressway	Minot ND 58701	Minot	Joe Mitzel	731 SW 19th Avenue	Williston ND 58801 Minot ND 58701	Site Cleanup Completed	9/4/1997 10/3/1997	676 747
1176	Harris Equipment	Highway 83 and County Rd 10	Minot ND 58701	Minot	Harris Equipment Inc	Route 1 Box 62C	Minot ND 58701	Site Cleanup Completed	5/17/1996	760
1178	Magic City Implement	1915 2 and 52 bypass east	Minot ND 58701	Minot	Magic City Implement	PO Box 105	Minot ND 58702	Site Cleanup Completed	11/4/1998	
1033	Holiday Station Store #110	700 N Broadway	Minot ND 58702	Minot	Cass Oil Company	4567 American Blvd W	Bloomington MN 55437	Site Cleanup Completed	4/8/2000	833
1215	Gavin Yard	East of City	Minot ND 58701	Minot	BNSF Railway Co.	300 1st St SW	Mandan ND 58554	Site Investigation Continuing	3/1/2007	848
6473	Flexi Coil	1 NE 34th Ave	Minot ND 58701	Minot	CNH America LLC (Flexicoil Inc)	PO Box 3159	Minot ND 58702	Site Cleanup Completed	7/18/2006	885
624	Chugs Riverside Sinclair	2230 East Burdick Expressway	Minot ND 58701	Minot	Adolph Jundt	504 15 1/2 Ave SW	Minot ND 58701	Monitoring	4/1/2008	922
1117	Behms Truck Stop	3800 Hwy 2 & 52 West	Minot ND 58701	Minot	Behm Enterprises Inc	3800 Hwy 2 & 52 West	Minot ND 58701	Site Cleanup Completed	9/21/2002	926
1467	M and H Gas	25 East Burdick Expressway	Minot ND 58701	Minot	Miller and Holmes Inc.	2311 Oneil Road	Hudson WI 54016	General Correspondence	9/21/2009	931
1750	Westlie Crossroads Truck Center	1401 20th Avenue SE	Minot ND 58702	Minot	Westlie Motor Corporation	500 South Broadway	Minot ND 58702	Site Cleanup Completed	5/16/2009	937
1559	Minot Air Force Base	320 Pease Keeper Place	Minot AFB ND 58705	Minot AFB	5 BW/CC	320 Peacekeeper Place	Minot AFB ND 58705	Site Cleanup Completed	7/29/1999	832
207	Farmers Union Oil Coop	422 2nd Street	Minto ND 58261	Minto	Farmers Union Oil Company	PO Box 355	Minto ND 58261	Site Cleanup Completed	7/15/1997	604
1189	Long Lake Natl. Wildlife Refuge	RR 1 Box 23	Moffit ND 58560	Moffit	U S Fish and Wildlife Service	12000 353 Street SW	Moffit ND 58560	Site Cleanup Completed	3/31/1994	95
997	Farmers Union Oil Company	115 NW 1st Avenue	Mohall ND 58761	Mohall	Farmers Union Oil Company	115 NW 1st Avenue	Mohall ND 58761	Site Cleanup Completed	7/8/1994	11
2679	Renville Corner	Mohall	Mohall ND 58761	Mohall	Renville Township	RR 2 Box 29	Mohall ND 58761	Site Cleanup Completed	7/18/1992	244
2269	Mohall Airport	Box 426	Mohall ND 58761	Mohall	Steven Hett	Box 426	Mohall ND 58761	Site Cleanup Completed	8/12/1993	525
2568	Jon Liechty Farm	RR 1 Box 50	Montpelier ND 58472	Montpelier	Jon Liechty Farm	RR 1 Box 50	Montpelier ND 58472	Site Cleanup Completed	10/25/1990	198
2636	Mott Amoco Service	104 Brown Avenue	Mott ND 58646	Mott	Fitterer Oil Company Inc	525 Main	New England ND 58647	Site Cleanup Completed	8/23/1996	530
424	Farmers Union Oil Company	Hwy 3 South	Napoleon ND 58561	Napoleon	Farmers Union Oil Company	PO Box 300	Napoleon ND 58561	Site Cleanup Completed	10/11/1989	196
424	Farmers Union Oil Company	Hwy 3 South	Napoleon ND 58561	Napoleon	Farmers Union Oil Company	PO Box 300	Napoleon ND 58561	Site Cleanup Completed	6/9/1990	200
3520	Baumgartner Standard Station	122 Main Street	Napoleon ND 58561	Napoleon	David Baumgartner	122 Main Street	Napoleon ND 58561	Site Cleanup Completed	4/4/1996	362
4534	City of Napoleon	Box 31	Napoleon ND 58561	Napoleon	City of Napoleon	Box 31	Napoleon ND 58561	Site Cleanup Completed	11/13/1992	416
1044	Roehls Service	Main Avenue	New Leipzig ND 58562	New Leipzig	Roehls Service	Main Avenue	New Leipzig ND 58562	Site Cleanup Completed	11/14/1990	258
129	Baesler Oil Company	PO Box 4	New Leipzig ND 58562	New Leipzig	Richard Baesler	39 Main Avenue	New Leipzig ND 58562	Site Cleanup Completed	1/22/1998	314
129	Baesler Oil Company	PO Box 4	New Leipzig ND 58562	New Leipzig	Richard Baesler	39 Main Avenue	New Leipzig ND 58562	Site Cleanup Completed	3/4/1995	446
2996	Stop-N-Shop	25 1st Street South	New Rockford ND 58356	New Rockford	Cheryl and Charles Guthrie	828 2nd Ave N	New Rockford ND 58356	Site Cleanup Completed	9/30/1997	702
4905	Micks 281 Service	206 S 1st Street	New Rockford ND 58356	New Rockford		206 S 1st Street	New Rockford ND 58356	Site Cleanup Completed	8/12/1998	719
2270	Farmers Union Oil Company	416 North 8th Street	New Salem ND 58563	New Salem	Farmers Union Oil Company	416 N 8th Street	New Salem ND 58563	Site Cleanup Completed	2/24/1992	
381	General Store	605 E Main	New Town ND 58763	New Town	Farmers Union Oil Company	307 Main Street	New Town ND 58763	Site Cleanup Completed	5/8/1996	181
2835	Kum & Go store # 835	Main Street	New Town ND 58763	New Town	Kum & Go LC	6400 Westown Parkway	West Des Moines IA 50266	Site Cleanup Completed	2/28/2003	700
1089	Amerada Hess Corporation	Fryberg District yard	Newburg ND 58762	Newburg	Amerada Hess Corporation	PO Box 1486	Williston ND 58802	Site Cleanup Completed	8/23/1990	90
3587	Chets Super Service	Box 128	Noonan ND 58765	Noonan	Nygaard Oil	Box 128	Noonan ND 58765	Site Cleanup Completed	5/18/1999	146
1912	US West Business Resources	103 6th Street South	Oakes ND 58474	Oakes	Qwest	301 West 65th St Room 100	Richfield MN 55423	Site Cleanup Completed	6/11/1992	315
126	Ampride	617 Main Avenue	Oakes ND 58474	Oakes	Farmland Coop Inc	617 Main	Oakes ND 58474	Site Cleanup Completed	8/27/1998	601
3594	Circle R Inc	305 North 7th Street	Oakes ND 58474	Oakes	Craig Rhyan	North Hwy 1	Oakes ND 58474	Site Cleanup Completed	7/26/1997	736
4929	Standard Oil Station	Briggs and Park	Park River ND 58270	Park River	Ehlin Limited Partnership	1504 Cedar Street	Alexandria MN 56308	Site Cleanup Completed	7/14/1995	426
1876	Owen Inc	Park River	Park River ND 58270	Park River	Owen Inc	Park River	Park River ND 58270	Site Cleanup Completed	9/13/1994	469
1821	Chucks Conoco	16 East Central Ave	Parshall ND 58770	Parshall	Charles Foote	16 East Central Avenue	Parshall ND 58770	Site Cleanup Completed	7/30/2003	857
1631	MAFB MLF-F8	S16 T151N R88W	Parshall ND 58770	Parshall	5 BW/CC	320 Peacekeeper Place	Minot AFB ND 58705	Site Cleanup Completed	12/7/1999	866
1648	MAFB MLF-H5	S23 T151N R89W	Parshall ND 58770	Parshall	5 BW/CC	320 Peacekeeper Place	Minot AFB ND 58705	Site Cleanup Completed	12/7/1999	867
4320	Motor Coach Industries Inc	552 West Stutsman Avenue West	Pembina ND 58271	Pembina	Motor Coach Industries Inc	552 West Stutsman Ave	Pembina ND 58271	Site Cleanup Completed	10/24/1994	185
2534	Art Barron Farm	Pembina	Pembina ND 58271	Pembina	Art Barron	152 W Moorhead	Pembina ND 58271	Site Cleanup Completed	10/26/1991	309
2787	Trading Post	663 West Stutsman Street	Pembina ND 58271	Pembina	Ammex Tax & Duty Free Shops West Inc	6100 Hollywood Blvd 7th Floor	Pembroke Pines FL 33024	Site Cleanup Completed	4/8/2005	880
476	Farmers Union Oil Company	Box 42	Pettibone ND 58475	Pettibone	Farmers Union Oil Company	Box 97	Pettibone ND 58475	Site Cleanup Completed	9/5/1995	
673	Scotts Pick City Conoco	Hwy 200	Pick City ND 58545	Pick City	Scotts Bait and Tackle	71 Main Road East	Pick City ND 58545	Site Cleanup Completed	5/8/1996	
1810		RR 2 Box 1	Pingree ND 58476	Pingree	Farmers Home Administration	PO Box 1737	Bismarck ND 58502	Site Cleanup Completed	4/15/1994	
3534	Ammex Tax & Duty Free Shops	Highway 52	Portal ND 58772	Portal	Ammex Tax & Duty Free Shops	1400 A Street	Blaine WA 98230	Site Cleanup Completed	9/3/1996	86
4613	Fast Eddies	PO Box 269	Portal ND 58772	Portal	Rpmmoe Rudland	PO Box 100	Portal ND 58772	Site Investigation Continuing	8/17/2001	
5	Farmers Union Oil Company	516 Park Avenue	Portland ND 58274	Portland	Farmers Union Oil Company	516 East Park Avenue	Portland ND 58274	Site Cleanup Completed	9/29/1994	
9995	Vaage Oil Company	Garnes Street	Powers Lake ND 58773	Powers Lake	Vaage Oil Company	Garnes Street	Powers Lake ND 58773	Site Cleanup Completed	5/17/2000	
3595	Ralphs Standard Service	508 Railroad Avenue	Ray ND 58849	Ray	Ralph Brown	508 Railroad Avenue	Ray ND 58849	Site Cleanup Completed	8/5/1993	8
0500	Olala Off Cala and Lavar Olara	DO Boy E26	Pay ND 50040	Davi	John Wowayah	124 Boilroad Avenue	Dev. ND 500.40	Sito Cloopup Completed	4/4/4001	010
3528 4394	Ole's Off Sale and Lenas Sinclair Farmers Union Oil Company	PO Box 526 Former	Ray ND 58849 Ray ND 58849	Ray Ray	John Weyrauch D C Ware	124 Railroad Avenue Box 364	Ray ND 58849 Ray ND 58849	Site Cleanup Completed Site Cleanup Completed	4/1/1991 7/24/1990	

acility	I Site Name	Location A	ddress	Location City	Owner Name	Owne	r Address	Status	Status Date	Event ID
4925	Big G's Garage	Hwy 2	Ray ND 58849	Ray	Glen K Severson	104 Railroad Avenue Hwy 2	Ray ND 58849	Site Cleanup Completed	6/5/1999	722
3123	Marlof Dakota Farms Cheese	Regent	Regent ND 58650	Regent	Marlof Dakota Farms Cheese Inc	PO Box 698	Sturgis SD 57785	Site Cleanup Completed	4/13/1994	394
3844	Burlington Northern Railroad	;)	Richardton ND 58652	Richardton	Burlington Northern and Santa Fe Railroad Company	511 2nd Avenue SE	Dilworth MN 56529	Site Cleanup Completed	1/5/1993	105
1837	•	Main	Richardton ND 58652	Richardton	Stark County	Box 130	Dickinson ND 58601	Site Cleanup Completed	4/9/1992	125
433	Cenex C Store West	Intersection Hwy 8 & I-94	Richardton ND 58652	Richardton	Cenex Oil Company	PO Box 339	Richardton ND 58652	Site Cleanup Completed	10/20/1995	
41	Riverdale Townsite	Dakota Avenue	Riverdale ND 58565	Riverdale	Corps of Engineers	Riverdale	Riverdale ND 58565	Site Cleanup Completed	3/18/1992	263
2475	The Honey Hole	Hwy 200	Riverdale ND 58565	Riverdale	Richard Longtin	PO Box 721	Riverdale ND 58565	Site Cleanup Completed	6/8/1993	354
2189	Garrison Dam National Fish Hatchery	Fish Hatchery Road	Riverdale ND 58565	Riverdale	Garrison Dam National Fish Hatchery	Riverdale	Riverdale ND 58565	Site Cleanup Completed	11/11/1993	420
5180	Dels Service Station	Robinson	Robinson ND 58478	Robinson	Larry Jasper	802 E Turnpike Avenue	Bismarck ND 58501	Site Cleanup Completed	5/22/1991	497
3622	Janets Tavern	Main Street	Robinson ND 58478	Robinson	Dale Schell	1461 40th Avenue S E	Robinson ND 58478	Site Cleanup Completed	4/1/1999	711
3071	Towner County	;)	Rocklake ND 58365	Rocklake	Towner County	PO Box 603	Cando ND 58324	Site Cleanup Completed	2/13/1990	307
3005	Farmers Union Oil Company	Main Street	Rolette ND 58366	Rolette	Farmers Union Oil Company	PO Box 188	Rolette ND 58366	Site Cleanup Completed	7/29/1992	491
878	, ,	Hwy 66	Rolette ND 58366	Rolette	JOC Inc.	PO Box 68	Rolette ND 58366	Site Cleanup Completed	9/18/1991	555
2553		19 Main Avenue West	Rolla ND 58367	Rolla	Rolla Oil Company	PO Box 818	Rolla ND 58367	Site Cleanup Completed	5/9/1990	490
960	Farmers Union Oil Company	Corner hwy 30 and 281	Rolla ND 58367	Rolla	Farmers Union Oil Company	Box 728	Rolla ND 58367	Site Cleanup Completed	5/23/1990	645
1250	Anderson Equipment	PO Box 85	Ross ND 58776	Ross	Colorodo Tubulars / Aztec Pipe (CTAP)	Box 145	Ross ND 58776	Site Cleanup Completed	2/5/1999	699
4572		215 Highway 2 SW	Rugby ND 58368	Rugby	Hub of America	215 Hwy 2 SW	Rugby ND 58368	Site Cleanup Completed	1/6/2009	924
583		Main Street	Rutland ND 58067	Rutland	Kulzer Farm Supply Inc	Main Street	Rutland ND 58067	Site Cleanup Completed	7/1/1989	743
2647	Concrete Sectional Culvert Co	Hwy 57 S	Saint Michael ND 58370	Saint Michael	North Dakota Concrete Products	Box 815	Bismarck ND 58502	Site Cleanup Completed	5/16/1990	854
1398	San Haven State Hospital	San Haven	San Haven ND 58371	San Haven	State of North Dakota	600 East Boulevard Avenue	Bismarck ND 58502	Site Cleanup Completed	6/26/1996	421
1973		Main Street	Sanborn ND 58480	Sanborn	Ellisons Enterprises Inc	Box 66	Sanborn ND 58480	Site Cleanup Completed	8/17/1991	237
542		2nd Avenue and Front Street	Sanborn ND 58480	Sanborn	Terry and Lynette Didier	PO Box 176	Sanborn ND 58480	Site Cleanup Completed	3/23/1999	730
3592	Sawyer Grocery	104 1st Street West	Sawyer ND 58781	Sawyer	Sawyer Grocery	104 West 1st Street	Sawyer ND 58781	Site Cleanup Completed	10/10/1998	
3850	•	Scranton	Scranton ND 58653	Scranton	Burlington Northern and Santa Fe Railroad Company		Dilworth MN 56529	Site Cleanup Completed	3/30/1993	546
4956	. 3	PO Box 145	Sherwood ND 58782	Sherwood	Leroy Jones	PO Box 145	Sherwood ND 58782	Site Cleanup Completed	4/15/1993	
423		Main Street	Sherwood ND 58782	Sherwood	Johnson Oil	Box 39	Sherwood ND 58782	Site Cleanup Completed	8/6/1991	504
998		41 2nd Avenue West	Sherwood ND 58782	Sherwood	Farmers Union Oil Company	115 NW 1st Avenue	Mohall ND 58761	Site Cleanup Completed	8/21/1999	
1805		Main Street	Solen ND 58570	Solen	Simon Hoffman	100 Main Street	Solen ND 58570	Site Cleanup Completed	7/30/1996	838
6309		4th Street & 6th Avenue SE	Stanley ND 58784	Stanley	John J Boyd Jr	PO Box 627	Stanley ND 58784	Site Cleanup Completed	5/13/1997	256
5384	Stanley Airport Authority	PO Box 328	Stanley ND 58784	Stanley	Stanley Airport Authority	PO Box 328	Stanley ND 58784	Site Cleanup Completed	10/22/1991	376
5259		Southwest of Stanley	Stanley ND 58784	Stanley	Stanley Airport Authority	Box 328	Stanley ND 58784	Site Cleanup Completed	10/22/1991	723
6359	Auto Service (former)	West Street and Harmon Avenue	Stanton ND 58571	Stanton	Geo M Stroup	214 2nd Avenue	Hazen ND 58545	Site Cleanup Completed	8/12/1996	85
3642		202 Broadway	Steele ND 58482	Steele	Pepple Machine Company	PO Box 320	Steele ND 58482	Site Cleanup Completed	10/6/1992	
300		I-94 and Hwy 3	Steele ND 58482	Steele	Cenex Of Steele	PO Box 23	Steele ND 58482	Site Cleanup Completed	4/9/1993	272
963	Farmers Union Oil Company	Highway 83	Sterling ND 58572	Sterling	Farmers Union Oil Company	1401 Hwy 83 NE	Sterling ND 58572	Site Cleanup Completed	3/29/1993	
2545		508 2nd Street South East	Surrey ND 58785	Surrey	Robert Aschenbrenner	PO Box 37	Surrey ND 58785	Site Cleanup Completed	8/20/1993	93
456	Farmers Oil Co	PO Box 68	Sutton ND 58484	Sutton	David Rickford	PO Box 68	Sutton ND 58484	Site Cleanup Completed	11/14/1998	626
3203	Tonys Truckstop and Moms Café	Sykston	Sykeston ND 58486	Sykeston	Beth L Roth	RR 1 Box 2	Sykeston ND 58486	Site Cleanup Completed	12/11/1996	485
4000	HO Wash Ossessia stiess	61 Central Avenue Carrington	Hillsboro ND 58045	Hillsboro	Qwest	301 West 65th St Room 100	Richfield MN 55423	Site Cleanup Completed	0404004	2
1900 662		11 First Main	Taylor ND 58656	Taylor	Gas Tank Inc	PO Box D	Dickinson ND 58602	Site Cleanup Completed	6/10/1994 12/1/1999	813
1897	U S West Communications	Pacific Avenue	Thompson ND 58278	Thompson	Qwest	301 West 65th St Room 100	Richfield MN 55423	Site Cleanup Completed	9/1/1993	771
		2nd Street North	Tioga ND 58852	Tioga	Semenko Enterprises Inc.	1720 2nd Avenue West	Williston ND 58801	Site Cleanup Completed	10/1/1996	773
		Tower City	Tower City ND 58071	Tower City	Conservation Development Coop	RR 2 Box 23		Site Cleanup Completed	7/1/1992	
1058 3625	Tower Fuel Stop	I-94 Exit 74	Tower City ND 58071	Tower City Tower City	Richman Anderson Inc	I-94 Exit 74	Tower City ND 58071 Tower City ND 58071	Site Cleanup Completed	10/27/1993	521
	Winger Cheese	102 1st Street SE	Towner ND 58788	Towner	James Winger Winger Cheese	102 1st Street SE	Towner ND 58788	Site Cleanup Completed	7/1/1992	
		37th Avenue Southwest	Towner ND 58788	Towner	Peter Bosch	2939 Tatenham Avenue	Boise ID 83704	Site Cleanup Completed	7/27/1991	
3692	Eight Mile School	Box 239	Mc Kenzie ND 58553	Mc Kenzie	Eight Mile School District 6	Highway 1804	Trenton ND 58853	Site Cleanup Completed	11/19/1997	
1968		R R 1 Box 4	Tuttle ND 58488	Tuttle	Truman Felch	RR 1 Box 4	Tuttle ND 58488	Site Cleanup Completed	9/29/1998	584
		RR 1 Box 65 Bldg 318	Halliday ND 58636	Halliday	BIA Fort Berthold Agency	PO Box 370	Mandaree ND 58757	Closure Letter	5/15/2000	
10552	Twins Buttes Road	;)	Twin Buttes ND 58636	Twin Buttes	BIA Fort Berthold Agency	PO Box 370	Mandaree ND 58757	Closure Letter	5/15/2000	
1945	Coal Creek Substation	PO Box 108	Underwood ND 58576	Underwood	United Power Association	PO Box 800	Elk River MN 55330	Site Cleanup Completed	10/15/1993	
284	Frontier Gas and Grocery	Hwy 83	Underwood ND 58576	Underwood	Schawrz Oil and Equipment Inc	PO Box 2715	Bismarck ND 58502	Site Cleanup Completed	8/5/1999	798
2591	J Clark Salyer National Wildlife Refuge	PO Box 66	Upham ND 58789	Upham	U S Fish and Wildlife Service	PO Box 66	Upham ND 58789	Site Cleanup Completed	12/14/1994	303
5403	,	215 ne 12th Avenue	Valley City ND 58072	Valley City	TRI WG Inc	215 NE 12th Avenue	Valley City ND 58072	Site Cleanup Completed	10/23/1991	4
660	<u> </u>	I-94 and 8th ave s w	Valley City ND 58072	Valley City	Cenex Petro Serve	1321 Center Avenue	Moorhead MN 56561	Site Cleanup Completed	9/5/1991	13
3307	Morton Buildings Inc	930 7th Street Southwest	Valley City ND 58072	Valley City	Morton Buildings Inc 13	930 SE 7th Street	Valley City ND 58072	Site Cleanup Completed	11/1/1991	108

cility I	Site Name	Location A	Address	Location City	Owner Name	Owner A	Address	Status	Status Date	E
5056	Burlington Northern Railroad	724 West 2nd Street	Valley City ND 58072	Valley City	Burlington Northern and Santa Fe Railroad Co	impany 511 2nd Avenue SE	Dilworth MN 56529	Site Cleanup Completed	5/15/1991	1
	Cenex Convenience	634 West Main	Valley City ND 58072	Valley City	Dakota Plains Cooperative	151 NW 9th Avenue	Valley City ND 58072	Site Cleanup Completed	5/24/1989	
	Cenex Convenience	634 West Main	Valley City ND 58072	Valley City	Dakota Plains Cooperative	151 NW 9th Avenue	Valley City ND 58072	Site Cleanup Completed	1/29/2002	
	Homan Feed and Seed	416 West Main	Valley City ND 58072	Valley City	Homan Feed and Seed	739 NW 2nd Street	Valley City ND 58072	Site Cleanup Completed	8/21/1998	
	Herbs Exxon	249 2nd Avenue N E	Valley City ND 58072	Valley City	Homan Feed and Seed	739 NW 2nd Street	Valley City ND 58072	Site Cleanup Completed	3/7/2002	
933	Stop N Go 439	640 Southwest 15th Avenue	Valley City ND 58072	Valley City	S N Go Stores Inc	2701 South University	Fargo ND 58103	Site Cleanup Completed	6/13/1996	;
831	Valley City State University garage	734 Southwest Avenue	Valley City ND 58072	Valley City	Valley City State University	101 College Street	Valley City ND 58072	Site Cleanup Completed	10/26/1993	3
809	Thrift-E-Shop	141 NE 2nd Street	Valley City ND 58072	Valley City	Thrift-E-Shop	141 NE 2nd Street	Valley City ND 58072	Site Cleanup Completed	1/23/1996	à
841	City of Valley City	Street Department	Valley City ND 58072	Valley City	City of Valley City	PO Box 390	Valley City ND 58072	Site Cleanup Completed	10/25/1990	)
851	Barnes County Highway Department	115 10th Avenue NW	Valley City ND 58072	Valley City	Barnes County Highway Department	1525 12th Street NW	Valley City ND 58072	Site Cleanup Completed	5/24/1994	4
		11696 River Road	Valley City ND 58072		Peavey Company	PO Box 963		Site Cleanup Completed	3/8/1993	
	Peavey North Valley Elevator			Valley City			Valley City ND 58072	· · ·		
	Johns I 94 Amoco	I 94 and 8th ave sw	Valley City ND 58072	Valley City	Cenex Petro Serve	1321 Center Avenue	Moorhead MN 56561	Site Cleanup Completed	10/2/1990	
989	Super America 4711	807 W Main	Valley City ND 58072	Valley City	Dakota Plains Cooperative	151 9th Avenue NW	Valley City ND 58072	Site Cleanup Completed	1/30/1995	ذ
63	City of Valley City	Street Department	Valley City ND 58072	Valley City	City of Valley City	PO Box 390	Valley City ND 58072	Site Cleanup Completed	4/10/1992	2
987	Lafarge Dakota Inc	684 15th Avenue S W	Valley City ND 58072	Valley City	LaFarge North America	PO Box 757	Valley City ND 58072	Site Cleanup Completed	7/1/1999	j
31	Dans Standard	120 West Main	Valley City ND 58072	Valley City	Dans Standard	526 West Main Street	Valley City ND 58072	Site Cleanup Completed	10/14/1989	э_
	Tait Interstate Sinclair	1020 S 24th Avenue	Valley City ND 58072	Valley City	Tait Fuel and Oil Inc	1020 24th Avenue SW	Valley City ND 58072	Site Cleanup Completed	5/20/1998	
	Dans Standard	120 West Main	Valley City ND 58072		Dans Standard	526 West Main Street	• •	Site Cleanup Completed	10/26/1999	
				Valley City			Valley City ND 58072			
	Barnes County LGR Tower	493 NW 2nd Avenue	Valley City ND 58072	Valley City	Barnes County	493 NW 2nd Avenue	Valley City ND 58072	Site Cleanup Completed	12/1/1999	
	Consolidation Coal Company	;)	Velva ND 58790	Velva	Eugene Gackle	Box 196	Velva ND 58790	Site Cleanup Completed	9/27/1989	j
320	Mouse River Oil Company	103 West Central	Velva ND 58790	Velva	Eugene Gackle	Box 196	Velva ND 58790	Site Cleanup Completed	12/16/1990	)
609	Ervs Conoco	4 South Main Street	Velva ND 58790	Velva	Erv's Service	4 South Main Street	Velva ND 58790	Site Cleanup Completed	11/9/1994	1
	Erv's Service	4 South Main Street	Velva ND 58790	Velva	Farmers Union Oil Company	10 1st Ave East	Velva ND 58790	Site Investigation Continuing	3/25/2010	
	Wahpeton Standard	821 Dakota Ave	Wahpeton ND 58075	Wahpeton	Miller and Holmes Inc.	2311 Oneil Road	Hudson WI 54016	Site Cleanup Completed	1/11/1995	
		City Shop	Wahpeton ND 58075		City of Wahpeton	1900 N 4th Street		Site Cleanup Completed		
	City Of Wahpeton			Wahpeton	Miller and Holmes Inc.		Wahpeton ND 58074		1/15/1994	
9	Wahpeton Standard	821 Dakota Ave	Wahpeton ND 58075	Wahpeton	Miller and Holmes Inc.	2311 Oneil Road	Hudson WI 54016	Site Cleanup Completed	4/27/1995	,
780	Wahpeton Harry Stern Airport	11th Avenue South & 6th Street	Wahpeton ND 58075	Wahpeton	Wahpeton Harry Stern Airport	PO Box 775	Wahpeton ND 58075	Site Cleanup Completed	6/29/1995	5
25	Stamart	2903 Main Avenue	Wahpeton ND 58075	Wahpeton	Service Oil Inc	1718 E Main Ave	West Fargo ND 58078	Site Cleanup Completed	7/20/1989	Э
164	M and H Gas	701 Dakota Avenue	Wahpeton ND 58075	Wahpeton	Miller and Holmes Inc.	2311 Oneil Road	Hudson WI 54016	Site Cleanup Completed	10/11/1994	4
	Wahpeton Tire	715 Dakota Avenue	Wahpeton ND 58075	Wahpeton	Goodyear Tire	1144 East Market Street	Akron OH 44316	Site Cleanup Completed	3/3/1998	
	Stop n Go 411	902 North 16th Avenue	Wahpeton ND 58075	Wahpeton	S N Go Stores Inc	2701 South University	Fargo ND 58103	Site Cleanup Completed		
	-		·	•	Automatic Gas Distributors	-	•		8/30/1990	
108	General Store 756	96 Dakota Avenue	Wahpeton ND 58075	Wahpeton	Automatic Gas Distributors	8301 E Prentice 202	Englewood CO 80155	Site Cleanup Completed	11/17/1997	ì
46	Farmers Union Oil Co	2020 N 9th Street	Wahpeton ND 58074	Wahpeton	Farmers Union Oil of Southern Valley	PO Box 153	Fairmount ND 58030	Site Cleanup Completed	3/25/1998	3
39	Wahpeton Standard	821 Dakota Avenue	Wahpeton ND 58075	Wahpeton	Miller and Holmes Inc.	2311 Oneil Road	Hudson WI 54016	Site Cleanup Completed	5/8/1999	Э
290	Smith Motors Inc	101 North 11th	Wahpeton ND 58075	Wahpeton	Smith Motors Inc	101 11th Street North	Wahpeton ND 58075	Site Cleanup Completed	9/1/1993	3
	Dale Jones Residence	Former Jones Harware	Wahpeton ND 58075	Wahpeton	Dale Jones	18057 79 1/2 R. St. SE	Wahpeton ND 58075	Site Cleanup Completed	7/15/1999	
		Highway 13	Wahpeton ND 58074		Lillegard Inc	PO Box 1178	Wahpeton ND 58075	Site Cleanup Completed		
	Lillegard Inc Circle of Nations School	832 8th Street North	Wahpeton ND 58074	Wahpeton Wahpeton	BIA Sisseston Agency	331 South 2nd Ave	Minneapolis MN 55401	Petroleum	6/26/2001 1/28/1999	
,,,,,	Choic of Nations Control	002 011 011001 1101111	Transpotent No occir i	wanpeton	2 Closed con rigority	001 00001 2110 7110	Willing apons wild 50401	. 66.6	1/20/1000	Ì
	Wahpeton Fire Extinguisher	628 South Second Street	Wahpeton ND 58075	Wahpeton	Wahpeton Fire Extinguisher	628 South Second Street	Wahpeton ND 58075	Site Cleanup Completed	9/13/1993	
1	Walhalla Cooperative Oil Co	Highway 32 North	Walhalla ND 58282	Walhalla	Harvey Clark	North Hwy 32	Walhalla ND 58282	Site Cleanup Completed	2/6/1996	ŝ
839	Warwick Oil	Main Street and 1st Street	Warwick ND 58381	Warwick	Warwick Oil	PO Box 38	Warwick ND 58381	Site Cleanup Completed	4/25/1990	)
0563	Gannon Portable Welding Service	PO Box 92	Warwick ND 58381	Warwick	Kelly Gannon	PO Box 92	Warwick ND 58381	Site Cleanup Completed	5/24/1995	5
	Conoco	910 East Main	Washburn ND 58577	Washburn	Town and Country Parts	910 East Main	Washburn ND 58577	Site Cleanup Completed	8/16/1992	
129	Washburn Power and Equipment Inc	Hwy 83 & Case Street	Washburn ND 58577	Washburn	Washburn Power and Equipment Inc	121 Case Street	Washburn ND 58577	Site Cleanup Completed	10/1/1002	,
		•	Washburn ND 58577						10/1/1992	
	U Serve Gas And Grocery	Case Street		Washburn	U-Serve	153 Case St	Washburn ND 58577	Site Cleanup Completed	11/24/1998	
	Washburn Amoco	Hwy 83	Washburn ND 58577	Washburn	Unistop Inc	3811 Lockport Street	Bismarck ND 58503	Site Cleanup Completed	7/15/1998	
	Farmers Union Oil Company	101 Main	Watford City ND 58854	Watford City	Farmers Union Oil Company	Box 624	Watford City ND 58854	Site Cleanup Completed	10/17/2003	
111	Chinook Building	Highway 23 East	Watford City ND 58854	Watford City	Detienne Associates	Box 594	Helena MT 59601	Site Cleanup Completed	5/2/2007	į
551	Theodore Roosevelt National Park	HCO2 Box 35	Watford City ND 58854	Watford City	Theodore Roosevelt National Park	PO Box 7	Medora ND 58645	Site Cleanup Completed	8/4/1994	ļ
174	Freund Construction Company	103 4th Avenue SE	Watford City ND 58854	Watford City	Freund Construction Company	3499-A South Douglas Highway	Gillette WY 82716	Site Cleanup Completed	12/8/1989	)
6	J and L Conoco (former)	116 S Main	Watford City ND 58854	Watford City	Richard Luttrell	PO Box 473	Watford City ND 58854	Site Cleanup Completed	11/4/1998	3
31	Koch Service Inc	;)	Watford City ND 58854	Watford City	Koch Service Inc	Hwy 23	Watford City ND 58854	Site Cleanup Completed	1/25/1991	
	Power Fuels	Hwy 85 North	Watford City ND 58854	Watford City	Ferrellgas	PO Box 1117	Minot ND 58702	Site Cleanup Completed	4/22/1992	
	Dans Oil and Service Inc	413 West Main	West Fargo ND 58078	West Fargo	Cenex Petro Serve	1321 Center Avenue	Moorhead MN 56561	Site Cleanup Completed	4/10/1990	
	City of West Fargo	117 West 8th Street	West Fargo ND 58078	West Fargo	City of West Fargo	810 12th Avenue NW	West Fargo ND 58078	Site Cleanup Completed	9/22/1995	
	Dans Oil And Service Inc	413 West Main	West Fargo ND 58078	West Fargo	Cenex Petro Serve	1321 Center Avenue	Moorhead MN 56561	Site Cleanup Completed	5/25/1993	
33	Royal Diede Property	Sheyenne Road	West Fargo ND 58078	West Fargo	Royal Diede	5209 S 17th Street	Fargo ND 58103	Site Cleanup Completed	7/21/1992	2
	Royal Diede	225 E Main	West Fargo ND 58078	West Fargo	Royal Diede	5209 S 17th Street	Fargo ND 58103	Site Cleanup Completed	3/6/2006	3
	i loyal Diede									
281	Cargill Inc	Grandin	West Fargo ND 58078	West Fargo	Cargill Inc	250 NE 7th Avenue	West Fargo ND 58078	Site Cleanup Completed	2/12/1992	?

6742 1225 3004 5687 3004	Site Name Fargo Packing Company	Location A	Address	City	Owner Name	Owner Ad	ddress	Status	Date	ID
6742 1225 3004 5687 3004	Fargo Packing Company									יוו
6742 1225 3004 5687 3004		PO Box 755	West Fargo ND 58078	West Fargo	Quality Boneless Beef Company	PO Box 337	West Fargo ND 58078	Site Cleanup Completed	8/27/1994	291
1225 3004 5687 3004	Old West Fargo Truck stop	913 West Main Avenue	West Fargo ND 58078	West Fargo	Ernie Brookins	913 W Main Avenue	West Fargo ND 58078	Site Cleanup Completed	8/6/1996	
5687 3004	Terry's Conoco	2006 County Road 17 South	West Fargo ND 58078	West Fargo	RJ Lileks Oil Company	PO Box 1741	Fargo ND 58107	Site Cleanup Completed	5/17/1996	498
5687 3004	West Fargo Travel Plaza	239 Main Avenue West	West Fargo ND 58078	West Fargo	West Fargo Truck Stop	239 Main Avenue West	West Fargo ND 58078	Site Cleanup Completed	10/10/1988	
3004	Globe Electric Incorporated	601 West Main Avenue	West Fargo ND 58078	West Fargo	H and J Partnership	PO Box 656	West Fargo ND 58078	Site Cleanup Completed	5/19/1992	
	West Fargo Truck Stop	1021 West Main	West Fargo ND 58078	West Fargo	West Fargo Truck Stop	239 Main Avenue West	West Fargo ND 58078	Site Cleanup Completed	4/16/1999	
37	Cass County Electric Coop	1442 West Main Avenue	West Fargo ND 58078	West Fargo	Cass County Electric Coop Inc	491 Elm Street	Kindred ND 58051	Site Cleanup Completed	11/12/1993	
193	West Fargo Parks and Recreation	500 13th Avenue West	Fargo ND 58107	Fargo	West Fargo Park District	Box 762	West Fargo ND 58078	Site Cleanup Completed	6/4/1996	739
	Newman Outdoor Advertising	100 Main Avenue South	West Fargo ND 58078	West Fargo	Newman Outdoor Advertising	PO Box 1443	West Fargo ND 58078	Site Cleanup Completed	7/4/1994	
2914	Kum & Go Store #814	1201 E 9th Street	West Fargo ND 58078	West Fargo	Kum & Go LC	6400 Westown Parkway	West Des Moines IA 50266	Closure Letter	12/15/2008	927
	ADESA Fargo	1650 East Main	West Fargo ND 58078	West Fargo	ADESA Fargo	1650 East Main	West Fargo ND 58078	Site Investigation Completed	5/12/1996	
	•	RR 1 Box 16	West raigo ND 36076 Westhope ND 58793	_	Chauncey Huber	RR 1 Box 16	Westhope ND 58793	Site Cleanup Completed	6/30/1993	
	Country Corners		Westhope ND 58793	Westhope	-					
	Hagens Conoco	Hwy 83 North		Westhope	Olen Hagen	Hwy 83 N	Westhope ND 58793	Site Cleanup Completed	6/23/1995	
1121	Farmers Union Oil Company	Railroad Avenue	Westhope ND 58793	Westhope	Farmers Union Oil Company	25 Railway Ave East	Westhope ND 58793	Site Cleanup Completed	4/8/1996	492
	White Shield Compund (Multiple Sites)		Roseglen ND 58775	Roseglen	BIA Fort Berthold Agency	PO Box 370	Mandaree ND 58757	Site Investigation Completed	12/23/1999	
	BIA Roads (New Roads Shop)	Unk	White Shield ND 58540	White Shield	BIA Fort Berthold Agency	PO Box 370	Mandaree ND 58757	Petroleum	12/23/1999	
2873	Farmers Union Oil Company	Main Street	Wildrose ND 58795	Wildrose	Farmers Union Oil Company	PO Box 561	Wildrose ND 58795	Site Cleanup Completed	10/12/1994	238
290	Halliburton Logging Services Inc	3715 West 1st Avenue	Williston ND 58801	Williston	Halliburton Services	Drawer 1431	Duncan OK 73533	Site Cleanup Completed	9/27/1989	36
742	North Dakota State Department of Tra	ns :)	Williston ND 58801	Williston	ND Department of Transportation	608 E Boulevard Avenue	Bismarck ND 58505	Site Cleanup Completed	4/28/1992	37
	Main Videos	1022 West 1st Avenue	Williston ND 58801	Williston	Dean R Strinden	RR 4 Box 78D	Williston ND 58801	Site Cleanup Completed	4/24/1995	
5990	City of Williston (Lamb building)	726 East 4th Street	Williston ND 58801	Williston	City of Williston	PO Box 2437	Williston ND 58802	Site Cleanup Completed	10/21/1992	123
	City Of Williston	;)	Williston ND 58802	Williston	City of Williston	PO Box 2437	Williston ND 58802	Site Cleanup Completed	4/25/1991	129
	City Of Williston	809 5th Street East	Williston ND 58802	Williston	City of Williston	PO Box 2437	Williston ND 58802 Williston ND 58802	Site Cleanup Completed	10/20/1991	
0000	0.hlh	Lhun O R OF West	Williston ND 58801	MEHRAA	Cablumbayaay Wall Caminaa	Live O and OF W Crand Caulas Band	L WIII ND FOOO	Cita Classius Cassalatad	0/0/4000	404
	Schlumberger WellServices	Hwy 2 & 85 West		Williston	Schlumberger Well Services	Hwy 2 and 85 W Grand Coulee Road		Site Cleanup Completed	9/6/1989	
	Murphy Motors	1801 West 2nd Avenue	Williston ND 58801	Williston	Murphy Motors - Pat Murphy	1801 W 2nd Avenue	Williston ND 58801	Site Cleanup Completed	7/24/1992	
	Superpumper Inc	3850 South 32nd Ave	Williston ND 58801	Williston	Superpumper Inc	100 27th Street NE	Minot ND 58701	Site Cleanup Completed	4/3/1996	
	H J Discount Gas	107 West 11th Street	Williston ND 58801	Williston	Harvey Bennett	919 E 3rd Avenue	Williston ND 58801	Site Cleanup Completed	4/17/1991	
	Blue Rock Products Company	2421 Silver Strip	Williston ND 58801	Williston	Blue Rock Products Company	501 NE 9th Avenue	Sidney MT 59270	Site Cleanup Completed	12/5/1991	220
	Red River Supply	103 west 8th ave	Williston ND 58801	Williston	Balsam Inc	PO Box 970	Miles City MT 59301	Site Cleanup Completed	12/26/1996	276
6402	Morellis Distributing	Highway 2 & 85 West	Williston ND 58801	Williston	Morellis Distributing	PO Box 1513	Williston ND 58801	Site Cleanup Completed	10/29/1993	350
2836	Williston Fuel Plaza	3014 West 2nd Avenue	Williston ND 58802	Williston	Hieu Nhieu	3014 West 2nd Ave	Williston ND 58802	Site Cleanup Completed	7/20/1998	478
536	Montana Dakota Utilities Company	801 Airport Road	Williston ND 58801	Williston	Montana Dakota Utilities Company	400 N 4th Street	Bismarck ND 58501	Site Cleanup Completed	8/21/1990	505
	Happy Chappys (former)	1101 West 2nd Ave	Williston ND 58801	Williston	J K Foods Inc	300 West 11th Street	Williston ND 58801	Site Cleanup Completed	9/10/1996	
	Herman Oil C-Store	Hwy 2 & 85	Williston ND 58801	Williston	Herman Oil Inc	403 West 47th Street	Williston ND 58801	Site Cleanup Completed	10/1/1998	
	Williston Public Works	Public Works facility	Williston ND 58802	Williston	City of Williston	PO Box 2437	Williston ND 58802	Site Cleanup Completed	7/30/1998	
	Arlo's Sinclair	1720 2nd ave. w.	Williston ND 58801	Williston	Semenko Enterprises Inc.	1720 2nd Avenue West	Williston ND 58801	Site Cleanup Completed	12/28/1998	
	O K Tire Inc	Hwy 2 & 85 West	Williston ND 58801	Williston	Westside Fuel Inc	PO Box 1987	Williston ND 58802	Site Cleanup Completed	7/29/1997	
		210 West1st Avenue	Williston ND 58801		Miller and Holmes Inc.	2311 Oneil Road		Site Cleanup Completed		
	M and H Gas			Williston			Hudson WI 54016		6/13/1996	
	Simonson Station Store	1409 West 2nd Avenue	Williston ND 58801	Williston	Simonsons Station Stores Inc	PO Box 13197	Grand Forks ND 58208	Site Cleanup Completed	8/22/1996	
	Scenic Sports	1201 East Broadway	Williston ND 58802	Williston	Little Lot Inc	1201 E Broadway	Williston ND 58802	Site Cleanup Completed	4/17/1997	
	Farstad Oil Inc	Highway 2 and 85	Williston ND 58801	Williston	Farstad Oil Inc	100 NE 27th	Minot ND 58702	Site Cleanup Completed	8/20/1994	
	Halliburton Energy Services	420 Halliburton Drive	Williston ND 58802	Williston	Halliburton Services	Drawer 1431	Duncan OK 73533	Site Cleanup Completed	8/25/1994	
	Halliburton Services	Hwy 2 West	Williston ND 58801	Williston	Halliburton Services	Drawer 1431	Duncan OK 73533	Site Cleanup Completed	10/20/1992	
10024	Zimmatic Building (SECO)	Hwy 2 and 85 North	Williston ND 58801	Williston	Martin Reiger	1719 East 4th Ave	Williston ND 58801	Site Cleanup Completed	7/6/1997	792
290	Haliburton Logging services	3715 1st Avenue West	Williston ND 58801	Williston	Halliburton Services	Drawer 1431	Duncan OK 73533	Site Cleanup Completed	1/19/2000	812
10693	Rich Vestal	Box 1146	Williston ND 58802	Williston	Rich Vestal	Box 1146	Williston ND 58802	Site Cleanup Completed	6/18/2009	930
2925	Farmers Union Oil Company	41 Dakota Avenue	Wilton ND 58579	Wilton	Farmers Union Oil Company	PO Box 126	Wilton ND 58579	Site Cleanup Completed	4/25/1996	195
1872	Herners Super Minimart	Burliegh Avenue and 7th Street	Wilton ND 58579	Wilton	Herners Super Minimart	Highway 83 South	Wilton ND 58579	Site Cleanup Completed	5/16/1995	680
1168	Laffen Oil	Highway 9 and 3rd ave	Wimbledon ND 58492	Wimbledon	Delbert Laffen	Highway 9 and 3rd Avenue	Wimbledon ND 58492	Site Cleanup Completed	10/22/1991	213
	Farmers Union Oil Company	Main Street	Wimbledon ND 58492	Wimbledon	Arrowwood Prairie Coop	Main Street	Wimbledon ND 58492	Site Cleanup Completed	12/2/1989	
	Tweed Seed Farm	BOX 196	Wimbledon ND 58492	Wimbledon	Bruce A Tweed	Box 196	Wimbledon ND 58492	Site Cleanup Completed	6/29/1993	
1168	Laffen Oil	Hwy 9 and 3rd Avenue	Wimbledon ND 58492	Wimbledon	Delbert Laffen	Highway 9 and 3rd Avenue	Wimbledon ND 58492	Site Cleanup Completed	7/30/1997	808
	Brose Repair Shop	36 East	Wing ND 58494	Wing	Otto Brose	36 East	Wing ND 58494	Site Cleanup Completed	6/11/2004	
	Jakes Fuel Oil and Appliance	502 Beaver Avenue	Wishek ND 58495	Wishek	Rocky Sayler	PO Box 187	Wishek ND 58495	Site Cleanup Completed	10/10/1990	
3794	Northern Prairie Wildlife Center	;)	Jamestown ND 58402	Jamestown	US Fish and Wildlife Service	Route 1 Box 96 C	Jamestown ND 58402	Site Cleanup Completed	5/11/1991	537
	Woodworth Public School Dist	Woodworth	Woodworth ND 58496	Woodworth	Woodworth Public School District 30	Woodworth	Woodworth ND 58496	Site Cleanup Completed	10/23/1991	557
100	Farmers Union Oil	Hwy 13	Wyndmere ND 58081	Wyndmere	Farmers Union Oil Company	154 Wiley Avenue N	Lidgerwood ND 58053	Site Cleanup Completed	7/13/1998	
		RR 1 Box 14	York ND 58386	York	Donald R Haugen	RR 1 Box 14	York ND 58386	Site Cleanup Completed	6/20/1991	



Facility Registry System (FRS)

You are here: EPA Home Envirofacts FRS Report

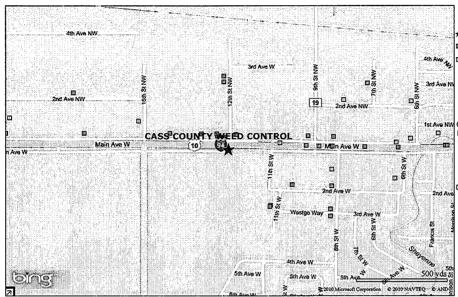
http://oaspub epa.gov/enviro/fii\_query\_dtl disp\_program\_facility?p\_reqistry\_id=110004070362 Last updated on Thursday, July 22, 2010



# 3

# Facility Detail Report

CASS COUNTY WEED CONTROL 1201 W MAIN AVE WEST FARGO, ND 58078 EPA Registry Id; 110004070362



Legend
Selected Facility
EPA Facility of Interest
State/Tribe
Facility of Interest

The facility locations displayed come from the FRS Spatial Coordinates tables. They are the best representative locations for the displayed facilities based on the accuracy of the collection method and quality assurance checks performed against each location. The North American Datum of 1983 is used to display all coordinates.

# **Environmental Interests**

Information System	Information System ID	Environmental Interest Type	Data Source	Last Updated Date	Supplemental Environmental Interests:
RESOURCE CONSERVATION AND RECOVERY ACT INFORMATION SYSTEM	NDR000002956	UNSPECIFIED UNIVERSE (INACTIVE)	RCRAINFO	01/25/2008	

Additional EPA Reports: MyEnvironment Enforcement and Compliance Site Demographics Watershed Report

Standard Industrial Classification Codes (SIC)

National Industry Classification System Codes (NAICS)

No SIC Codes returned

No NAICS Codes returned.

Facility Mailing Addresses

# **Facility Codes and Flags**

EPA Region:	08
Duns Number:	
Congressional District Number:	
Legislative District Number:	
HUC_Code/Watershed:	09020204 / LOWER SHEYENNE
US Mexico Border Indicator:	NO
Federal Facility:	
Tribal Land:	NO

	Affiliation Type	Delivery Point	City Name	State	Postal Code	Information System
	REGULATORY CONTACT	1201 W MAIN AVE	WEST FARGO	ND	58078	RCRAINFO
I	OWNER	211 9TH ST S	FARGO	ND	58108	RCRAINFO
	FACILITY MAILING ADDRESS	1201 W MAIN AVE	WEST FARGO	ND	58078	RCRAINFO
	OPERATOR	1201 W MAIN AVE	WEST FARGO	ND	58078	RCRAINFO
4	OWNER	608 E BOULEVARD	BISMARCK	ND	585050700	RCRAINFO

## Alternative Names

Alternative Name	Source of Data
PROJECT SAFE SEND	NOTIFICATION (RCRA)

Organizations

	Contacts
$\neg$	

Affiliation Type	Name	DUNS Number	Information System	Mailing Address
OWNER	NDDOT		RCRAINFO	View
OPERATOR	CASS COUNTY WEED CONTROL		RCRAINFO	View
OWNER	CASS COUNTY		RCRAINFO	View

Affiliation Type Full Name Office Information Address

REGULATORY CONTACT WOLF 7012982388 RCRAINFO View

Query executed on: JUL-22-2010



Facility Registry System (FRS)

You are here: EPA Home Envirofacts FRS Report

http://oaspub epa gov/enviro/fii\_query\_dtl disp\_program facility?p\_registry id=110014354590 Last updated on Thursday, July 22. 2010



# **Facility Detail Report**



**Primary** 

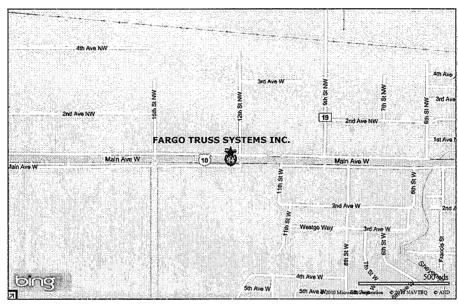
Mailing

View



# FARGO TRUSS SYSTEMS INC.

1208 W MAIN WEST FARGO, ND 58078 EPA Registry Id: 110014354590



# Legend

- ★ Selected Facility■ EPA Facility of Interest
- State/Tribe
   Facility of Interest

The facility locations displayed come from the FRS Spatial Coordinates tables. They are the best representative locations for the displayed facilities based on the accuracy of the collection method and quality assurance checks performed against each location. The North American Datum of 1983 is used to display all coordinates.

# **Environmental Interests**

Information System	Information System ID	Environmental Interest Type	Data Source	Last Updated Date	Supplemental Environmental Interests:
RESOURCE CONSERVATION AND RECOVERY ACT INFORMATION SYSTEM	NDR000003806	UNSPECIFIED UNIVERSE (INACTIVE)	RCRAINFO	12/19/2002	

# Additional EPA Reports: MyEnvironment Enforcement and Compliance Site Demographics Watershed Report

# Standard Industrial Classification Codes (SIC)

National Industry Classification System	Codes	(NAICS)
---	-------	---------

Data	SIC	Description	Primary	Data Source	NAICS Code	Description
Source	Code		- Inda	RCRAINFO	321214	TRUSS MANUFACTURING.
FRS	2439	STRUCTURAL WOOD MEMBERS, NOT ELSEWHERE CLASSIFIED		Facility Mailing Addresses		Mailine Addresses

# 

Affiliation Type	Delivery Point	City Name	State	Postal Code	Information System
OPERATOR	1208 W MAIN	WEST FARGO	ND	58078	RCRAINFO
OWNER	1208 W MAIN	WEST FARGO	ND	58078	RCRAINFO
REGULATORY CONTACT	W MAIN	WEST FARGO	ND	58078	RCRAINFO
FACILITY MAILING ADDRESS	1208 W MAIN	WEST FARGO	ND	58078	RCRAINFO

Contacts

Information

System

**RCRAINFO** 

Office

Phone

7012810871

Full Name

**Affiliation Type** 

REGULATORY CONTACT

## **Alternative Names**

Federal Facility:
Tribal Land: NO

No Alternative Names returned

# Organizations

Affiliation Type	Name	<u>DUNS</u> Number	Information System	Mailing Address
OWNER	GENE GALLAGHER		RCRAINFO	View
OPERATOR	GENE GALLAGHER		RCRAINFO	View

Query executed on: JUL-22-2010



Facility Registry System (FRS)

You are here: EPA Home Envirofacts FRS Report

http://oaspub.epa.gov/enviro/fii\_query\_dtl.disp\_program\_facility?p\_reqistry\_id=110006072427 Last updated on Thursday, July 22, 2010



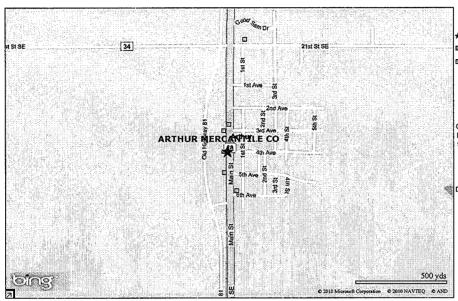
# **Facility Detail Report**





# **ARTHUR MERCANTILE CO**

410 MAIN ST ARTHUR, ND 58006 EPA Registry Id: 110006072427



# Legend Selected Facility EPA Facility of Interest

State/Tribe
 Facility of Interest

The facility locations displayed come from the FRS Spatial Coordinates tables. They are the best representative locations for the displayed facilities based on the accuracy of the collection method and quality assurance checks performed against each location. The North American Datum of 1983 is used to display all coordinates.

# **Environmental Interests**

Information System	Information System ID	Environmental Interest Type	Data Source	Last Updated Date	Supplemental Environmental Interests:
RESOURCE CONSERVATION AND RECOVERY ACT INFORMATION SYSTEM	NDD986271096	CESQG (ACTIVE)	NOTIFICATION (RCRA)	07/03/2007	

# Additional EPA Reports: MyEnvironment Enforcement and Compliance Site Demographics Watershed Report

# Standard Industrial Classification Codes (SIC)

# National Industry Classification System Codes (NAICS)

Data Source	SIC Code	Description	Primary	Data Source	NAICS Code	Description	Primary
FRS	7538	GENERAL AUTOMOTIVE REPAIR SHOPS		RCRAINFO	811111	GENERAL AUTOMOTIVE REPAIR.	i[]
							***************************************

# Facility Codes and Flags

EPA Region:	08
Duns Number:	031792757
Congressional District Number:	
Legislative District Number:	
HUC Code/Watershed:	09020107 / ELM-MARSH
US Mexico Border Indicator:	NO
Federal Facility:	
Tribal Land:	NO

# Facility Mailing Addresses

Affiliation Type	Delivery Point	City Name	State	Postal Code	Information System
OWNER	HWY 18	ARTHUR	ND	58006	RCRAINFO
REGULATORY CONTACT	PO BOX 8	ARTHUR	ND	58006	RCRAINFO
OPERATOR	HWY 18	ARTHUR		58006	RCRAINFO
FACILITY MAILING ADDRESS	PO BOX 8	ARTHUR	ND	58006	RCRAINFO

## Alternative Names

No Alternative Names returned

# Contacts

Affiliation Type	Full Name	Office Phone	Information System	Mailing Address
REGULATORY CONTACT	JIM WILLIAMS	7019678318	RCRAINFO	View

## Organizations

Affiliation Type	Name	DUNS Number	Information System	Mailing Address
OPERATOR	JIM WILLIAMS		RCRAINFO	View
OWNER	JIM WILLIAMS		RCRAINFO	View

Query executed on: JUL-22-2010



# Industrial Waste Landfills

North Dakota Department of Health - Division of Waste Management 918 East Divide Avenue, 3rd Floor, Bismarck, ND 58501-1947 Phone: 701.328.5166 Fax: 701.328.5200 <a href="https://www.ndhealth.gov/wm">www.ndhealth.gov/wm</a> Updated December 31, 2009

Name					Address	Telephone
American Crystal Sugar Co - Drayton 133 mi novth	133 mi	north		of Fares	County Highway 44, Drayton ND 58225	218.236.4347
VAMERICAN Crystal Sugar Co - Hillsboro 42 mi north	42 mi	north	of 1	Faveo	Highway 81 North, Hillsboro ND 58045	218.236.4347
Sawyer Disposal Services LLC	251 mi hw	3	11	0"	411 East 1st St, Sawyer ND 58781	701.624.5622
	263mi nw	3	×	=	12400 247th Ave SE, Sawyer ND 58781	
Tesoro Mandan Refinery	198 m west	west	:	11	900 Old Red Trail NE, Mandan ND 58554	701.667.2400



# **Inert Waste Landfills**

North Dakota Department of Health - Division of Waste Management 918 East Divide Avenue, 3rd Floor, Bismarck, ND 58501-1947
Phone: 701.328.5166 Fax: 701.328.5200 www.ndhealth.gov/wm
Updated November 23, 2009

Name C1,)	Address	Telephone
Adams County Landfill 834 mi 85 of Farce	Hettinger ND 58639	701.567.4363
Alsen PBR Inert Waste Landfill $Iq I MIMW$	Alsen ND 58311	701.682.5502
American Crystal Sugar Co (34 m) N	8152 Old Highway 44 N, Drayton ND 58225	218.236.4347
American Crystal Sugar Co - Drayton 134m; A	County Highway 44, Drayton ND 58225	218.236.4347
American Crystal Sugar Co - Hillsboro 43 mj NW	Highway 81 North, Hillsboro ND 58045	218.236.4347
Anamoose PBR Inert Waste Landfill $21/m_i$ ${ m NW}$	Anamoose ND 58710	701.465.3285
Antler PBR Inert Waste Landfill 318 mi HW	Antler ND 58711	701.267.3674
Ashley PBR Inert Waste Landfill 183 mj SE SW	Ashley ND 58413	701.288.3096
Balta PBR Inert Waste Landfill 225 mi NW	Balta ND 58313	701.776.2233
Beach Inert Landfill 354 mj. W	3440 Highway 16, Beach ND 58621	701.872.4133
Belfield PBR Inert Waste Landfill $31! m_i (\!\mathcal{O})$	Belfield ND 58622	701.575.4235
Benedict PBR Inert Waste Landfill 285 mj NW	Benedict ND 58716	701.679.2410
Berger, Lavern $\mathcal{O}(e_{\mathcal{M}_i} \mid \mathcal{N} \mathcal{W})$	1826 25th St NE, Emerado ND 58228	701.594.3385
Berthold PBR Inert Waste Landfill 292 mi NW	Berthold ND 58718	701.453.3641
Beulah Waste Transfer Station 271 mi NW	1729 Arikara Dr, Beulah ND 58523	701.873.4637
Binford PBR Inert Waste Landfill (22 m; HW	Binford ND 58416	701.676.2552
Bisbee PBR Inert Waste Landfill $22lmi$ $hw$	Bisbee ND 58317	701.656.3382
Bismarck Landfill 192 mi W	2111 N 52nd St, Bismarck ND 58506	701.355.1700
Bottineau $284 \text{ pp.i. } \text{LW}$	Bottineau ND 58318	701.228.3620
Bowbells PBR Inert Waste Landfill 335 m) NW	Bowbells ND 58721	701.377.2608
Bowdon PBR Inert Waste Landfill $\left(\mathcal{U}\mathcal{T}\;\mathcal{m}_i\;NW ight)$	Bowdon ND 58418	701.962.3747

omeN		0000 cc	Tolonbono
an & Bowman County	370 Mi SW of Fare	Bowman ND 58623	701.523.3309
Braddock PBR Inert Waste Landfill		PO Box 33, Braddock ND 58524	701.332.6632
			701.332.6776
Butte PBR Inert Waste Landfill	238 mi NW	Butte ND 58723	701.626.7488
Cando Inert Landfill	201 mi NW	Cando ND 58324	701.968.3632
Carpio PBR Inert Waste Landfill	294 mi NW	Carpio ND 58725	701.468.5487
Carson PBR Inert Waste Landfill	241 mi SW	Carson ND 58529	701.622.3395
Casselton	24 mi W	3570 156th Ave SE, Casselton ND 58012	701.347.5521
			701.347.4861, ext 10
Cathay PBR Inert Waste Landfill	lusmi NW	Cathay ND 58422	701.650.1177
City of Dickinson Inert Lime Sludge Facility $$ $292m_{ extsf{i}}$ $$ $$	, 292 mi W	Dickinson ND 58601	701.456.7783
City of Edgeley Inert Waste Landfill	131 mi sw	Edgeley ND 58433	701.493.2208
Cleveland PBR Inert Waste Landfill	15 mi W	Cleveland ND 58424	701.763.6128
Cogswell PBR Inert Waste Landfill	18 mi SW	Cogswell ND 58017	701.724.3791
Consolidated Waste Ltd 143	43 mi AW	13477 64th Street NE, Park River ND 58270	701.284.6268
Cooperstown Inert Landfill (07	107 mi MW	Cooperstown ND 58425	701.797.3613
Countryside Inert Facility 148	148mi SW	7218 82nd St SE, Kulm ND 58456	701.647.2402
Crystal PBR Inert Waste Landfill 5	151 mi NW	Crystal ND 58222	701.657.2229
Dawson Inert Waste Landfill	44 mi W	Dawson ND 58428	701.327.8380
DB Waste LLC (94 m; W	Ŋ	14108 34th Street NW, Bismarck ND 50503	701.319.0777
Devils Lake (68 M; NW	MM	80th Ave NE, Devils Lake ND 58301	701.662.7624
Dickinson Landfill 292 m; W	$\mathcal{M}$	3389 Energy Dr, Dickinson ND 58601	701.456.7783
Dishon Disposal Inc 392 mi NW	ni NW	Williston ND 58801	701.572.9079
Disposal Services Inc 48 Mi	'A' S	Wahpeton ND 58075	701.642.3207, ext 17
Dodge PBR Inert Waste Landfill 29	292 min	Dodge ND 58625	701.846.7330

Name	Address	Telephone
Donnybrook PBR Inert Waste Landfill 307 mi NW of Face	Donnybrook ND 58734	701.482.7777
Douglas PBR Inert Waste Landfill $288~mi~ m MW$	Douglas ND 58735	701.529.4828
Drake PBR Inert Waste Landfill $214~mi~{ m NW}$	Drake ND 58736	701.465.3794
Egeland PBR Inert Waste Landfill $217~mi~{ m MW}$	Egeland ND 58331	701.266.5300
Eigin PBR Inert Waste Landfill $282~m$ is EELES $\omega$	Elgin ND 58533	701.584.3709
Ellendale $153  \mathrm{mi}  \mathrm{SW}$	Ellendale ND 58436	701.349.3252
Elliott PBR Inert Waste Landfill $(a8\ mi\ S\omega)$	Lisbon ND 58054	701.683.5524
Enderlin PBR Inert Waste Landfill $51~mi~SW$	Enderlin ND 58027	701.437.3476
Esmond PBR Inert Waste Landfill $2ll$ $mi$ $MW$	Esmond ND 58332	701.249.3441
Fessenden PBR Inert Waste Landfill $ 78~mi~{ m NW} $	Fessenden ND 58438	701.547.3111
Finley PBR Inert Waste Landfill $ {\cal B} (\!\!\! e  m_i                   $	PO Box 321, Finley ND 58230	701.524.1561
Flasher PBR Inert Waste Landfill 263.230 m; NW	Flasher ND 58535	701.597.3127
Flaxton PBR Inert Waste Landfill 3+7 mi NW	Flaxton ND 58737	701.596.3888
Forest River PBR Inert Waste Landfill 113 mi NW	Forest River ND 58233	701.248.3732
Forman PBR Inert Waste Landfill 88 Mi SW	Forman ND 58032	701.724.3673
Gackle PBR Inert Waste Landfill $ + 0\> m_i \> W$	Gackle ND 58442	701.485.3331
Garrison Inert Waste Landfill $273~mi~  m keV$	Garrison ND 58540	701.463.2600
Gascoyne Materials Handling & Recycling LLC $$ $$ $$ $$ $$ $$ $$ $$ $$ $$	Gascoyne ND	701.225.0061
Gladstone PBR Inert Waste Landfill $~282~$ $m_{ m i}~$ $W_{ m i}$	Gladstone ND 58630	701.483.4523
Glen Ullin PBR Inert Waste Landfill $~\mathcal{ZH}(\ell~m\dot{\iota}~\omega)$	Glen Ullin ND 58631	701.348.3683
Golden Valley PBR Inert Waste Landfill $287~m_{ m i}$ ${ m W}$	Golden Valley ND 58541	701.983.4488
Golva Custom Meats 354 mi W	3560 Highway 16, Beach ND 58621	701.872.3627
Goodrich Inert Waste Landfill   $90 m_{ m i}   m W$	Goodrich ND 58444	701.884.2612
Graffon (24 mi N	6672 152nd Ave NE, Grafton ND 58237	701.352.1561
Grand Forks Inert Landfill & 2 m; H	Grand Forks ND 58203	701.738.8740

Name ,	Address	Telephone
Granville PBR Inert Waste Landfill 244mi NW of Fares	Granville ND 58741	701.728.6369
Great Bend PBR Inert Waste Landfill ) no address		701.545.7552
Grenora PBR Inert Waste Landfill 415 m; NW	Grenora ND 58845	701.694.3391
Gwinner PBR Inert Waste Landfill $85~m$ i $S$	Gwinner ND 58040	701.678.2409
Halliday Inert Waste Landfill $362~m$ $W$	Halilday ND 58636	701.938.4680
Hankinson PBR Inert Waste Landfill (North) 57 mi S	Hankinson ND 58041	701.242.7885
Hankinson PBR Inert Waste Landfill (South) 57 m i S	Hankinson ND 58041	701.242.7885
Hannaford 97 mi MW	Hannaford ND 58448	701.769.2402
Harvey City Landfill - Inert Site $190~mi~{ m NW}$	Harvey ND 58341	701.324.2000
Havana PBR Inert Waste Landfill (0 mi SW	Havana ND 58043	
Hazelton PBR Inert Waste Landfill $195~m$ i W	Hazelton ND 58544	701.782.6878
Hebron PBR Inert Waste Landfill $258~m$ i $W$	Hebron ND 58638	701.878.4600
Hillsboro 43 mi N	PO Box 400, Hillsboro ND 58045	701.636.4620
Hope PBR Inert Waste Landfill 72 mi N	PO Box 189, Hope ND 58046	701.945.2772
Hunter PBR Inert Waste Landfill 37 mi N	Hunter ND 58408	701.874.2112
Indian Hills Disposal Inc 298 mir W	Williston ND 58801	701.774.8511
Jamestown 95 mi W	3020 18th St SE, Jamestown ND 58401	701.252.5900
		701.252.5223
Jenson & Sons /70 m; N	Neche ND 58265	701.886.7465
Jud PBR Inert Waste Landfill $130~m_i$ W	Jud ND 58454	701.685.2663
Karlsruhe PBR Inert Waste Landfill 229 m i N W	Karlsruhe ND 58744	701.525.6641
Kenmare 221 mi NW	Kenmare ND 58746	701.385.4232
	5 3rd St NE, Kenmare ND 58746	
Killdeer Inert Waste Landfill 329 mi W	Killdeer ND 58640	701.764.5295
Kramer PBR Inert Waste Landfill 278 mj NW	Kramer ND 58748	701.359.4363

Name		Address	Telephone
Kulm PBR Inert Waste Landfill 148 mi SW of	fare	Kulm ND 58456	701.647.2451
Lakota PBR Inert Waste Landfill 140 mj NW		Lakota ND 58344	701.247.2454
LaMoure PBR Inert Waste Landfill 102 mi SW		LaMoure ND 58458	701.883.5957
Langdon 201 mi NW		Langdon ND 58249	701.256.3976
			701.256.2155
Langdon Inert Landfill 20 mi NW		Langdon ND 58249	701.256.2155
Lankin PBR Inert Waste Landfill 149 mj NW		Lankin ND 58250	701.593.6155
Lansford PBR Inert Waste Landfill 30   mi NW	(	Lansford ND 58750	701.833.7515
Larimore 109 145 mi NW		Larimore ND 58251	701.343.2181
Leeds PBR Inert Waste Landfill 195 mi NW		Leeds ND 58346	701.466.2930
Lehr PBR Inert Waste Landfill (QQ m) SW		Lehr ND 58460	701.378.2548
Leith PBR Inert Waste Landfill 2011 Mi W		Carson ND 58529	701.622.3350
Lidgerwood 72 mi S		Lidgerwood ND 58053	701.538.4135
Lignite PBR Inert Waste Landfill 359 mi NW	Ú	Lignite ND 58752	701.933.2850
Linton 2/1 mi SW		Linton ND 58552	701.254.4460
Lisbon (08 Mi SW)		Lisbon ND 58054	701.683.4140
Loma PBR Inert Waste Landfill / 9/ mi NW		Alsen ND 58311	701.256.2022
Maddock PBR Inert Waste Landfill 194 mi NW		Maddock ND 58348	701.438.2252
Mandan Inert Waste Landfill 200 mi W		Mandan ND 58554	701.667.3240
Mantador PBR Inert Waste Landfill 54 mi S		Mantador ND 58058	701.242.7909
Marion PBR Inert Waste Landfill 87 m; W		Marion ND 58466	701.669.2293
Martin PBR Inert Waste Landfill 208 m; NW		Martin ND 58758	701.693.2834
Max PBR Inert Waste Landfill 273 $mi~\mathcal{W}$		Max ND 58759	701.679.2770
Maxbass PBR Inert Waste Landfill 313 mi NW	N	Maxbass ND 58760	701.272.6161

Name	Address	Telephone
Mayville (Olmin) of Fauce	Mayville ND 58257	701.788.2166
McClusky Inert Waste Landfill 207 mi W	McClusky ND 58463	701.363.2345
McDaniel Landfill Inc 250 m; NW	12300 247th Ave, Sawyer ND 58781	920.732.4473 701.624.5250
McKenzie County Landfill 377 m; W	2491 132nd Ave NW, Watford City ND 58854	701.586.3445
McVille PBR Inert Waste Landfill (18 m; W	McVille ND 58254	701.322.4343
Mercer County Regional Landfill 200 mì W	5251 County Rd 26, Hazen ND 58545	701.748.5839
Mercer Inert Waste Landfill 24 mj NW	Mercer ND 58559	701,447,2646
Milhor PBR Inert Waste Landfill (18 M S W)	Milnor ND 58060	701,427.5272
Milton PBR Inert Waste Landfill / Lgg mj NW	Milton ND 58260	701.496.3146
Minn-Dak Farmers Cooperative 48 m; S	7525 Red River Rd, Wahpeton ND 58075	701.642.8411
Minnewaukan PBR Inert Waste Landfill $189m; { m kW}$	Minnewaukan ND 58351	
Minnkota Power Cooperative - M.R. Young Station $231~m_i~W$	3401 24th St SW, Center ND 58530	701.794.8711
Minot Municipal Landfill $270~M_{ m i}$ MW	3100 20th Ave SVV, Minot ND 58701	701.857.4140
Missouri River Sanitation Inert Waste Facility $~~$ $247~mi~$ $W$	2526 2nd Street NW, Underwood ND 58576	701.255.7753
Mohall PBR Inert Waste Landfill 38 mi NW	Mohall ND 58761	701.756.6464
Mooreton PBR Inert Waste Landfill 42 mi S	Mooreton ND 58061	701.274.8926
Mott PBR Inert Waste Landfill 303 mi W	Mott ND 58646	701.824.2163
Mountain 179 mi NW	Mountain ND 58262	701.993.8162
Munich PBR Inert Waste Landfill 225 mi NW	Munich ND 58352	701.682.5534
Mylo PBR Inert Waste Landfill 230 Mi NW	Mylo ND 58353	701.656.3625
Napoleon PBR Inert Waste Landfill 172 m; SW	Napoleon ND 58561	701.754.2334
New England PBR Inert Waste Landfill $3$ l $\mu$ $m$ $i$ $\mathcal{W}$	New England ND 58647	701.579.4422
New Leipzig PBR Inert Waste Landfill $289~m$ i $W$	New Leipzig ND 58562	701.584.2006

Name	Address	Telephone
New Rockford (40 mi NW of Fauxo	New Rockford ND 58356	701.947.2461
New Salem PBR Inert Waste Landfill 228 m; W	New Salem ND 58563	701.843.7828
New Town Inert Waste Landfill 338 mir NW	New Town ND 58763	701.627.4812
Noonan Landfill LLC 378 mi AW	Noonan ND 58765	701.838.1182
Northern Improvement Company in middle of bowtes	Fargo ND 58108	701.277.1225
Northwood Inert Landfill 95 mi NW	PO Box 397, Northwood ND 58267	701.587.5370
Oak Valley Inert Solid Waste Management Facility Inc 250 mi NW	8601 247th Ave SE, Sawyer ND 58781	701.624.5703
Oakes IIO Mi S	Oakes ND 58474	701.742.2137
Osnabrock PBR Inert Waste Landfill $\sim$ 200 $mi$ $ m LW$	Osnabrock ND 58269	701.496.3482
Otter Tail Power Company Coyote Station Bottom Ash Disposal Facility no address	SSA	218.739.8475
Overly PBR Inert Waste Landfill 253 m; RW	Willow City ND 58384	701.366.4687
Page PBR Inert Waste Landfill 57 mi HW	Page ND 58064	701.668.2226
Parshall Inert Waste Landfill 差327mi NW	Parshall ND 58770	701.862.3459
Pettibone PBR Inert Waste Landfill (52 mi W	Pettibone ND 58475	701.273.4445
Pick City PBR Inert Waste Landfill 28 I mi W	Hazen ND 58545	701.487.3327
Plaza PBR Inert Waste Landfill 322 mi NW	Plaza ND 58771	701.497.3480
Portland PBR Inert Waste Landfill (LL M) N	Portland ND 58274	701.788.2463
Powers Lake PBR Inert Waste Landfill 351 m: NW	Powers Lake ND 58773	701.464.5601
Prairie Disposal Inc 355 m.i NW	Tioga ND 58852	701.664.2774
Ray Inert Waste Landfill 340 mi NW	Ray ND 58849	701.568.2204
Reeder PBR Inert Waste Landfill 347 mi W	Reeder ND 58649	701.853.2302
Refuse Disposal Service Inc 124 mi N	1463 Detweiler Dr, Grafton ND 58237	701.352.0563
Regent PBR Inert Waste Landfill 314 mj W	Regent ND 58650	701.563.4454
Richardton PBR Inert Waste Landfill $292~mi~W$	Richardton ND 58652	701.974.3399
Riverdale PBR Inert Waste Landfill 257 mi W	Riverdale ND 58565	701.654.7636

Name	Address	Telephone
Robinson PBR Inert Waste Landfill 183 mj W of Fauco	Robinson ND 58478	701.392.5484
Rolette PBR Inert Waste Landfill $2 \mathcal{G}_{m{\mathcal{U}}}                  $	Rolette ND 58366	701.246.3511
Rugby 232 mi NW	Rugby ND 58368	701.776.2879
		701.776.6181
Rugby Sanitation Inc 232 mi 片W	106 2nd Ave SE, Rugby ND 58368	701.776.6457
Rutland PBR Inert Waste Landfill $84m$ $SE$	Rutland ND 58067	
Ryder PBR Inert Waste Landfill $36/m$ ( $\omega$	Ryder ND 58779	701.758.2477
Scranton PBR Inert Waste Landfill $2 \omega$ $l$ $wi l$	Scranton ND 58653	701.275.6332
Selfridge PBR Inert Waste Landfill	Selfridge ND 58568	701.422.3396
Sentinel Butte PBR Inert Waste Landfill $349~m$ i W	Sentinel Butte ND 58654	701.872.4542
Sheldon PBR Inert Waste Landfill $arphi \gamma m_i \ \omega$	Sheldon ND 58068	701.882.3221
Sherwood PBR Inert Waste Landfill $358~mi~{ m WW}$	Sherwood ND 58782	701.459.2261
Sheyenne PBR Inert Waste Landfill (LLC m) NW	Sheyenne ND 58374	701.996.3115
Sibley PBR Inert Waste Landfill $g(m)$	Sibley ND 58429	701.733.2108
Souris 292 mi NW	Souris ND 58783	701.243.6447
Stanley Inert Waste Landfill $325~mi~{ m MW}$	Stanley ND 58784	701.628.2225
Starkweather PBR Inert Waste Landfill 193 m i KW	Starkweather ND 58377	701.292.4616
Strasburg PBR Inert Waste Landfill $$ $$ $$ $$ $$ $$ $$ $$ $$	Strasburg ND 58573	701.336.7712
Surrey PBR Inert Waste Landfill $272mi{ m KW}$	Surrey ND 58785	701.852.4154
Taylor PBR Inert Waste Landfill $27  arphi  mi                 $	Taylor ND 58656	701.974.2130
Tesoro Mandan Refinery $~~$ $200~$ $mi~$ $W$	900 Old Red Trail NE, Mandan ND 58554	701.667.2400
Tioga Inert Waste Landfill 355 mi NW	Tioga ND 58852	701.664.2807
Tolley PBR Inert Waste Landfill $330~mi~\mathrm{kW}$	Tolley ND 58787	701.386.2466
Towner PBR Inert Waste Landfill ユザタ Mi NW	Towner ND 58788	701.537.5834
Turtle Lake Inert Waste Landfill $2 a m j  W$	Turtle Lake ND 58575	701.448.2596

Name	Address	Telephone
Tuttle PBR Inert Waste Landfill 175 Mj W of Fauco	Tuttle ND 58488	701.867.2551
Upham PBR Inert Waste Landfill $ \mathcal{Z}71  m_{i}^{\star}  \mathrm{N} (\mathcal{W} $	Upham ND 58789	701.768.2910
Valley City Inert Waste Landfill (2 m) W	Valley City ND 58072	701.845.1700
		701.845.0380
Valley Landfill Association Inc   153 m i N	Hwys 5 and 81, Hamilton ND 58238	701.454.6433
Velva PBR Inert Waste Landfill $24 \mu \ m_i \ \mathcal{W}$	Velva ND 58790 ~	701.338.2660
Vern's Refuse Service 83 m; N	965 83rd St N, Grand Forks ND 58206	
Walhalla 189 miN	Walhalla ND 58282	701.549.3176
West Fargo Inert Landfill Min NE of Mute (Med I 94 5 800 4th Avenue E, West Fargo ND 58078	800 4th Avenue E, West Fargo ND 58078	701.433.5400
Westhope PBR Inert Waste Landfill 307 m i NW	Westhope ND 58793	701.245.6316
Williston Municipal Landfill $892~mi~{ m NW}$	5176 134th Ave NW, Williston ND 58801	701.577.6368
Williston Regional Water Treatment Plant Lime Sludge Disposal Landfill $386m_i$ NWJ	Williston ND 58802	701.577.6368
Willow City PBR Inert Waste Landfill 252 mi NW	Willow City ND 58384	701.366.4508
Wilton Inert Waste Landfill $219~m$ j $ \mathcal{W}$	Wilton ND 58579	701.734.6707
Wing Inert Waste Landfill <b>EPIQI m</b> i W	Wing ND 58494	701.943.2357
Wishek PBR Inerf Waste Landfill $$ $/$ $/$ $/$ $/$ $/$ $/$ $/$ $/$ $/$ $/$	Wishek ND 58495	701.452.2567
Woodworth PBR Inert Waste Landfill $$ $$ $$ $$ $$ $$ $$ $$ $$ $$	Woodworth ND 58496	701.752.4245
Wyndmere PBR Inert Waste Landfill SV mi S	Wyndmere ND 58081	701.439.2412
Zeeland PBR Inert Waste Landfill $204~mi~{ m SW}$	Zeeland ND 58581	701.423.5505
		701.423.5622



# **Transfer Stations**

North Dakota Department of Health - Division of Waste Management 918 East Divide Avenue, 3rd Floor, Bismarck, ND 58501-1947 Phone: 701.328.5166 Fax: 701.328.5200 www.ndhealth.gov/wm Updated February 2, 2010

Name	Address	Telephone
Beach Transfer Station 354 mi Wof Fauso	3440 Highway 16, Beach ND 58621	701.872.4133
Beulah Waste Transfer Station 27   $m_i$ W	1729 Arikara Dr, Beulah ND 58523	701.873.4637
Bottineau 284 mi NW	Bottineau ND 58318	701.228.3620
Cavalier Transfer Station (Let mi N	600 Airport Road, Cavalier ND 58220	701.265.8800
City of Stanley Transfer Station 325 m i NW	Stanley ND 58784	701.628.2225
Consolidated Waste Ltd 143 mi N W	13477 64th Street NE, Park River ND 58270	701.284.6268
Dickinson Solid Waste Baler Building $ 292 mi W$	3385 Energy Drive, Dickinson ND 58601	701.456.7783
Ellendale 267 m i W	Ellendale ND 58436	701.349.3252
Harvey Transfer Station 190 $m_i$ NW	Harvey ND 58341	701.324.2000
Jamestown Baling Facility $ g_{\mathcal{G}}                   $	3020 18th St SE, Jamestown ND 58401	701.252.5900
Kenmare 321 mi NW	Kenmare ND 58746	701.385.4232
Langdon 201 Mi M	Langdon ND 58249	701.256.2155
		701.256.3976
Mandan 200 mi W	Mandan ND 58554	701.667.3213
Minot Vocational Adjustment Workshop Inc $$ $$ $$ $$ $$ $$ $$ $$ $$ $$	Minot ND 58701	701.852.1014
Missouri River Sanitation Transfer Station $ \mathcal{Z}47  \mathcal{M} \dot{\mathcal{I}}   \mathcal{W} $	Underwood ND 58576	701.255.7753
New Salem	New Salem ND 58563	701.843.7828
Oakes Garbage Shop (10 M) S	Oakes ND 58474	701.742.2137
Refuse Disposal Service Inc (24 m i S	1463 Detweiler Dr, Grafton ND 58237	701.352.0563
Rugby Sanitation Inc 232 min NW	106 2nd Ave SE, Rugby ND 58368	701.776.6457

Name	Address	Telephone
Sawyer Disposal Services LLC 250m; NW of Fargo	411 East 1st St, Sawyer ND 58781	701.624.5622
Stericycle Inc (ami E of vouts near (II-29 & S2 Ave S interchange	4235 Main Ave, Fargo ND 58103	SE4 644 4400
194mi W	1716 Revere Dr, Bismarck ND 58501	001.044.1400
See Above	4235 Main Ave, Fargo ND 58103	
valley City $\alpha$ $\alpha$ $\alpha$ $\alpha$	11490 35th St SE, Valley City ND 58072	701.845.0380
		701.845.1700
Waste Management of ND Inc - Minot Transfer Station $$ $270~mi~$ ${ m MW}$	1725 12th Ave SW, Minot ND 58701	701.255.7753
Waste Management of ND Inc - Wahpeton ←7 m; ✓	1016 11th Ave S, Wahpeton ND 58075	
West Fargo Transfer Station 1.1 Mi E of Last near I-94	1620 Main Ave. W, West Fargo ND 58078	701.433.5400
Number of Records 27		



# **Special Waste Landfills**

North Dakota Department of Health - Division of Waste Management 918 East Divide Avenue, 3rd Floor, Bismarck, ND 58501-1947 Phone: 701.328.5166 Fax: 701.328.5200 www.ndhealth.gov/wm Updated May 5, 2010

Name		Address	Telephone
Basin Electric Power Coop - AVS	270 mi W of Fango	294 County Rd 15, Beulah ND 58523	701.223.0441
Basin Electric Power Coop - Leland Olds Station $$ 253 $$ m $$ i $$ W	Olds Station 253 $mi~W$	3901 Highway 200A, Stanton ND 58571	701.223.0441
Dakota Gasification Company	271 mi W	420 County Rd 26, Beulah ND 58523	701.873.6613
Dishon Disposal Inc	392 mi NW	Williston ND 58801	701.572.9079
Great River Energy - Coal Creek (Landfill) 247 m i W	idfilly 247mi W	2875 3rd St SW, Underwood ND 58576	763.445.5408
			701.442.3211, ext 7012
			763.445.5408
			701.442.3211, ext 7012
Great River Energy - Coal Creek (Ponds and Landfill) $247m$ ,	ids and Landfill) $247m$ i $W$	2875 3rd St SW, Underwood ND 58576	763.445.5408
			701.442.3211, ext 7012
Great River Energy - Stanton (Glenharold Mine)	irold Mine) 253 m i W	4001 Highway 200A, Stanton ND 58571	763.445.5408
			701.745.3387
Great River Energy-Stanton -(Ponds and landfill) 253 mi k	and landfill) $253\mathrm{mi}\mathrm{W}$	4001 Highway 200A, Stanton ND 58571	701.745.3387
			763.445.5408
Indian Hills Disposal Inc	392 mi NW	Williston ND 58801	701.774.8511
Minnkota Power Cooperative Inc - M.R. Young Station - Butterfly 23	R. Young Station - Butterfly 23 Lmi W	3401 24th St SW, Center ND 58530	701.794.8711
Minnkota Power Cooperative Inc - M.F	Minnkota Power Cooperative Inc - M.R. Young Station - FGD Ponds $23(m_iW)$	3401 24th St SW, Center ND 58530	701.794.8711
Montana-Dakota Utilities Co - Heskett Station	1.5tation $200~mi~W$	2025 38th St, Mandan ND 58554	701.222.7657
(Otter Tail Rower Company - Coyote Station - Ash Pond	tation - Ash Bond		218.739.8475
(Otter Tail Power Company ⇒ Coyote Station (Blue Pit)	itation (Blue Pit)		218.739.8475
Prairie Disposal Inc	211 mi SW	Tioga ND 58852	800.490.2106
Number of Records 19			